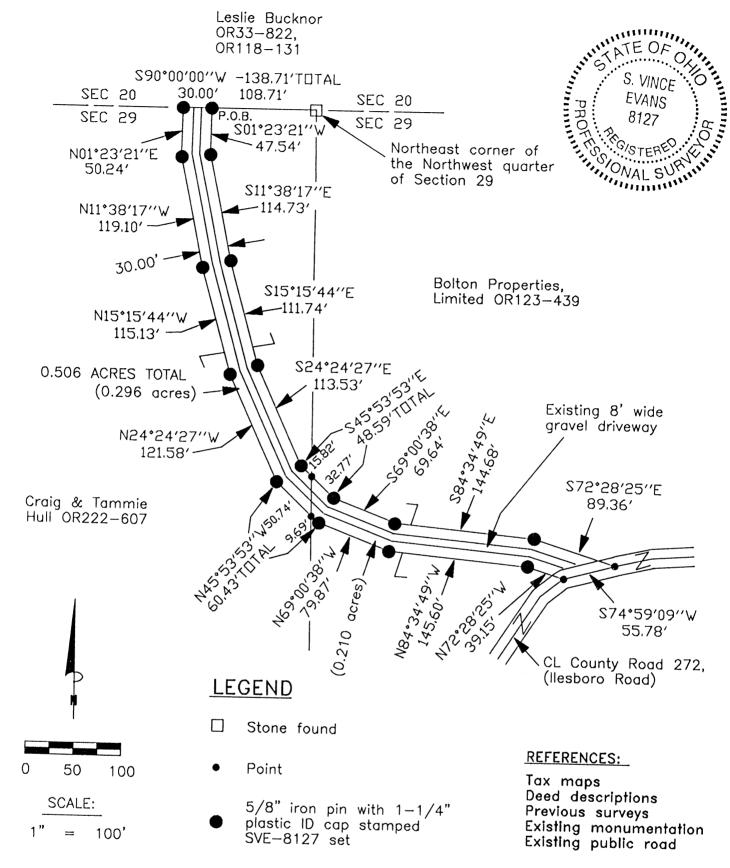
Washington Twp.

PLAT OF A 0.506 ACRE EASEMENT OF INGRESS AND EGRESS FOR LESLIE BUCKNOR

Situated in Washington Township, Hocking County, Ohio; being part of the Northwest quarter of the Northeast quarter and part of the Northwest quarter both of Section 29, Township 13,



## REFERENCE BEARING:

The North line of Section 29 as South 90 degrees 00 minutes 00 seconds West. Bearings are based upon an assumed meridian and are to denote angles only.

#### **CERTIFICATION:**

I hereby certify that an actual survey was made under my supervision of the premises shown hereon on the 7th day of October , 2003 and that the plat is a correct representation of the premises as described by said survey.

S. Unin Gus Registered Surveyor No. 8127

Survey by:

SVE Surveying — S. Vince Evans P.S. 8127 37381 Davis Chapel Road, Logan, Ohio 43138 Phone (740) 380—3884 FAX (740) 380—0134

Approved - Mathematically Hocking County Engineer's Office

BY WB DATE 10-20-03

# SURVEY DESCRIPTION OF A 0.506 ACRE EASEMENT OF INGRESS AND EGRESS FOR LESLIE BUCKNOR

Situated in Washington Township, Hocking County, Ohio; being part of the Northwest quarter of the Northeast quarter and part of the Northwest quarter both of Section 29, Township 13, Range 17; and being more particularly described as follows:

Being part of a 40 acre tract as described in deed book Volume OR123, Page 439 to Bolton Properties, Limited; being part of a 73.75 acre tract as described in deed book Volume OR222, Page 607 to Craig and Tammie Hull.

Commencing for reference at a Stone found at the Northeast corner of the Northwest of Section 29 of Washington Township;

Thence with the North line of Section 29, South 90 degrees 00 minutes 00 seconds West a distance of 108.71 feet to a 5/8" iron pin set and being the point of **Beginning** of the easement to be described;

Thence leaving the North line of Section 29, South 01 degrees 23 minutes 21 seconds West a distance of 47.54 feet to a 5/8" iron pin set;

Thence South 11 degrees 38 minutes 17 seconds East a distance of 114.73 feet to a 5/8" iron pin set;

Thence South 15 degrees 15 minutes 44 seconds East a distance of 111.74 feet to a 5/8" iron pin set;

Thence South 24 degrees 24 minute 27 seconds East a distance of 113.53 feet to a 5/8" iron pin set;

Thence South 45 degrees 53 minutes 53 seconds East a distance of 48.59 feet to a 5/8" iron pin set, passing a Point on the East line of the Northwest quarter of Section 29 at a distance of 15.82 feet;

Thence South 69 degrees 00 minutes 38 seconds East a distance of 69.64 feet to a 5/8" iron pin set;

Thence South 84 degrees 34 minutes 49 seconds East a distance of 144.68 feet to a 5/8" iron pin set;

Thence South 72 degrees 28 minutes 25 seconds East a distance of 89.36 feet to a Point in the centerline of County Road 272 (Ilesboro Road);

Thence with the centerline of said County Road 272 (Ilesboro Road), South 74 degrees 59 minutes 09 seconds West a distance of 55.78 feet to a Point;

Thence leaving the centerline of said County Road 272 (Ilesboro Road), North 72 degrees 28 minutes 25 seconds West a distance of 39.15 feet to a 5/8" iron pin set;

Thence North 84 degrees 34 minutes 49 seconds West a distance of 145.60 feet to a 5/8" iron pin set;

Thence North 69 degrees 00 minutes 38 seconds West a distance of 79.87 feet to a 5/8" iron pin set;

Thence North 45 degrees 53 minutes 53 seconds West a distance of 60.43 feet to a 5/8" iron pin set, passing a Point on the East line of the Northwest quarter of Section 29 at a distance of 9.69 feet;

Thence North 24 degrees 24 minutes 27 seconds West a distance of 121.58 feet to a 5/8" iron pin set;

Thence North 15 degrees 15 minutes 44 seconds West a distance of 115.13 feet to a 5/8" iron pin set;

Thence North 11 degrees 38 minutes 17 seconds West a distance of 119.10 feet to a 5/8" iron pin set;

Thence North 01 degrees 23 minutes 21 seconds East a distance of 50.24 feet to a 5/8" iron pin set on the North line of Section 29;

Thence with the North line of Section 29, North 90 degrees 00 minutes 00 seconds East a distance of 30.00 feet to the point of beginning and containing 0.506 acres (0.210 acres in the Northwest quarter of the Northeast quarter of Section 29, and 0.296 acres in the Northwest quarter of Section 29, more or less, subject to the public easement of said County Road 272 (Ilesboro Road) and any other public or private easements of record.

The above 0.506 acre easement was based upon information obtained from tax maps, deed descriptions, previous surveys, existing monumentation, and an existing public road. The reference bearing for this survey is the North line of Section 29 as South 90 degrees 00 minutes 00 seconds West. Bearings are based upon an assumed meridian and are to denote angles only.

All iron pins set by this survey are 5/8" by 30" and are capped by a 1-1/4" plastic identification cap stamped "SVE-8127".

The above described property was surveyed by S. Vince Evans, Ohio Registered Surveyor No. 8127, on October 7, 2003.

S. Vince Evans, P. S. 8127

Survey by: SVE Surveying

S. Vince Evans, P. S. 8127 37381 Davis Chapel Road Logan, Ohio 43138 Phone (740) 380-3884 FAX (740) 380-0134 PROTOS ONAL SURVINIONAL SURVIN

Approved - Mathematically Hocking County Engineer's Office

BY WIS DATE 10-20-05

# WASHINGTON 29 2.0997 Ac.

RITH, WASTENGTON TWS?, HOCKENG CO., OHEO

MOTE: CETED PETALLICE ARE BLUED ON A SURVEY OF THE 13.8509 AC. TAKET DESCRIBED IN VOL. 199, 96.149.

J. BOLTOJ DEN COD, OF THE SWIN OF VOL. 190, PG.802 SEC. 29, T-134, R-17W (IROU PIUS) BEARS NIS ATOTE 2.96 FT. FROM COR.) 231.05 三八らて 512°16'04"W 211.05 525.96 51.58 Y. VANHOOSE \$ 523'27'48"W 2.0997 Ac. VOL. 199, 86. 149 65.32 (St. OF YOL.)99, / PG. 149) 537°)7'50"W 69.60 )27.AZ 521'28'32"W 57.51 SCALE: ) "= 100' 90 0 = 5/8 " DOSE" 8/2 = 0 58°23'59"W 1 = 320M PEN (FD.) 79.65 702708 B3 U = ) "SQUAZE SPON SYAKE(FD) 4°08'53"E 101.92 157" MOA"W 87.78 以(89°37'AT 121.08 B. VALHOUSE VOL. 179, PG. 149

REFERENCIES:

COUNTY THE SLATS SURVEYS OF RECORD DEETS (AS MOTED) APPROVED LOGAN-HOCKING COUNTY HEALTH DEPT.

Date SEP 1 & 1988 MAM

PLAT PREPARED FROM SURVEY MADE SEPTEMBER

Approved - Mathematically & Hocking County Engines: 's efficiency By CK Date 9-16-88

ONITO RECUSTREED SURVEYDE NO. 6803

14,1980, BY:

MICHAEL P. BERRY 8-6803

\*SUBDIVISION REGULATIONS WAIVED PENDING HEALTH DEPT. APPROVAL

BY DATE 9-16.68

#### DESCRIPTION OF SURVEY FOR JERRY VANHOOSE

Being a part of a 13.8509 acre tract described in Vol. 199, Pg. 149, Hocking Co. Deed Records, situated in the SW% of Sec. 29, Washington Twp., T-13N, R-17W, Hocking Co., Ohio, and being more particularly described as follows:

Beginning, for reference, at the NW corner of said 13.8509 acre tract, said corner being referenced by the NW corner of said SW $^{1}$ , which bears N 0 $^{0}$  09' 15" E a distance of 660.00 ft.;

Thence, with the north line of said 13.8509 acre tract, East a distance of 525.96 ft. to a point, said point being referenced by an iron pin set which bears N 15° 41' 07" E a distance of 2.96 ft. and being the principal place of beginning for the tract herein described;

Thence, continuing with said north line, East, passing an iron pin found at 211.05 ft., going a total distance of 231.05 ft. to a point in the center of Twp. Rd. 266A;

Thence, with the center of said Twp. Rd. the following seven (7) courses:

- 1) S 12° 16' 04" W a distance of 51.58 ft. to a point;
- 2) S 23° 27' 48" W a distance of 65.32 ft. to a point;
- 3) S 37<sup>0</sup> 17' 54" W a distance of 69.64 ft. to a point;
- 4) S 40° 11' 34" W a distance of 127.42 ft. to a point'
- 5) S  $21^{\circ}$  28' 32" W a distance of 57.51 ft. to a point;
- 6) S 8° 23' 59" W a distance of 79.65 ft. to a point;
- 7) S  $4^{\circ}$  08' 53" E a distance of 101.92 ft. to a point;

Thence, leaving Twp. Rd. 266A and with a new line, N  $89^{\circ}$  37' 47" W, passing a 1" square iron stake found at 21.43 ft., going a total distance of 121.08 ft. to an iron pin set;

Thence, N 57° 14' 04" W a distance of 87.78 ft. to an iron pin set;

Thence, N  $20^{\circ}$  55' 11" E a distance of 259.10 ft. to an iron pin set;

Thence, N  $15^{\rm O}$  41' 07" E a distance of 214.71 ft. to the principal place of beginning, containing 2.0997 acres, more or less, and being subject to the right-of-way of Twp. Rd. 266A and all valid easements.

Cited bearings are based on a survey of the 13.8509 acre tract as described in Vol. 199, Pg. 149.

All iron pins described as being set are  $5/8"\ X\ 30"$  with an attached plastic identification cap.

The above description is the result of an actual survey made by Michael P. Berry, Ohio Registered Surveyor No. 6803, on September 14, 1988.

Approved - Mathematically & Hocking County Engineer's office By CC Date 9-16-68

\*SUBDIVISION REGULATIONS WAIVED PENDING HEALTH DEPT. APPROVAL

BY P DATE 9-16-88

APPROVED P. Berry

£6803

LOGAN-HOCKING COUNTY
HEALTH DEPT.

Date SEP 1 6 1988 M N/M

# THIS PAGE LEFT BLANK

INTENTIONALLY

BEING A PART OF THE SWIA OF SEC. 29, WASHINGTON TWD, T-13N, R-MW, HOCKING CO.,

MORE CLIFED BEARTINES ARE BASED ON THE LOUN LAND OF THE B. BROOM AC. TRACT DESCRIBED IN VOL. FA, 56. MA, AS EMMENTE MERCHO 123"W.

B. VANNOCE COLCUM ENGL. (1) VUL. 199, 96, 149 4 200 NODE EXELENTY JUIL'O'AI'W 0005, -310°57'36"W 79,73 A.AL C. E.S. BOSTON (ELD EMES) -202-556 589°31'34"E A22.89 SPON ONE (+A03.72) 77.60' 1.896A Ac. 518°19 3612 (St. OF VOL. 199 Sb. 149) 112.84 19.38 LER " 40' 23" W 491.21 6.2N. STEAKE 202-203 IFCE) SW COE. 13. BEER AC TRACT, VOL. 199, 86. 149 SEFERENCES: CONTY YAX PLATS JULIUS OF RECOXD DELEDS (AS NOTED) Approved - Mathematically Hocking County Engineer's office By Date 6-7-97 **SUBDIVISION REGULATIONS WAIVED** PENDING HEALTH DEPT. APPROVAL THE WAY BY Hac. Co. Planning Com. DATE 6-9-97 (SCALE: 1"=100")

PLATE PREPARED FROM SURVEY

0 = 5/8" X30" 2204 PIN(5) W/ID CAP

= ±DON PON (FD.)

PLAT PROPRISED FROM SURVEY MADE APPEAL 18, 1997, BY:

ONE PERSONAL CONSTRUCTION CONST



#### DESCRIPTION OF SURVEY FOR REGINA GUESS

Being a part of a 13.8509 Ac. tract described in Vol. 199, Pg. 149, Hocking Co. Deed Records, situated in the SW 1/4 of Sec. 29, Washington Twp., T-13N, R-17W, Hocking Co., Ohio, and being more particularly described as follows:

Beginning, for reference, at an iron pin found on the west line of Sec. 29, said

pin being the SW corner of the 13.8509 Ac. tract described in Vol. 199, Pg. 149;
Thence, with the south line of said tract, S 89 degrees 40' 23" E a distance of 177.33 ft. to a point, said point being the principal place of beginning for the tract herein described;

Thence, with a new line, N 2 degrees 22' 13" E, passing an iron pin set at 9.19 ft., going a total distance of 181.31 ft. to an iron pin set;

Thence S 89 degrees 31' 34" E, passing an iron pin set at 403.72 ft., going a total

distance of 422.89 ft. to a point in the center of Twp. Rd. No. 266A;

Thence with the center of said Twp. road the following two (2) courses:

1) S 19 degrees 04' 04" E a distance of 77.60 ft. to a point; 2) S 18 degrees 19' 36" E a distance of 112.84 ft. to a point;

Thence, leaving Twp. Rd. 266A and with the south line of said 13.8509 Ac. tract, N 89 degrees 40' 23" W, passing an iron pin found at 19.38 ft., going a total distance of 491.21 ft. to the principal place of beginning, containing 1.8964 acres, more or less,

and being subject to the right-of-way of Twp. Rd. No. 266A and all valid easements.

Cited bearings are based on the south line of the 13.8509 Ac. tract described in

Vol. 199, Pg. 149. as running N 89 degrees 40' 23" W.

All iron pins described as being set are 5/8" X 30" with an attached plastic identification cap.

The above description is the result of an actual survey made by Michael P. Berry, Ohio Registered Surveyor No. 6803, on April 18, 1997.

> Approved - Mathematically Hocking County Engineer's office Engl-FA Date 6-8-97

SUBDIVISION REGULATIONS WAIVED PENDING HEALTH DEPT. APPROVAL

BY Itac. Co. Plann DATE 6 9-97 comm.

#### DESCRIPTION OF 20.0 FT. WIDE EASEMENT

Being a non-exclusive 20.0 ft. wide easement for the purpose of ingress & egress across part of the 13.8509 Ac. tract described in Vol. 199, Pg. 149, situated in the SW 1/4 of Sec. 29, Washington Twp., T-13N, R-17W, Hocking Co., Ohio. The centerline of said easement is described as follows:

Beginning, for reference, at a point in the center of Twp. Rd. No. 266A, said

point being the SE corner of said 13.8509 Ac. tract;

Thence with the center of said Twp. road the following three (3) courses:

1) N 18 degrees 19' 36" W a distance of 112.84 ft. to a point;

2) N 19 degrees 04' 04" W a distance of 77.60 ft. to a point;
3) N 11 degrees 01' 41" W a distance of 79.73 ft. to a point, said point being the beginning of the easement centerline described herein;

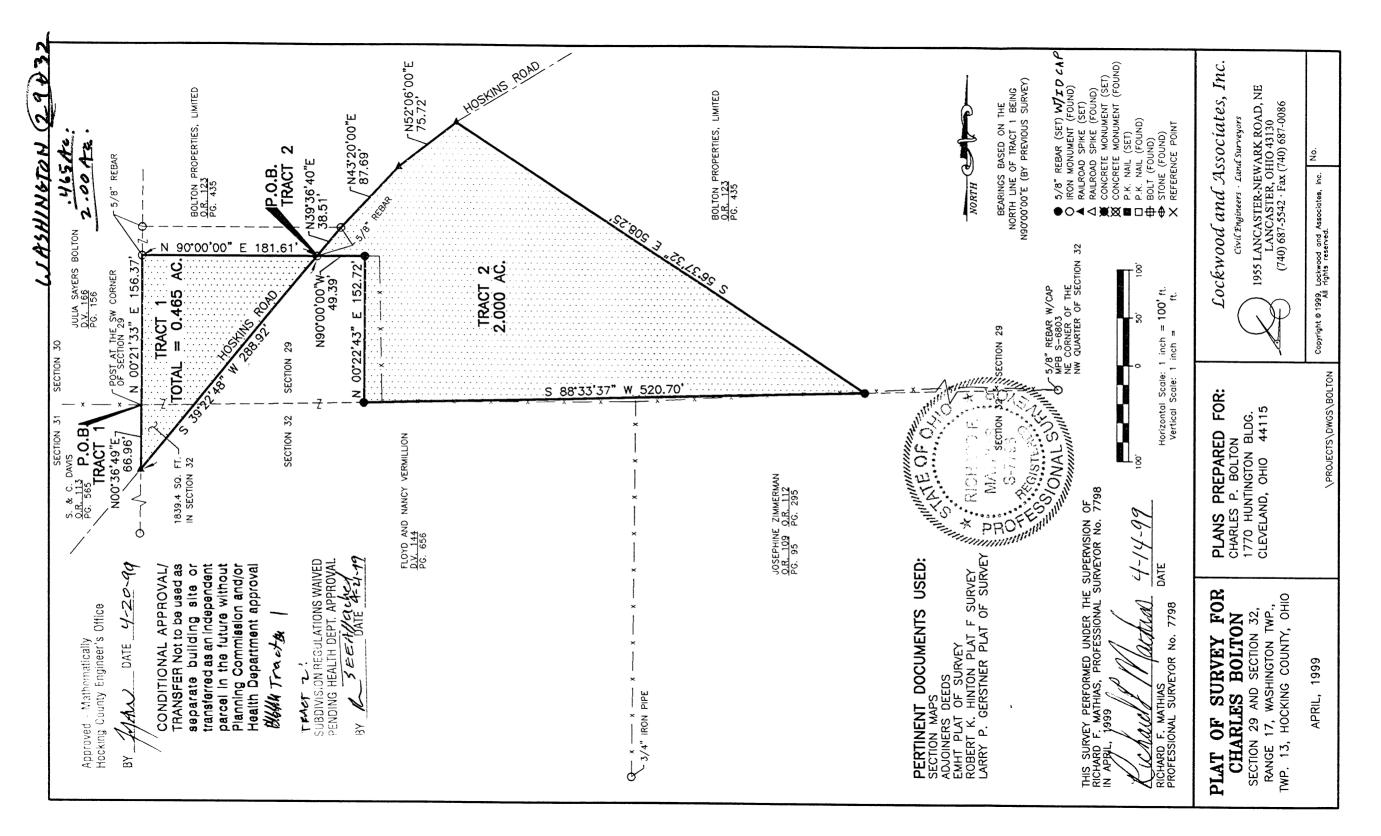
Thence, with the approximate centerline of an existing drive, S 10 degrees 57' 36" W a distance of 79.46 ft. to a point of termination.

The above description is result of an actual survey made by Michael P. Berry, Ohio Registered Surveyor No. 6803, on April 18, 1997.

> Approved - Mathematically Hocking County Engineer's office By LAN Date 6997

SUBDIVISION REGULATIONS WAIVED PENDING HEALTH DEPT. APPROVAL

BY Hac Co. Planning DATE 3-31-97



#### **BOLTON**

#### **Legal Description**

Tract 1

#### **0.465 Acres**

Situated in the State of Ohio, County of Hocking, Washington Township (13), Range 17, part of Sections 29 and 32, being further bounded and described as follows:

Beginning at a post (found), said post being the Southwest Corner of said Section 29, and the Northeast corner of the S. & C. Davis tract as recorded in the Official Records Volume 113, Page 565, and the Southeast corner of the J. Sayers Bolton tract as recorded in Deed Volume 166, Page 156, at the Hocking County Recorder's Office;

Thence, with the West line of the said Section 29, and the East line of the said J. Sayers Bolton tract, North 00 degrees 21 minutes 33 seconds East 156.37 feet to a 5/8 inch rebar (found);

Thence, with the South line of the J. Bolton tract as recorded in Deed Volume 166, Page 156, at the Hocking County Recorder's Office, North 90 degrees 00 minutes 00 seconds East 181.61 feet to a 5/8 inch rebar (found) in Hoskins Road;

Thence, with said Hoskins Road and passing into Section 32, South 39 degrees 22 minutes 48 seconds West 288.92 feet to a railroad spike (set);

Thence, with the West line of the said Section 32, and the East line of the said S. & C. Davis tract, North 00 degrees 36 minutes 49 seconds East 66.96 feet to the point of beginning, containing 0.465 acres more or less of which 1,839.4 square feet are in Section 32 and subject to all legal rights-of-way.

Bearings based on the North line being North 90 degrees 00 minutes 00 seconds East by previous survey. Said previous survey being a 0.134 acre tract surveyed by Evans, Mechwart, Hambleton, and Tilton, Inc.

The prior deed being recorded in Deed Volume 144, Page 656, of the Hocking County Recorder's Office.

This description was prepared as the result of a survey performed under the supervision of Richard F. Mathias, Professional Surveyor No. 7798, in April, 1999.

A "Plat of Survey" was made in conjunction with and is considered an integral part of this description.

CONDITIONAL APPROVAL/

Approved - Mathematically Hocking County Engineer's Office

BY Jy Aw DATE 4-20-99

TRANSFER Not to be used as separate building site or transferred as an independent parcel in the future without Planning Commission and/or Health Department approval

#### **BOLTON**

#### **Legal Description**

#### Tract2

#### 2.000 Acres

Situated in the State of Ohio, County of Hocking, Washington Township (13), Range 17, part of Section 29, being further bounded and described as follows:

Beginning at a 5/8 inch rebar (found) in Hoskins Road, said rebar being North 00 degrees 21 minutes 33 seconds East 156.37 feet and North 90 degrees 00 minutes 00 seconds East 181.61 feet from a post (found) at the Southwest corner of said Section 29, and the Southeast corner of the J. Sayers Bolton tract as recorded in Deed Volume 166, Page 156, at the Hocking County Recorder's Office;

Thence, with said Hoskins Road the following three courses, North 39 degrees 36 minutes 40 seconds East 38.51 feet to a 5/8 inch rebar (found);

Thence, North 43 degrees 20 minutes 00 seconds East 87.69 feet to a railroad spike (set);

Thence, North 52 degrees 06 minutes 00 seconds East 75.72 feet to a railroad spike (set);

Thence, leaving said Hoskins Road, South 56 degrees 37 minutes 32 seconds East 508.25 feet to a 5/8 inch rebar (set) with I.D. cap, on the North line of the J. Zimmerman tract as recorded in the Official Records Volume 109, Page 95, and the Official Records Volume 112, Page 295, at the Hocking County Recorder's Office;

Thence, with the North lines of the said J. Zimmerman tract, and the F. & N. Vermillion tract as recorded in Deed Volume 144, Page 656, at the Hocking County Recorder's Office, South 88 degrees 33 minutes 37 seconds West 520.70 feet to a 5/8 inch rebar (set) with I.D. cap;

Thence, continuing with said F. & N. Vermillion tract, North 00 degrees 22 minutes 43 seconds East 152.72 feet to a 5/8 inch rebar (set) with I.D. cap;

Thence, continuing with said F. & N. Vermillion tract, North 90 degrees 00 minutes 00 seconds West 49.39 feet to the point of beginning, containing 2.000 acres more or less and subject to all legal rights-of-way.

Bearings based on the South line of a 0.134 acre tract surveyed by Evans, Mechwart, Hambleton, and Tilton, Inc. being North 90 degrees 00 minutes 00 seconds East by previous survey.

The prior deed being recorded in Official Records Volume 123, Page 435, of the Hocking County Recorder's Office and being part of Exhibit A, page 3, the "S.O.E. Parcel".

Reference is made to an exception in Said "S.O.E. Parcel" being a strip of land 16 feet wide commencing on the section line between Sections 29 and 32, at a gate on said section line about 50 rods from the Northwest and Southwest corner of said sections, and running in a Northwesterly direction to a gate on the county road, said tract is for use of a private road and is to be used and traveled in the same place as the road is now traveled.

This description was prepared as the result of a survey performed under the supervision of Richard F. Mathias, Professional Surveyor No. 7798, in April, 1999.

A "Plat of Survey" was made in conjunction with and is considered an integral part of this description.

Approved - Mathematically Hocking County Engineer's Office

AW DATE 4-20-99

SUBDIVISION REGULATIONS WAIVED

PENDING HEALTH DEPT. APPROVAL

SEE Alla Licel

BY M DATE 4-21-99

CONDITIONAL APPROVALI TRANSFER Not to be used as separate building site or transfered as an independent partel in the future without Planning Commission and/or Health Department approval

04/22/1993 12:58

7403854531

#### BOLTON

### Legal Description

#### Tract 2

#### 2000 Acres

Situated in the State of Ohlo, County of Hocking, Washington Township (13), Range 17, part of Section 29, being further bounded and described as follows:

Beginning at a 5/8 inch rebar (found) in Hoskins Road, said rebar being North 00 degrees 21 minutes 33 seconds East 156.37 feet and North 90 degrees 00 minutes 00 seconds East 181.61 feet from a post (found) at the Southwest corner of said Section 29, and the Southeast comer of the J. Sayers Bolton tract as recorded in Deed Volume 166, Page 156, at the Hocking County Recorder's Office;

Thence, with said Hoskins Road the following three courses, North 39 degrees 36 minutes 40 seconds East 38.51 feet to a 5/8 inch rebar (found);

Thence, North 43 degrees 20 minutes 00 seconds East 87.69 feet to a railroad spike (set);

Thence, North 52 degrees 06 minutes 00 seconds East 75.72 feet to a railroad spike (set);

Thence, leaving said Hoskins Road, South 56 degrees 37 minutes 32 seconds East 508.25 feet to a 5/8 inch rebar (set) with I.D. cap, on the North line of the J. Zimmerman tract as recorded in the Official Records Volume 109, Page 95, and the Official Records Volume 112, Page 295, at the Hocking County Recorder's Office;

Thence, with the North lines of the said J. Zimmerman tract, and the F. & N. Vermillion tract as recorded in Deed Volume 144, Page 656, at the Hocking County Recorder's Office, South 88 degrees 33 minutes 37 seconds West 520.70 feet to a 5/8 inch rebar (set) with I.D. cap:

Thence, continuing with said F. & N. Vermillion tract, North 00 degrees 22 minutes 43 seconds East 152.72 feet to a 5/8 Inch rebar (set) with I.D. cap;

Thence, continuing with said F. & N. Vermillion tract, North 90 degrees 00 minutes 00 seconds West 49.39 feet to the point of beginning, containing 2.000 acres more or less and subject to all legal rights-of-way.

PAGE 03

04/22/1999 12:58

7403854531

o 454 mars treat aurinized by Evans Machwart.

Bearings based on the South line of a 0.134 acre tract surveyed by Evans, Mechwart, Hambleton, and Tilton, Inc. being North 90 degrees 00 minutes 00 seconds East by previous survey.

The prior deed being recorded in Official Records Volume 123, Page 435, of the Hocking County Recorder's Office and being part of Exhibit A, page 3, the "S.O.E. Parcel".

Reference is made to an exception in Said "S.O.E. Percel" being a strip of land 16 feet wide commencing on the section line between Sections 29 and 32, at a gate on said section line about 50 rods from the Northwest and Southwest corner of said sections, and running in a Northwesterly direction to a gate on the county road, said tract is for use of a private road and is to be used and traveled in the same place as the road is now traveled.

This description was prepared as the result of a survey performed under the supervision of Richard F. Mathias, Professional Surveyor No. 7798, in April, 1999.

A "Plat of Survey" was made in conjunction with and is considered an integral part of this description.

Approved - Mathematically Hocking County Engineer's Office

BY 11 fw DATE 4-20-49

CONDITIONAL APPROVAL-TRANSFER Not to be used as separate philding site or transfer to be an independent parcel in the future without Planning Commission and/or Health Department approval

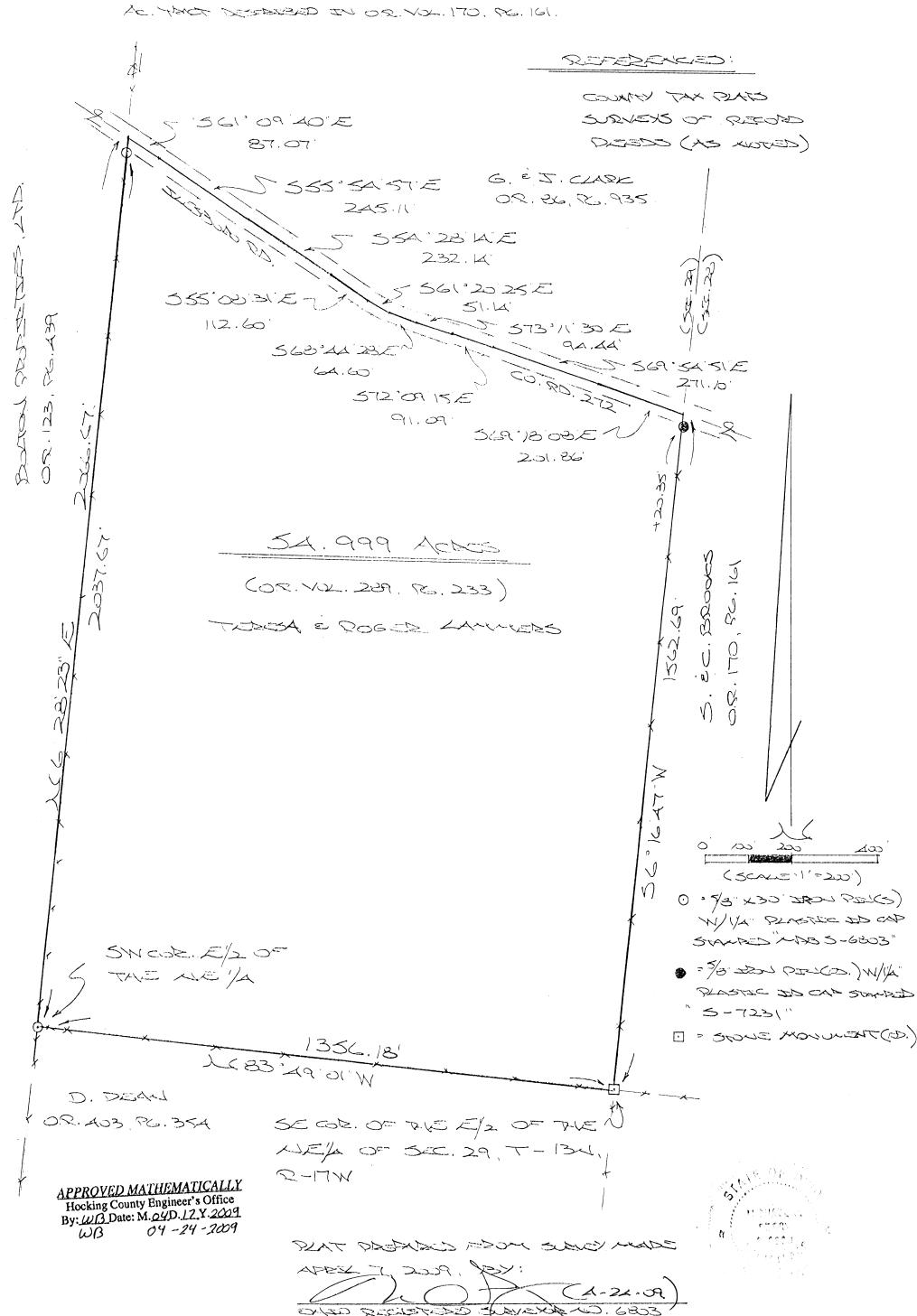
SUBDIVISION REGULATIONS WAIVED PENDING HEALTH DEPT. APPROVAL

BY L DATE 4-22 PM

APPROVED
LOGAN-HOCKING COUNTY
HEALTH DEPT.

Date 4-23-99 mem

BEING A PART OF THE E/2 OF THE LIE'S OF SEC. 29
WASHINGTON TWP., T-13N, R-17W, HOKK ING CO., OHTO
MOTE: CIND PRATICOS AM DISED ON THE BENZING STORM OF THE 17.76
AC. THAT DESERVED IN OR NOW. 170, RE. 161.



(DEVISED: A-23-09)

#### DESCRIPTION OF SURVEY FOR MR. & MRS. ROGER LAMMERS

Being the tract of land transferred to Teresa & Roger Lammers in Vol. 289, Pg. 233, Hocking Co. Official Records, situated in the E ½ of the NE ¼ of Sec. 29, Washington Twp., T-13N, R-17W, Hocking Co., Ohio, and being more particularly described as follows:

Beginning at a stone monument found on the SE corner of said E ½ of the NE ¼; Thence with the south and west lines of said E  $\frac{1}{2}$  the following two (2) courses:

- 1) N 83 degrees 49' 01" W a distance of 1356.18 ft. to an iron pin set on the SW corner of said E ½;
- 2) N 6 degrees 28' 23" E, passing an iron pin set at 2037.67 ft., going a total distance of 2066.67 ft. to a point in the center of Co. Rd. 272 (Ilesboro Rd.);

Thence with the centerline of said county road the following ten (10) courses:

- 1) S 61 degrees 09' 40" E a distance of 87.07 ft. to a point;
- 2) S 55 degrees 54' 57" E a distance of 245.11 ft. to a point;
- 3) S 54 degrees 28' 14" E a distance of 232.14 ft. to a point;
  4) S 55 degrees 08' 31" E a distance of 112.60 ft. to a point;
- 5) S 61 degrees 20' 25" E a distance of 51.14 ft. to a point;
- 6) S 68 degrees 44' 28" E a distance of 64.60 ft. to a point;
- 7) S 73 degrees 11' 30" E a distance of 94.44 ft. to a point;
- 8) S 72 degrees 09' 15" E a distance of 91.09 ft. to a point; 9) S 69 degrees 54' 51" E a distance of 271.10 ft. to a point;
- 10) S 69 degrees 18' 08" E a distance of 201.86 ft. to a point on the east line of Sec. 29;

Thence, leaving Co. Rd. 272 and with said section line, S 6 degrees 16' 47" W, passing an iron pin found at 20.35 ft., going a total distance of 1562.69 ft. to the place of beginning, containing 54.999 acres, more or less, and being subject to the right-of-way of Co. Rd. 272 and all valid easements.

Cited bearings are based on the bearing system of the 17.76 Ac. tract described in O.R. Vol. 170, Pg. 161.

All iron pins described as being set are 5/8" X 30" with a 1 1/4" plastic I.D. cap stamped "M.P.B. S-6803".

All iron pins described as being found are 5/8" with a 1 1/4" plastic I.D. cap stamped "S-7231".

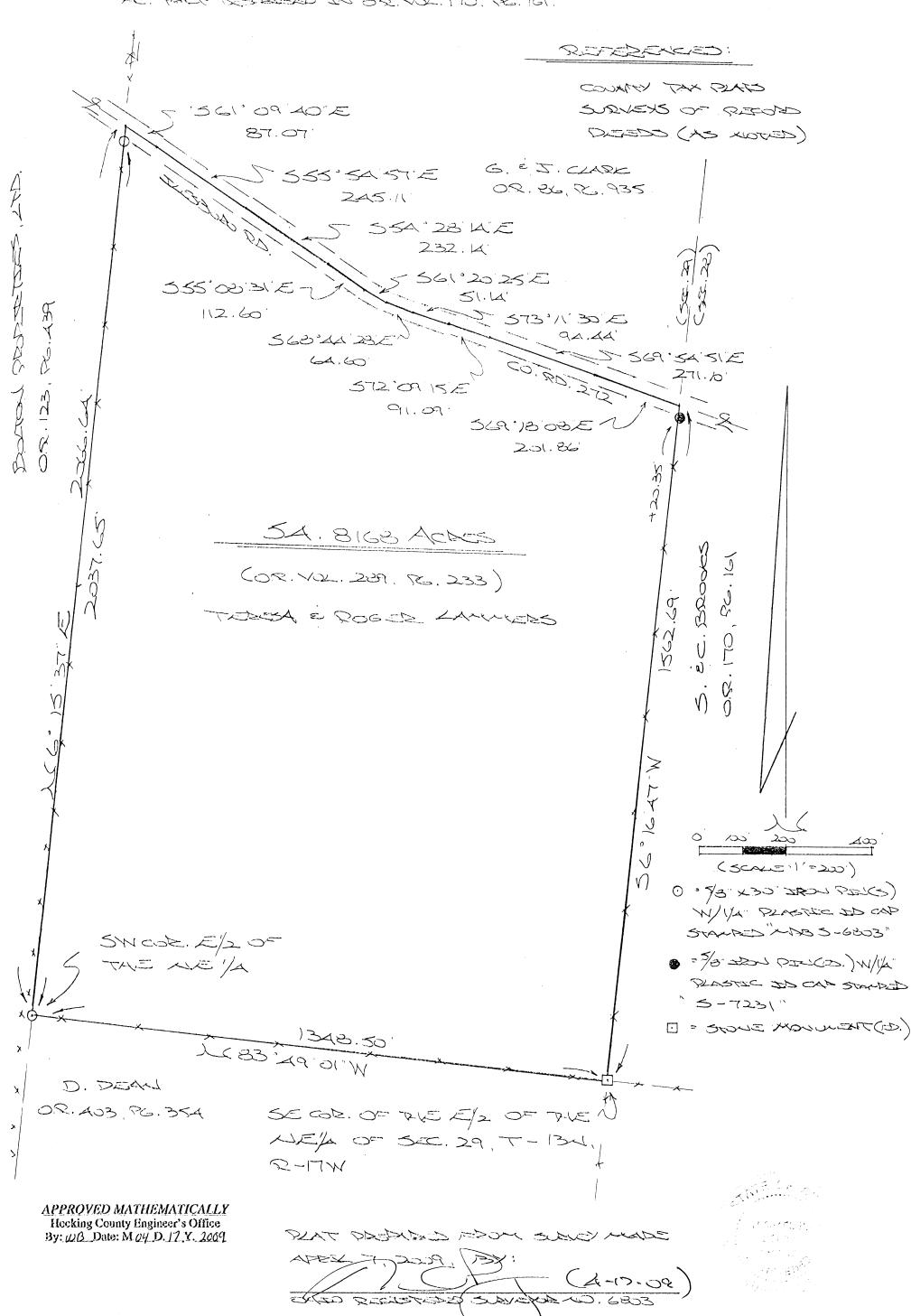
The above description is the result of an actual survey made by Michael P. Berry, Ohio Registered Surveyor No. 6803, on April 7, 2009.

APPROVED MATHEMATICALLY Hocking County Engineer's Office By: WB Date: MQ4D. 244 2009.

Michael P. Berry

#6803

BEING A PART OF THE E/2 OF THE LIE'S OF SEC. 29
WASATAGOOD TWP., T-13X, R-17W, HOCK ING CO., ONTO
MOTE CIND PERSON ARE BUSED ON THE BENEFING SHORM OF THE 17.76
AC. THAT DESCRIPTION OF OR. VOL. 170, PE. 161.



#### DESCRIPTION OF SURVEY FOR MR. & MRS. ROGER LAMMERS

Being the tract of land transferred to Teresa & Roger Lammers in Vol. 289, Pg. 233, Hocking Co. Official Records, situated in the E ½ of the NE ¼ of Sec. 29, Washington Twp., T-13N, R-17W, Hocking Co., Ohio, and being more particularly described as follows:

Beginning at a stone monument found on the SE corner of said E ½ of the NE ¼; Thence with the south and west lines of said E ½ the following two (2) courses:

- 1) N 83 degrees 49' 01" W a distance of 1348.50 ft. to an iron pin set on the SW corner of said E ½;
- 2) N 6 degrees 15' 37" E, passing an iron pin set at 2037.65 ft., going a total distance of 2066.64 ft. to a point in the center of Co. Rd. 272 (Ilesboro Rd.);

Thence with the centerline of said county road the following ten (10) courses:

- 1) S 61 degrees 09' 40" E a distance of 87.07 ft. to a point;
- 2) S 55 degrees 54' 57" E a distance of 245.11 ft. to a point;
- 3) S 54 degrees 28' 14" E a distance of 232.14 ft. to a point;
- 4) S 55 degrees 08' 31" E a distance of 112.60 ft. to a point;
- 5) S 61 degrees 20' 25" E a distance of 51.14 ft. to a point;
- 6) S 68 degrees 44' 28" E a distance of 64.60 ft. to a point;
- 7) S 73 degrees 11' 30" E a distance of 94.44 ft. to a point;
- 8) S 72 degrees 09' 15" E a distance of 91.09 ft. to a point;
- 9) S 69 degrees 54' 51" E a distance of 271.10 ft. to a point;
- 10) S 69 degrees 18' 08" E a distance of 201.86 ft. to a point on the east line of Sec. 29;

Thence, leaving Co. Rd. 272 and with said section line, S 6 degrees 16' 47" W, passing an iron pin found at 20.35 ft., going a total distance of 1562.69 ft. to the place of beginning, containing 54.8168 acres, more or less, and being subject to the right-of-way of Co. Rd. 272 and all valid easements.

Cited bearings are based on the bearing system of the 17.76 Ac. tract described in O.R. Vol. 170, Pg. 161.

All iron pins described as being set are 5/8" X 30" with a 1  $\frac{1}{4}$ " plastic I.D. cap stamped "M.P.B. S-6803".

All iron pins described as being found are 5/8" with a 1 1/4" plastic I.D. cap stamped "S-7231".

The above description is the result of an actual survey made by Michael P. Berry, Ohio Registered Surveyor No. 6803, on April 7, 2009.

APPROVED MATHEMATICALLY
Hocking County Engineer's Office
By: WB Date: M.OY.D. 17.Y.2009

Michael P. Berry

#6803

OUTO PROFESSTOWNE SURVEYOR No. 10650

W 21, 60.0 IRON PEPE FOUND AT THE N.W. CORNER OF THE S.W. QUARTER OF SECTION 29, T-13-N, R. 17-W, WASHINGTON TWP. 60 JULIA BOLTON 757.01 EAST 737.01 BEING A PART OF THE SOUTHWEST QUARTER OF SECTION 29, T-13-N, R-17-W, WASHENGTON TOWNSHIP, HOCKING COUNTY, OHIO 62 73. 5004 BOLTON No. SAYERS 13.8509 ACRES ROAD W 5 6 0 TOWNSHIP 00 1" = 100' 0 = 5/8 IRON PIN W I. D. CAP SET - IRON PIN OR PIPE FOUND 0 = P.K. NATL SET . = POINT 3/4 IRON PIW FOUND S 17° 47 20 F 19.38 642.98 89° 40' 23" W 662.36 PLAT PREPARED FROM A SURVEY MADE ON APREL 15, 1984, BY: GEORGE! NOVELLA DRAKE 163-295 REFERENCES: PREUTONS SURVEYS
DEEDS AS NOTED
LANA CONTRACT 116-462 NOTE: BEARTHES ASSUMED HORTH William R Show

red - Mathematically

# William R. Shaw & Associates, Inc.

CONSULTING ENGINEERS & SURVEYORS WILLIAM R. SHAW, P.E., P.S.

63 WEST MAIN STREET LOGAN OHIO 43138 (614) 385-4349

Description of Survey for Clark Davis

Being a part of the tract of land last transferred to Southern Ohio Enterprise Inc. as recorded in Deed Book 130 at page 240, Hocking County Recorder's Office, said tract being a part of the southwest quarter of Section 29, T13N, R17W, Washington Township, Hocking County, State of Ohio, and being more particularly described as follows:

Beginning at a 5/8" iron pin with I.D. cap set on the west line of Section 29, T13N, R17W, at the southwest corner of a 10 acre tract recorded in Deed Book 190 at page 802, from which an iron pipe found at the northwest corner of the southwest quarter of said section bears North 0° 09' 15" East a distance of 660.00 feet;

Thence with the south line of said 10 acre tract, East, passing a 5/8" iron pin with I.D. cap set at 737.01 feet, going a total distance of 757.01 feet to a point in the centerline of Township Road No. 266A:

Thence with the centerline of said road, the following thirteen courses:

- 1) South 12° 15' 31" West a distance of 51.81 feet to a PKinail set, 2) South 23° 27' 48" West a distance of 65.32 feet to a paintil asset
- 3) South 37° 17' 54" West a distance of 69.64 feet to a PK nail set,
- 4) South 40° 11' 34" West a2distance of 127.42 feet to a point,
- 5) South 21° 28° 32" West a distance of 57.51 feet to a PK nail set,
- 6) South 8° 23' 59" West a distance of 79.65 feet to a point, 79 South 4° 08' 53" East a distance of 160.86 feet to a PK nail set,
- 8) South 2° 33' 44" East a distance of 100.62 feet to a PK nail set,
- 9) South 0° 59' 31" East a distance of 64.27 feet to a point,
- 10)South 10° 53' 25" East a distance of 77.82 feet to a PK nail set,

- 11)South 20° 16' 52" East a distance of 67.32 feet to a point,
  12)South 21° 14' 14" East a distance of 63.80 feet to a PK nail set, and
  13)South 17° 47' 20" East a distance of 60.44 feet to a point at the northeast corner of a 2.83 acre tract recorded in Deed Book 163 at page 295;

Thence leaving the centerline of said road and with the north line of said 2.83 acre tract and existing fenceline, North 89° 40° 23" West, passing a 5/8" iron pin with I.D. cap set at 19.38 feet, going a total distance of 662.36 feet to a 3/4" iron pin found on the section line;

Thence with the section line, North 0° 09' 15" East a distance of 973.62 feet to the place of beginning, containing 13.8509 acres, more or less, subject to the right of way of Township Road No. 266A and all easements of record.

The bearings used assumed the north line of the southwest quarter to be East.

The above description was prepared from a survey made on April 15th, 1986, by William R. Shaw, Ohio Professional Surveyor No., 6650.

Approved - Mathematically ocking County Auditor's Office

William P Shan

PLAT OF SURVEY

SITUATED IN THE STATE OF OHIO, COUNTY OF HOCKING, TOWNSHIP OF WASHINGTON AND BEING A PART OF A 100.60 ACRE PARCEL OF LAND LOCATED IN THE NORTHWEST QUARTER OF SECTION 29, TOWNSHIP 13, RANGE 17, CONGRESS LANDS, AS CONVEYED TO WENDELL AND SARAH HULL IN DEED VOL. 186, PAGE 945 (NINTH TRACT), ALL RECORDS OF THE RECORDER'S OFFICE, HOCKING COUNTY, OHIO.

5 69°38'11"E 65.26' 5 56° 08' 57" E 52.43' 00 5 43° 20'47" E 105.43' 5 54° 47'16" E 80.71' WELLDELL & SARAH HLILL DEED VOL. 186, PG. 945 50 100 5CALE: 1"=100" 5 65° 13' 46" E 137.71 5 68° 32' 35 E 135.76 (C. R. 576° 39'42 E 102.95 WILLIAM PHILLIPS DEED VOL. 194, PG. 693 V N O. 3 4° 32'22" W 0 Y. 82.67 30°41'12"E 26. 855 ACRES 78.22' 0 8 W 3 2° 49'17" W 0 ULLA SA) 101.69 V V W 3 3 11° 44' 13" W 3 20° 44' 47" W 3 12° 19' 48" W 57°08'37" E 102.03' 3 11° 35' 22" E 108.38 POINT OF BEGINNING 3.W. COR., N.W. 1/4, 3EC. 29 3 6° 48' 55" E 5 1º 29'31"E 20.00' 78.93 8/2.78 WEST

DEED VOL. 190, PG. 802

LEGEND

- . I.P. SET
- \* "P. W. " NAIL SET
- A RAILROAD SPIKE SET

The bearing system for this plat is based on assumed east of the south line of the northwest quarter of Section 29.

All I.P.'s set are 1/2 inch (inside diameter) iron pipe with plastic identification caps.

Approved - Mathematically
Hocking County Engineer's office
By FN Date 3-13-86

I hereby certify that this plat was prepared from an actual field survey of the premises in March of 1986 and from existing public records and that said plat correctly shows the limits of the parcel to be conveyed.

This certification was made by me on this /2 day of MARCH , 1986.

Jung L. Carrell

Jerry L. Cassell, Registered Surveyor No. 6378

VISTA SURVEYING SERVICES, INC. 20525 Buena Vista Rd. Rockbridge, Ohio 43149

# DESCRIPTION OF A 26.855 ACRE PARCEL OF LAND

Situated in the State of Ohio, County of Hocking, Township of Washington, and being a part of a 100.60 acre parcel of land in the northwest quarter of Section 29, Township 13, Range 17, Congress Lands as conveyed to Wendell and Sarah Hull in Deed Volume 186, Page 945 (Ninth Tract), all records of the Recorder's Office, Hocking County, Ohio and being more particularly described as follows:

BEGINNING at an iron pin set at the southwest corner of the northwest quarter of Section 29, said iron pin also being the Grantor's southwesterly property corner, the northwesterly property corner of a 10.0 acre parcel of land as conveyed to Julia Bolton in Deed Volume 190, Page 802, and the southwesterly property corner of the parcel herein described;

Thence N 0° 01' 53" E along the westerly line of Section 29 and the Grantor's westerly property line a distance of 1661.69 feet to a "P.K." nail set in the center of Ilesboro Road (County Road 272) (passing an iron pin set at 1621.69 feet), said "P.K." nail being the nortwesterly property corner of the parcel herein described;

Thence leaving the Grantor's westerly property line and through the Grantor's lands with the center of Ilesboro Road the following eight (8) courses:

- 1) S 69° 38' 11" E a distance of 65.26 feet to a "P.K." nail set;
- 2) S 56° 08' 57" E a distance of 52.43 feet to a "P.K." nail set;
- 3) S 43° 20' 47" E a distance of 105.43 feet to a "P.K." nail set;
- 4) S 54° 47' 16" E a distance of 80.71 feet to a "P.K." nail set;
- 5) S 60° 45' 41" E a distance of 354.84 feet to a "P.K." nail set;
- 6) S 65° 13' 46" E a distance of 137.71 feet to a "P.K." nail set;
- 7) S 68° 32' 35" E a distance of 135.76 feet to a "P.K." nail set;

8) S 76° 39' 42" E a distance of 102,95 feet to a "P.K." nail set, said "P.K." nail being at the intersection of Ilesboro Road with Hoskins Road (Township Road 266A), the northwesterly property corner of a 3.20 acre parcel of land as conveyed to William Phillips in Deed Volume 194, Page 693, a corner of the Grantor and the northeasterly property corner of the parcel herein described;

Thence with the center of Hoskins Road, the Grantor's easterly property line, the westerly property line of the aforementioned Phillips parcel, and the westerly property line of a 216.20 acre parcel of land as conveyed to Charles and Julia Bolton in Deed Volume 195, Page 698 the following eleven (11) courses:

- 1) S 9° 06' 07" W a distance of 300.00 feet to a railroad spike set;
- 2) S 4° 32' 22" W a distance of 82.67 feet to a point;
- 3) S 0° 41' 12" E a distance of 78.22 feet to a point;
- 4) S 2° 49' 17" W a distance of 101.69 feet to a point;
- 5) S 11° 44' 13" W a distance of 137.75 feet to a point;
- 6) S 20° 44' 47" W a distance of 100.54 feet to a point;
- 7) S 12° 19' 48" W a distance of 61.01 feet to a point;
- 8) S 7° 08' 37" E a distance of 102.03 feet to a point;
- 9) S 11° 35' 22" E a distance of 108.38 feet to a point;
- 10) S 6° 48' 55" E a distance of 49.29 feet to a point;
- 11) S 1° 29' 31" E a distance of 78.93 feet to a railroad spike set, said spike being the southwesterly property corner of the afforementioned Charles and Julia Bolton parcel, the northeasterly property corner of the afforementioned Julia Bolton parcel, the Grantor's southeasterly property corner, and the southeasterly property corner of the parcel herein described;

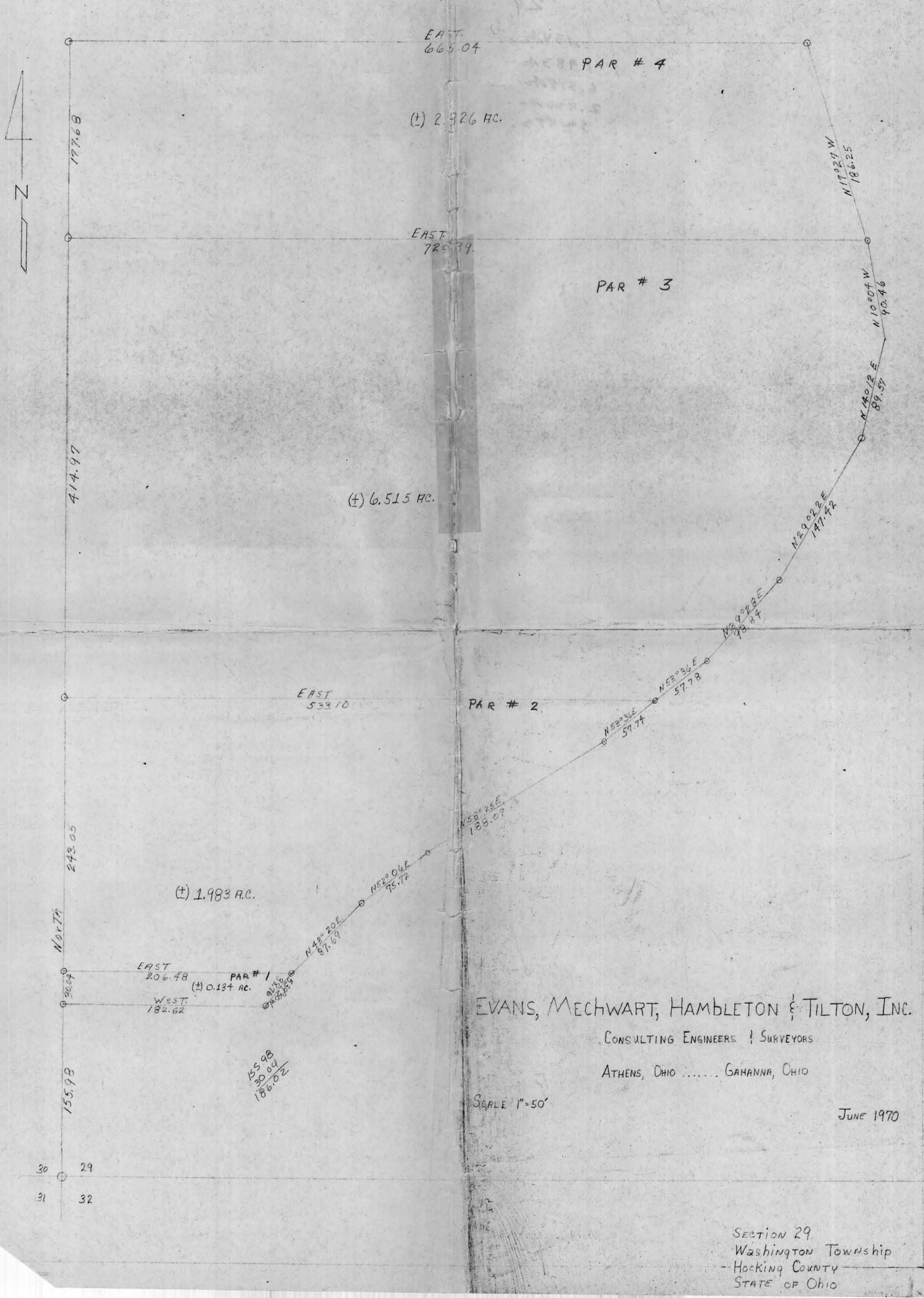
Thence WEST with the Grantor's southerly property line and the northerly property line of the aforementioned Julia Bolton parcel a distance of 812.78 feet (passing an iron pin set at 20.00 feet) to the point of beginning, containing 26.855 acres, more or less, and subject to all legal easements and rights of way of record.

The bearing system for this description is based on assumed east of the south line of the northwest quarter of Section 29.

All iron pins set are 1/2 inch diameter iron pipe with plastic identification caps.

This description was prepared on March 12, 1986 by Jerry L. Cassell, Registered Surveyor No. 6378 and is based on an actual field survey of the premises and existing public records.

Approved - Mathematically
Hocking County Engineer's office
By A-FN \_\_Date 3-13-66



County, SKUNGA, his wife, of Columbus, Franklin valuable consideration paid, grant , with general warranty covenants, to George A. Drake - and Novella G. Drake , whose tax mailing address is 50x 162, the following real property: Situated in the County of Harkers Island, N.Carolina in the State of Hocking Ohia and in the Township of Washington and bounded and described as follows: 2 - Situated in Section 29, washington Township, Hocking County; Beginning at the southwest corner of Section 29, thence north along the west line of said Section 844.01 feet to an iron pin, the place of beginning of this survey; thence north along the west line of Section 29, 177.68 feet to an iron pin; thence east 050.04 feet to a railroad spike on the centerline of Township Road 200A; thence along said centerline south 17° 27' east 186.25 feet to a railroad spike; thence leaving the centerline of said road west 720.89 feet to an iron vin, the place of beginning, containing 2.826 acres more or less. Surveyed by: Ivans, Mechwart, Hambleton, & Tilton, Inc. George A. Mara, Registered Surveyor #5508. Prior Instrument of Reference: Volume 13 , Page s wife husband of the grantor, releases all rights of Barbara A. Skunza dower therein. hand this / -Witness . 1977 Their Signed and acknowledged in the presence of:

THE STATE OF OHIO,

Be It Remembered. That on this before me, the subscriber, a Notary Public

COUNTY, 85.

day of July

, 19 77,

in and for said County, personally came the

above named the Grantors in the foregoing Deed, and acknowledged the signing of the same to be voluntary act and deed, for the uses and purposes therein mentioned.

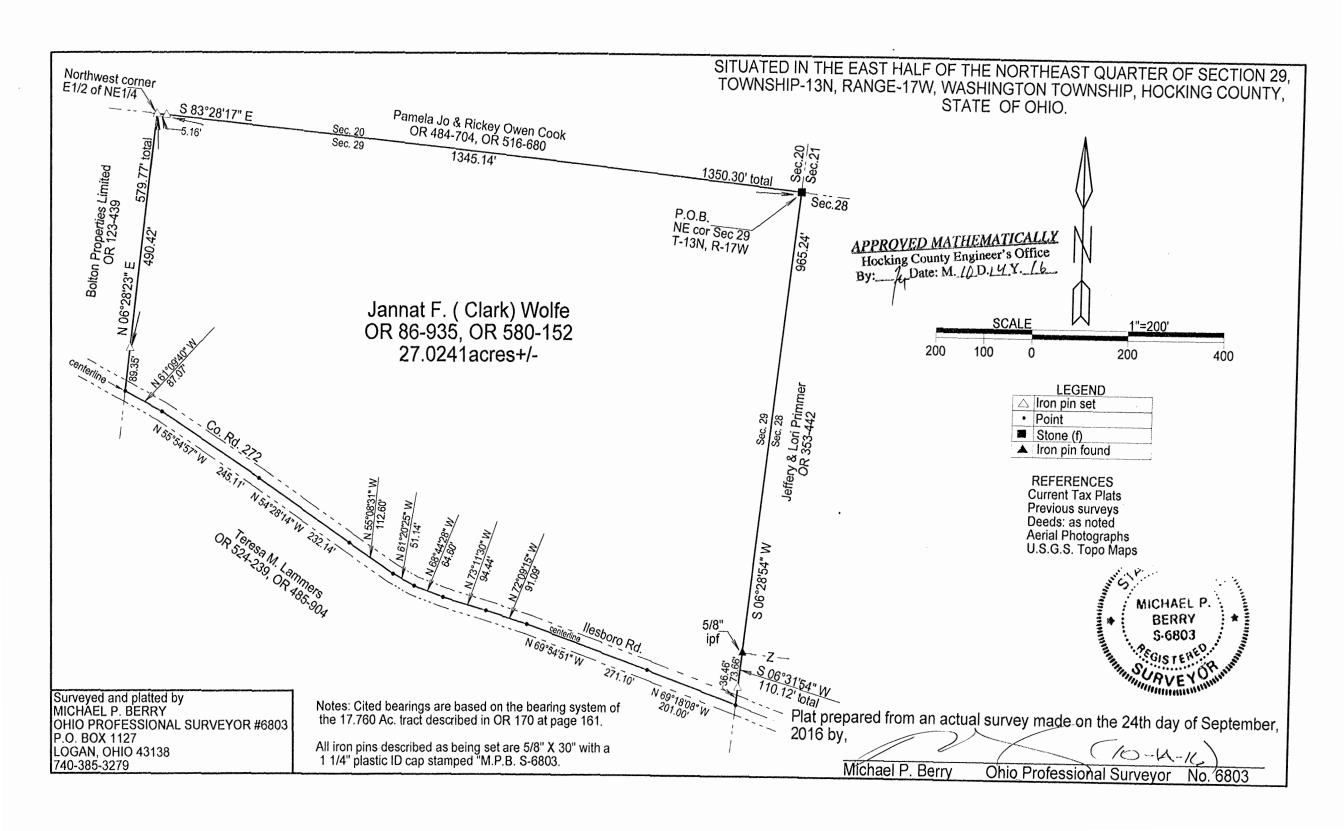
In Testimony Whereof, I have hereunto subscribed my name and affixed my official seal, on the day and year last aforesaid.

This Instrument was prepared by

OTARY PUBLIC ERANKLIN COLL

Adrian-M. Shunza-

MY COMMISSION EXPIRES JAN. 22 19.00



#### **DESCRIPTION OF 27.0241 ACRE TRACT**

Being the tract of land described in Vol. 86, Pg. 935, & Vol. 580, Pg. 152 Hocking County Official Records, situated in the E ½ of the NE ¼ of Sec. 29, Washington Twp., T-13N, R-17W, Hocking County, Ohio, and being more particularly described as follows:

Beginning at a stone monument found on the NE corner of Sec. 29;

Thence, with the east line of said section, S 6 degrees 28' 54" W a distance of 965.24 ft. to a 5/8" iron pin found on the NW corner of the 1.3510 Ac. tract described in O.R. Vol. 353, Pg. 442:

Thence, continuing with the east line of Sec. 29, and along the west line of said 1.3510 Ac. tract, S 6 degrees 31' 54" W, passing an iron pin set at 73.66 ft., going a total distance of 110.12 ft. to a point in the center of Co. Rd. No. 272 (Ilesboro Rd.);

Thence with the centerline of said county road the following 10 (ten) courses:

- 1) N 69 degrees 18' 08" W a distance of 201.00 ft. to a point;
- 2) N 69 degrees 54' 51" W a distance of 271.10 ft. to a point;
- 3) N 72 degrees 09' 15" W a distance of 91.09 ft. to a point;
- 4) N 73 degrees 11' 30" W a distance of 94.44 ft. to a point;
- 5) N 68 degrees 44' 28" W a distance of 64.60 ft. to a point;
- 6) N 61 degrees 20' 25" W a distance of 51.14 ft. to a point;
- 7) N 55 degrees 08' 31" W a distance of 112.60 ft. to a point;
- 8) N 54 degrees 28' 14" W a distance of 232.14 ft. to a point;
- 9) N 55 degrees 54' 57" W a distance of 245.11 ft. to a point;
- 10) N 61 degrees 09' 40" W a distance of 87.07 ft. to a point on the west line of said E ½ of the NE ¼;

Thence, leaving Co. Rd. 272 and with said west line, N 6 degrees 28' 23" E, passing an iron pin set at 89.35 ft., going a total distance of 579.77 ft. to an iron pin set on the NW corner of said  $E \frac{1}{2}$  of the NE  $\frac{1}{4}$ ;

Thence, with the north line of Sec. 29, S 83 degrees 28' 17" E, passing an iron pin set at 5.16 ft., going a total distance of 1350.30 ft. to the place of beginning, containing 27.0241 acres, more or less, and being subject to the right-of-way of Co. Rd. 272 and all valid easements.

Cited bearings are based on the bearing system of the 17.760 Ac. tract described in O.R. Vol. 170, Pg. 161.

All iron pins described as being set are 5/8" X 30" with a 1  $\frac{1}{4}$ " plastic I.D. cap stamped "M.P.B. S-6803".

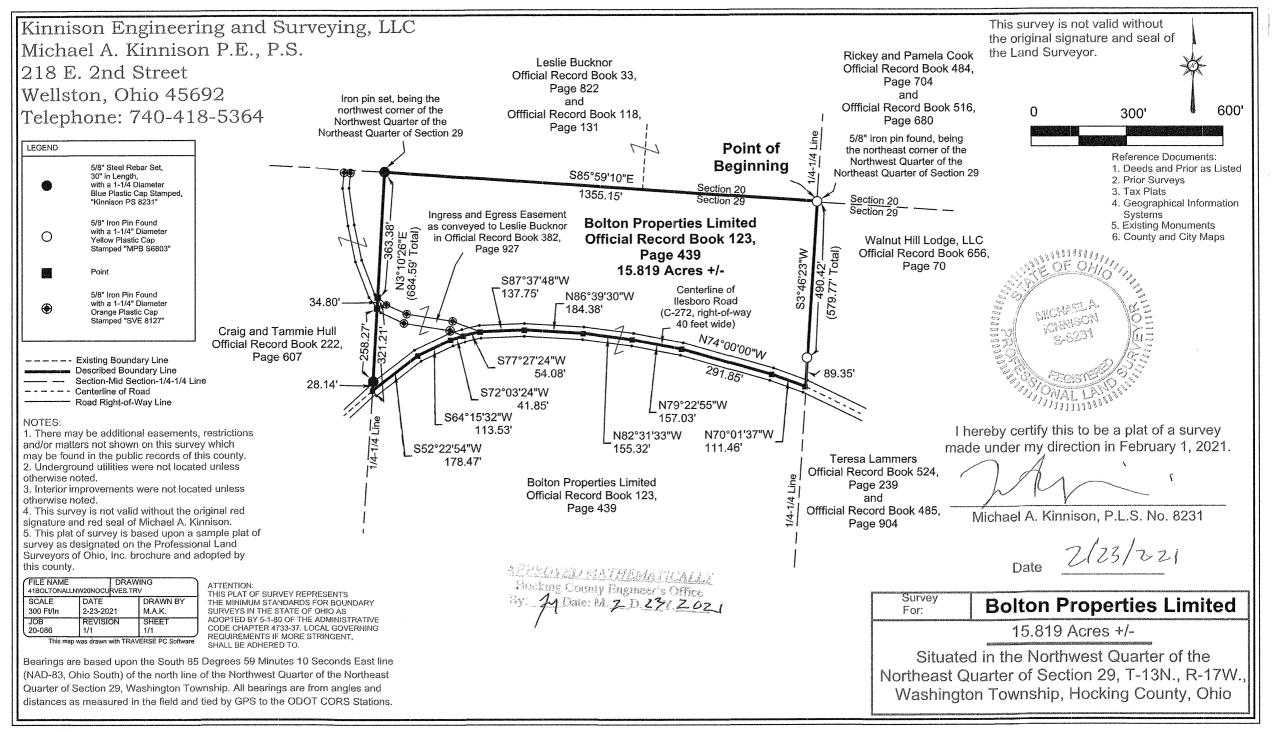
The above description is the result of an actual survey made by Michael P. Berry, Ohio Registered Surveyor No. 6803, on Sept. 24, 2016.

BERRY

APPROVED MATHEMATICALLY
Hocking County Engineer's Office
By: 14 Date: M. 10D. 14.16

Michael P. Berry

46002



# Survey for Bolton Properties Limited 15.819 Acres more or less

Situated in the State of Ohio, County of Hocking, Township of Washington, being in the Northwest Quarter of the Northeast Quarter of Section 29, Township 13N., Range 17W. and being a part of the original tract as transferred to Bolton Properties Limited and recorded in Official Record Book 123, Page 439 and being bounded and described as follows:

Beginning at a 5/8" iron pin found with a 1-1/4" diameter yellow plastic cap stamped "MPB S6803" at the northeast corner of said Northwest Quarter of the Northeast Quarter, being the southeasterly corner of a tract as conveyed to Leslie Bucknor and recorded in Official Record Book 33, Page 822 and Official Record Book 118, Page 131, being the northwesterly corner of a tract as conveyed to Walnut Hills Lodge, LLC and recorded in Official Record Book 656, Page 70 and being the principle **Point of Beginning** of this survey;

thence with the east line of said Northwest Quarter of the Northeast Quarter, being the westerly line of said tract as conveyed to Walnut Hills Lodge, LLC, South 3 degrees 46 minutes 23 seconds West a distance of 579.77 feet to a point in the centerline of Ilesboro Road (C-272, right-of-way 40 feet wide), being in the east line of said Northwest Quarter of the Northeast Quarter, being the southwesterly corner of said tract as conveyed to Walnut Hills Lodge, LLC, passing a 5/8" iron pin found with a 1-1/4" diameter yellow plastic cap stamped "MPB S6803" at a distance of 490.42 feet;

thence leaving the east line of said Northwest Quarter of the Northeast Quarter and with the centerline of said Ilesboro Road, being a division line through said tract that this survey is a part for the next 10 calls:

- 1. North 70 degrees 1 minutes 37 seconds West a distance of 111.46 feet to a point; thence
- 2. North 74 degrees 0 minutes 0 seconds West a distance of 291.85 feet to a point; thence
- 3. North 79 degrees 22 minutes 55 seconds West a distance of 157.03 feet to a point; thence
- 4. North 82 degrees 31 minutes 33 seconds West a distance of 155.32 feet to a point; thence
- 5. North 86 degrees 39 minutes 30 seconds West a distance of 184.38 feet to a point; thence
- 6. South 87 degrees 37 minutes 48 seconds West a distance of 137.75 feet to a point, being the southeasterly corner of an easement for ingress and egress as conveyed to Leslie Bucknor and recorded in Official Record Book 382, Page 927; thence
- 7. South 77 degrees 27 minutes 24 seconds West a distance of 54.08 feet to a point being the southwesterly corner of said easement for ingress and egress as conveyed to Leslie Bucknor; thence
- 8. South 72 degrees 3 minutes 24 seconds West a distance of 41.85 feet to a point; thence
- 9. South 64 degrees 15 minutes 32 seconds West a distance of 113.53 feet to a point; thence
- 10. South 52 degrees 22 minutes 54 seconds West a distance of 178.47 feet to point, being in the west line of said Northwest Quarter of the Northeast Quarter, being the southeasterly corner of a tract as conveyed to Craig and Tammie Hull and recorded in Official Record Book 222, Page 607;

thence leaving the centerline of said Ilesboro Road and with the west line of said Northwest Quarter of the Northeast Quarter, being the easterly line of said tract as conveyed to Craig and Tammie Hull, North 3 degrees 10 minutes 26 seconds East a distance of 684.59 feet to an iron pin set, being the northwest corner of said Northwest Quarter of the Northeast Quarter, being the northeasterly corner of said tract as conveyed to Craig and Tammie Hull, being in the southerly line of said tract as conveyed to Leslie Bucknor and recorded in Official Record Book 33, Page 822 and Official Record Book 118, Page 131, passing an iron pin set at a distance of 28.14 feet, passing a point in the southerly line of said easement for ingress and egress as conveyed to Leslie Bucknor and recorded in Official Record Book 382, Page 927 at a distance of 286.41 feet and passing a point in the northerly line of said easement for ingress and egress as conveyed to Leslie Bucknor at a distance of 321.21feet;

thence with the north line of said Northwest Quarter of the Northeast Quarter, being the southerly line of said tracts as conveyed to Leslie Bucknor, South 85 degrees 59 minutes 10 seconds East a distance of 1355.15 feet to the **Point of Beginning** and containing 15.819 acres more or less and being subject to the right-of way (40 feet wide) of Ilesboro Road (C-272), restrictions, reservations, zoning and easements of record.

All iron pins set are 5/8" steel rebar, 30 inches in length with a 1-1/4" diameter blue plastic cap stamped "Kinnison PS 8231".

All Deed Volumes and Official Record Books are referenced to the Hocking County Recorder's Office.

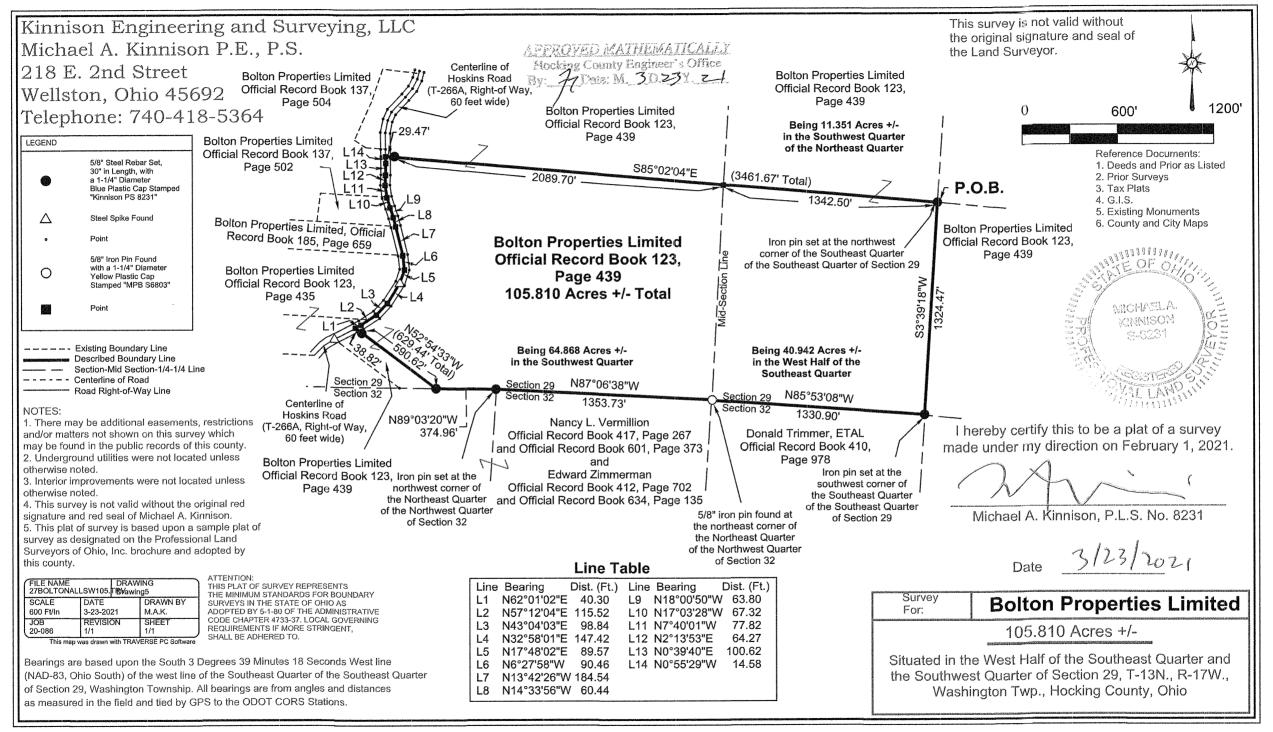
Bearings are based upon the South 85 degrees 59 minutes 10 seconds East line (NAD-83, Ohio South) of the north line of the Northwest Quarter of the Northeast Quarter of Section 29, Washington Township. All other bearings are from angles and distances as measured in the field and tied by GPS to the ODOT CORS stations.

A survey of this property was completed on February 1, 2021 under the supervision of Michael A. Kinnison, Engineer and Surveyor, 218 E. 2<sup>nd</sup> Street, Wellston, Ohio. Registered Surveyor Number 8231.

APPROVED MATHEMATICALLY
Hocking County Engineer's Office
By: A Date: M. Z. D. 23 Y 2.02/

Michael A. Kinnison, P.L.S. No. 8231

Date



# Survey for Bolton Properties Limited 105.810 Acres more or less

Situated in the State of Ohio, County of Hocking, Township of Washington, being in the West Half of the Southeast Quarter and the Southwest Quarter of Section 29, Township 13N., Range 17W. and being a part of the original tracts as transferred to Bolton Properties Limited and recorded in Official Record Book 123, Page 439 and being bounded and described as follows:

Beginning at an iron pin set at the northwest corner of the Southeast Quarter of the Southeast Quarter, being the northwesterly corner of a tract as conveyed to Bolton Properties Limited and recorded in Official Record Book 123, Page 439 and being the principle **Point of Beginning** of this survey;

thence with the west line of said Southeast Quarter of the Southeast Quarter, being the westerly line of said tract as conveyed to Bolton Properties Limited and recorded in Official Record Book 123, Page 439, South 3 degrees 39 minutes 18 seconds West a distance of 1324.47 feet to an iron pin set, being the southwest corner of said Southeast Quarter of the Southeast Quarter, being the southwesterly corner of said tract as conveyed to Bolton Properties Limited and recorded in Official Record Book 123, Page 439, being the northeasterly corner of a tract as conveyed to Donald Trimmer, ETAL and recorded in Official Record Book 410, Page 978;

thence with the south line of the West Half of the Southeast Quarter of said Section 29, being the south line of said Section 29, being the northerly line of said tract as conveyed to Donald Trimmer, ETAL, North 85 degrees 53 minutes 8 seconds West a distance of 1330.90 feet to a 5/8" iron pin found with a 1-1/4" diameter yellow plastic cap stamped "MPB S6803", being in the south line of said Section 29, being the northeast corner of the Northeast Quarter of the Northwest Quarter of Section 32, Washington Township, being the northwesterly corner of said tract as conveyed to Donald Trimmer, ETAL, being the northeasterly corner of a tract as conveyed to Nancy L. Vermillion and recorded in Official Record Book 417, Page 267 and Official Record Book 601, Page 373 and Edward Zimmerman and recorded in Official Record Book 412, Page 702 and Official Record Book 634, Page 135;

thence with the north line of said Northeast Quarter of the Northwest Quarter of Section 32, being the south line of said Section 29, being the northerly line of said tract as conveyed to Nancy L. Vermillion and Edward Zimmerman, North 87 degrees 6 minutes 38 seconds West a distance of 1353.73 feet to an iron pin set, being the northwest corner of said Northeast Quarter of the Northwest Quarter of Section 32, being in the south line of said Section 29, being the northwesterly corner of said tract as conveyed to Nancy L. Vermillion and Edward Zimmerman, being the northeasterly corner of a second tract as conveyed to Nancy L. Vermillion and recorded in Official Record Book 417, Page 267 and Official Record Book 601, Page 373 and Edward Zimmerman and recorded in Official Record Book 412, Page 702 and Official Record Book 634, Page 135;

thence with the south line of said Southwest Quarter of Section 29, being the south line of said Section 29, being the northerly line of said second tract as conveyed to Nancy L. Vermillion and Edward Zimmerman, North 89 degrees 3 minutes 20 seconds West a distance of 374.96 feet to an iron pin set, being in the south line of said Southwest Quarter of Section 29, being in the south line of said Section 29, being in the northerly line of said second tract as conveyed to Nancy L. Vermillion and Edward Zimmerman;

thence leaving the south line of said Southwest Quarter of Section 29, being the south line of said Section 29 and with a division line through said tracts that this survey is a part, North 52 degrees 54 minutes 33 seconds West a distance of 629.44 feet to a point in the centerline of Hoskins

Road (T-266A, right-of-way 60 feet wide), being in the easterly line of a tract as conveyed to Bolton Properties Limited and recorded in Official Record Book 123, Page 435, passing an iron pin set at a distance of 590.62 feet,

thence with the centerline of said Hoskins Road, being the easterly line of said tract as conveyed to Bolton Properties Limited and recorded in Official Record Book 137, Page 504 and continuing

with a line being the easterly lines of a tract as conveyed to Bolton Properties Limited and recorded in Official Record Book 185, Page 659, a tract as conveyed to Bolton Properties Limited and recorded in Official Record Book 137, Page 502 and a tract as conveyed to Bolton Properties Limited and recorded in Official Record Book 137, Page 504 for the next 14 calls:

- 1. North 62 degrees 1 minutes 2 seconds East a distance of 40.30 feet to a point; thence
- 2. North 57 degrees 12 minutes 4 seconds East a distance of 115.52 feet to a point; thence
- 3. North 43 degrees 4 minutes 3 seconds East a distance of 98.84 feet to a point; thence
- 4. North 32 degrees 58 minutes 1 seconds East a distance of 147.42 feet to a steel spike found; thence
- 5. North 17 degrees 48 minutes 2 seconds East a distance of 89.57 feet to a point; thence
- 6. North 6 degrees 27 minutes 58 seconds West a distance of 90.46 feet to a point; thence
- 7. North 13 degrees 42 minutes 26 seconds West a distance of 184.54 feet to a point; thence
- 8. North 14 degrees 33 minutes 56 seconds West a distance of 60.44 feet to a point; thence
- 9. North 18 degrees 0 minutes 50 seconds West a distance of 63.80 feet to a point; thence
- 10. North 17 degrees 3 minutes 28 seconds West a distance of 67.32 feet to a point; thence
- 11. North 7 degrees 40 minutes 1 seconds West a distance of 77.82 feet to a point; thence
- 12. North 2 degrees 13 minutes 53 seconds East a distance of 64.27 feet to a point; thence
- 13. North 0 degrees 39 minutes 40 seconds East a distance of 100.62 feet to a point; thence
- 14. North 0 degrees 55 minutes 29 seconds West a distance of 14.58 feet to a point, being in the easterly line of said tract as conveyed to Bolton Properties Limited and recorded in Official Record Book 137, Page 504;

thence leaving the centerline of said Hoskins Road and with a division line through said tracts that this survey is a part, South 85 degrees 2 minutes 4 seconds East a distance of 3461.67 feet to the **Point of Beginning** and containing 105.810 acres more or less, passing an iron pin set at a distance of 29.47 feet, being 40.942 acres more or less in the West Half of the Southeast Quarter of Section 29 and being 64.868 acres more or less in the Southwest Quarter of Section 29 and being and subject to the right-of-way of Hoskins Road (T-266A,right-of-way 60 feet wide), restrictions, reservations, zoning and easements of record.

All iron pins set are 5/8" steel rebar, 30 inches in length with a 1-1/4" diameter blue plastic cap stamped "Kinnison PS 8231".

All Deed Volumes and Official Record Books are referenced to the Hocking County Recorder's Office.

Bearings are based upon the South 3 degrees 39 minutes 18 seconds West line (NAD-83, Ohio South) of the west line of the Southeast Quarter of the Southeast Quarter of Section 29, Washington Township. All other bearings are from angles and distances as measured in the field and tied by GPS to the ODOT CORS stations.

A survey of this property was completed on February 1, 2021 under the supervision of Michael A. Kinnison, Engineer and Surveyor, 218 E. 2<sup>nd</sup> Street, Wellston, Ohio. Registered Surveyor Number 8231.

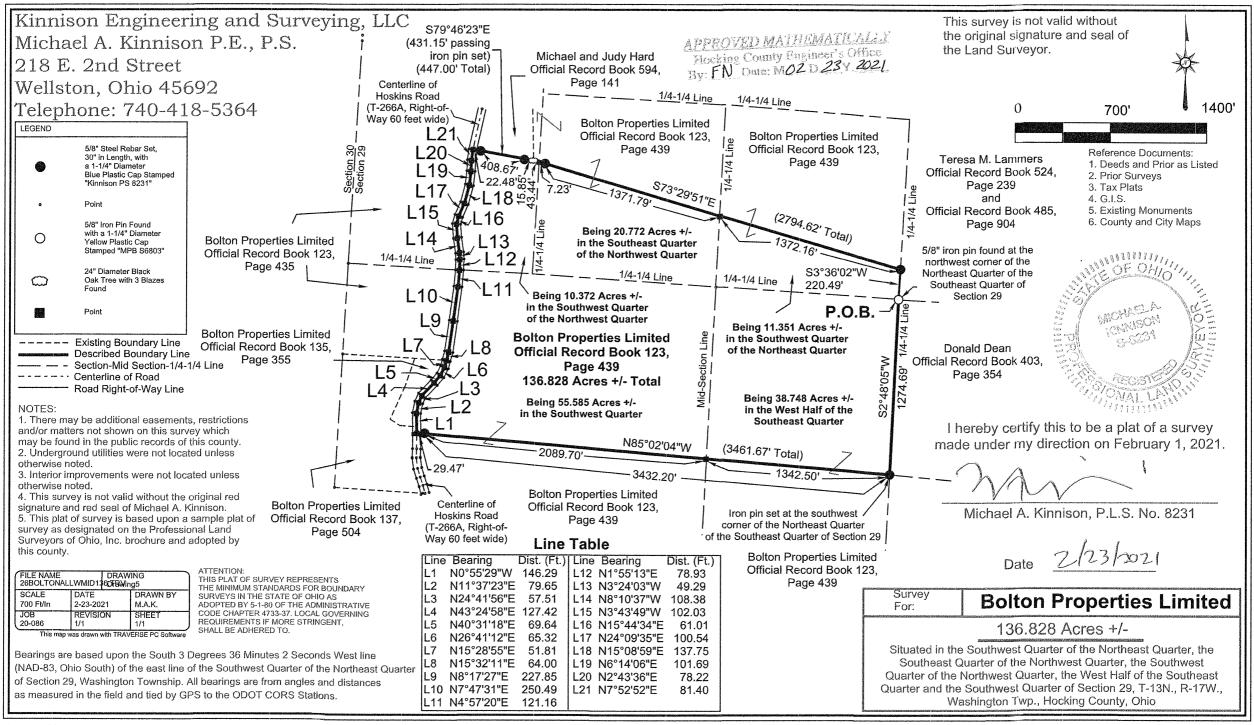
AFPROVED MAINEMATICALLY
Hocking County Engineer's Office
By: Jane: M. 3 D.Z.3Y. 21



Michael A. Kinnison, P.L.S. No. 8231

23/ 10 Data

1



## Survey for Bolton Properties Limited 136.828 Acres more or less

Situated in the State of Ohio, County of Hocking, Township of Washington, being in the Southwest Quarter of the Northeast Quarter, the Southeast Quarter of the Northwest Quarter, the Southwest Quarter of the Northwest Quarter, the West Half of the Southeast Quarter and the Southwest Quarter of Section 29, Township 13N., Range 17W. and being a part of the original tracts as transferred to Bolton Properties Limited and recorded in Official Record Book 123, Page 439 and being bounded and described as follows:

Beginning at a 5/8" iron pin found with a 1-1/4" diameter yellow plastic cap stamped "MPB S6803" at the northwest corner of the Northeast Quarter of the Southeast Quarter, being the southwesterly corner of a tract as conveyed to Teresa M. Lammers and recorded in Official Record Book 524, Page 239 and Official Record Book 485, Page 904, being the northwesterly corner of a tract as conveyed to Donald Dean and recorded in Official Record Book 403, Page 354 and being the principle **Point of Beginning** of this survey;

thence with the east line of said Northeast Quarter of the Southeast Quarter, being the westerly line of said tract as conveyed to Donald Dean, South 2 degrees 48 minutes 5 seconds West a distance of 1274.69 feet to an iron pin set, being the southwest corner of said Northeast Quarter of the Southeast Quarter, being the southwesterly corner of said tract as conveyed to Donald Dean;

thence leaving the southwest corner of said Northeast Quarter of the Southeast Quarter and with a division line through said tracts that this survey is a part, North 85 degrees 2 minutes 4 seconds West a distance of 3461.67 feet to a point in the centerline of Hoskins Road (T-266A, Right-of Way of 60 feet wide), being in the easterly line of a tract as conveyed to Bolton Properties Limited and recorded in Official Record Book 137, Page 504, passing an iron pin set at a distance of 3432.20 feet, passing a point in the west line of said West Half of the Southeast Quarter at a distance of 1342.50 feet;

thence with the centerline of said Hoskins Road, being the easterly line of said tract as conveyed to Bolton Properties Limited and recorded in Official Record Book 137, Page 504 and continuing with a line being the easterly lines of a tract as conveyed to Bolton Properties Limited and recorded in Official Record Book 135, Page 355 and a tract as conveyed to Bolton Properties Limited and recorded in Official Record Book 123, Page 435 for the next 21 calls:

- 1. North 0 degrees 55 minutes 29 seconds West a distance of 146.29 feet to a point; thence
- 2. North 11 degrees 37 minutes 23 seconds East a distance of 79.65 feet to a point; thence
- 3. North 24 degrees 41 minutes 56 seconds East a distance of 57.51 feet to a point; thence
- 4. North 43 degrees 24 minutes 58 seconds East a distance of 127.42 feet to a point; thence
- 5. North 40 degrees 31 minutes 18 seconds East a distance of 69.64 feet to a point; thence
- 6. North 26 degrees 41 minutes 12 seconds East a distance of 65.32 feet to a point; thence
- 7. North 15 degrees 28 minutes 55 seconds East a distance of 51.81 feet to a point; thence
- 8. North 15 degrees 32 minutes 11 seconds East a distance of 64.00 feet to a point; thence

9. North 8 degrees 17 minutes 27 seconds East a distance of 227.85 feet to a point; thence 10. North 7 degrees 47 minutes 31 seconds East a distance of 250.49 feet to a point; thence 11. North 4 degrees 57 minutes 20 seconds East a distance of 121.16 feet to a point; thence 12. North 1 degrees 55 minutes 13 seconds East a distance of 78.93 feet to a point; thence 13. North 3 degrees 24 minutes 3 seconds West a distance of 49.29 feet to a point; thence 14. North 8 degrees 10 minutes 37 seconds West a distance of 108.38 feet to a point; thence 15. North 3 degrees 43 minutes 49 seconds West a distance of 102.03 feet to a point; thence 16. North 15 degrees 44 minutes 34 seconds East a distance of 61.01 feet to a point; thence 17. North 24 degrees 9 minutes 35 seconds East a distance of 100.54 feet to a point; thence 18. North 15 degrees 8 minutes 59 seconds East a distance of 137.75 feet to a point; thence 19. North 6 degrees 14 minutes 6 seconds East a distance of 78.22 feet to a point; thence

Record Book 594, Page 141; thence leaving the centerline of said Hoskins Road and with the southerly line of said tract as conveyed to Michael and Judy Hard, South 79 degrees 46 minutes 23 seconds East a distance of 447.00 feet to a 24" diameter black oak tree with three blazes, being the southeasterly corner of said tract as conveyed to Michael and Judy Hard, passing iron pins set at distances of 22.48 feet

and 431.15 feet;

21. North 7 degrees 52 minutes 52 seconds East a distance of 81.40 feet to a point, being the southwesterly corner of a tract as conveyed to Michael and Judy Hard and recorded in Official

thence with a division line through tracts that this survey is a part, South 73 degrees 29 minutes 51 seconds East a distance of 2794.62 feet to an iron pin set in the east line of said Southwest Quarter of the Northeast Quarter, being in the westerly line of said tract as conveyed to Teresa M. Lammers and recorded in Official Record Book 524, Page 239 and Official Record Book 485, Page 904, passing an iron pin set at a distance of 50.67 feet, passing a point in the west line of said Southeast Quarter of the Northwest Quarter at a distance of 43.44 feet and passing a point in the west line of said Southwest Quarter of the Northeast Quarter at a distance of 1422.46 feet;

thence with the east line of said Southwest Quarter of the Northeast Quarter, being the westerly line of said tract as conveyed to Teresa M. Lammers, South 3 degrees 36 minutes 2 seconds West a distance of 220.49 feet to the **Point of Beginning** and containing 136.828 acres more or less, being 10.372 acres more or less in the Southwest Quarter of the Northwest Quarter of Section 29, being 20.772 acres more or less in the Southeast Quarter of the Northwest Quarter of Section 29, being 11.351 acres more or less in the Southwest Quarter of the Northeast Quarter of Section 29, being 38.748 acres more or less in the West Half of the Southeast Quarter of Section 29 and being 55.585 acres more or less in the Southwest Quarter of Section 29 and being and subject to Hoskins Road (T-266A) right-of way (60 feet wide), restrictions, reservations, zoning and easements of record.


All iron pins set are 5/8" steel rebar, 30 inches in length with a 1-1/4" diameter blue plastic cap stamped "Kinnison PS 8231".

All Deed Volumes and Official Record Books are referenced to the Hocking County Recorder's Office.

Bearings are based upon the South 3 degrees 36 minutes 2 seconds West line (NAD-83, Ohio South) of the east line of the Southwest Quarter of the Northeast Quarter of Section 29, Washington Township. All other bearings are from angles and distances as measured in the field and tied by GPS to the ODOT CORS stations.

A survey of this property was completed on February 1, 2021 under the supervision of Michael A. Kinnison, Engineer and Surveyor, 218 E. 2<sup>nd</sup> Street, Wellston, Ohio. Registered Surveyor Number 8231.

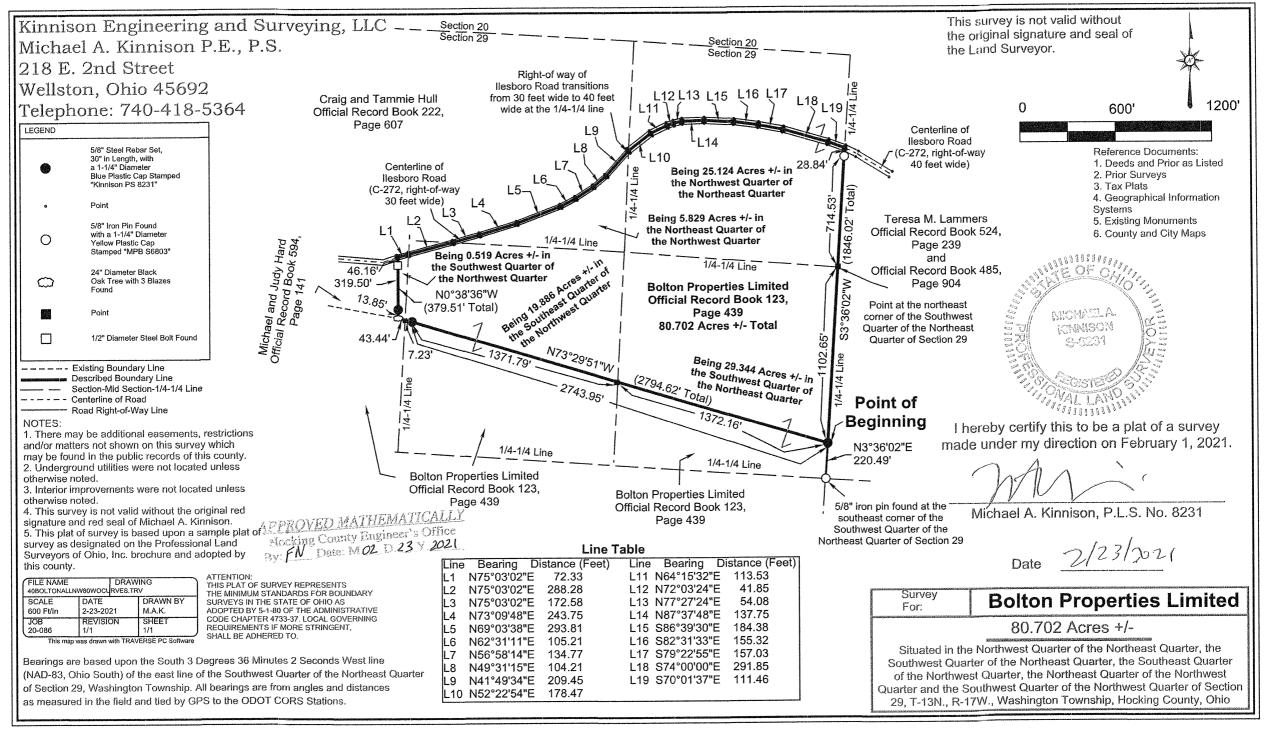
ASPROVED MAIHEMATICALLY
Hooking County Engineer's Office
By: FN Date: M.OZ.D.23 v. 2021.



Michael A. Kinnison, P.L.S. No. 8231

2/23/2021

Date



## Survey for Bolton Properties Limited 80.702 Acres more or less

Situated in the State of Ohio, County of Hocking, Township of Washington, being in the Northwest Quarter of the Northeast Quarter, the Southwest Quarter of the Northwest Quarter, the Southeast Quarter of the Northwest Quarter and the Southwest Quarter of the Northwest Quarter of Section 29, Township 13N., Range 17W. and being a part of the original tracts as transferred to Bolton Properties Limited and recorded in Official Record Book 123, Page 439 and being bounded and described as follows:

Beginning at a 5/8" iron pin found with a 1-1/4" diameter yellow plastic cap stamped "MPB S6803" at the southeast corner of said Southwest Quarter of the Northeast Quarter, being the southwesterly corner of a tract as conveyed to Teresa M. Lammers and recorded in Official Record Book 524, Page 239 and Official Record Book 485, Page 904;

thence with the east line of said Southwest Quarter of the Northeast Quarter, being the westerly line of said tract as conveyed to Teresa M. Lammers, North 3 degrees 36 minutes 2 seconds East a distance of 220.49 feet to an iron pin set in the east line of said Southwest Quarter of the Northeast Quarter, being in the westerly line of said tract as conveyed to Teresa M. Lammers and being the principle **Point of Beginning** of this survey;

thence leaving the east line of said Southwest Quarter of the Northeast Quarter and with a division line through said tracts that this survey is a part, North 73 degrees 29 minutes 51 seconds West a distance of 2794.62 feet to a 24" diameter black oak tree with three blazes, being the southeasterly corner of a tract as conveyed to Michael and Judy Hard and recorded in Official Record Book 594, Page 141, passing an iron pin set at a distance of 2743.95 feet, passing a point in the west line of said Southwest Quarter of the Northeast Quarter at a distance of 1372.16 feet and passing a point in the west line of said Southeast Quarter of the Northwest Quarter at a distance of 2751.18 feet;

thence with the easterly line of said tract as conveyed to Michael and Judy Hard, North 0 degrees 38 minutes 36 seconds West a distance of 379.51 feet to a point in the centerline of Ilesboro Road (C-272, right-of-way 30 feet wide), being the northeasterly corner of said tract as conveyed to Michael and Judy Hard, being in the southerly line of a tract as conveyed to Craig and Tammie Hull and recorded in Official Record Book 222, Page 607, passing an iron pin set at a distance of 13.85 feet and passing a ½" diameter steel bolt found at a distance of 333.35 feet;

thence with the centerline of said Ilesboro Road, being the southerly line of said tract as conveyed to Craig and Tammie Hull for the next 9 calls:

- 1. North 75 degrees 3 minutes 2 seconds East a distance of 72.33 feet to a point in the west line of said Southwest Quarter of the Northeast Quarter; thence
- 2. North 75 degrees 3 minutes 2 seconds East a distance of 288.28 feet to a point in the north line of said Southwest Quarter of the Northeast Quarter; thence
- 3. North 75 degrees 3 minutes 2 seconds East a distance of 172.58 feet to a point; thence
- 4. North 73 degrees 9 minutes 48 seconds East a distance of 243.75 feet to a point; thence

- 5. North 69 degrees 3 minutes 38 seconds East a distance of 293.81 feet to a point; thence
- 6. North 62 degrees 31 minutes 11 seconds East a distance of 105.21 feet to a point; thence
- 7. North 56 degrees 58 minutes 14 seconds East a distance of 134.77 feet to a point; thence
- 8. North 49 degrees 31 minutes 15 seconds East a distance of 104.21 feet to a point; thence
- 9. North 41 degrees 49 minutes 34 seconds East a distance of 209.45 feet to a point in the west line of said Northwest Quarter of the Northeast Quarter, being the southeasterly corner of said tract as conveyed to Craig and Tammie Hull, being the transition point of the right-of-way of Ilesboro Road from 30 feet wide to 40 feet wide;

thence leaving the west line of said Northwest Quarter of the Northeast Quarter and continuing with the centerline of said Ilesboro Road (C-272, right-of-way 40 feet wide), being a division line through said tracts that this survey is a part for the next 10 calls:

- 1. North 52 degrees 22 minutes 54 seconds East a distance of 178.47 feet to a point; thence
- 2. North 64 degrees 15 minutes 32 seconds East a distance of 113.53 feet to a point; thence
- 3. North 72 degrees 3 minutes 24 seconds East a distance of 41.85 feet to a point; thence
- 4. North 77 degrees 27 minutes 24 seconds East a distance of 54.08 feet to a point; thence
- 5. North 87 degrees 37 minutes 48 seconds East a distance of 137.75 feet to a point; thence
- 6. South 86 degrees 39 minutes 30 seconds East a distance of 184.38 feet to point; thence
- 7. South 82 degrees 31 minutes 33 seconds East a distance of 155.32 feet to point; thence
- 8. South 79 degrees 22 minutes 55 seconds East a distance of 157.03 feet to point; thence
- 9. South 74 degrees 0 minutes 0 seconds East a distance of 291.85 feet to point; thence
- 10. South 70 degrees 1 minutes 37 seconds East a distance of 111.46 feet to point, being in the east line of said Northwest Quarter of the Northeast Quarter, being the northwesterly corner of said tract as conveyed to Teresa M. Lammers and recorded in Official Record Book 524, Page 239 and Official Record Book 485, Page 904;

thence leaving the centerline of said Ilesboro Road and with the east line of said Northwest Quarter of the Northeast Quarter and continuing with the west line of said Southwest Quarter of the Northeast Quarter, being the westerly line of said tract as conveyed to Teresa M. Lammers, South 3 degrees 36 minutes 2 seconds West a distance of 1846.02 feet to the **Point of Beginning** and containing 80.702 acres more or less, passing a 5/8" iron pin found with a 1-1/4" diameter yellow plastic cap stamped "MPB S6803" at a distance of 28.84 feet, being 25.124 acres more or less in the Northwest Quarter of the Northeast Quarter of Section 29, being 29.344 acres more or less in the Southwest Quarter of the Northeast Quarter of Section 29, being 19.886 acres more or less in the Southeast Quarter of the Northwest Quarter of Section 29, being 5.829 acres more or less in the Northeast Quarter of the Northwest Quarter of Section 29 and being 0.519 acres more or less in the Southwest Quarter of the Northwest Quarter of Section 29 and being and subject to the right of way (30 feet wide) of Ilesboro Road (C-272) and subject to the right of way (40 feet wide) of Ilesboro Road (C-272), restrictions, reservations, zoning and easements of record.

All iron pins set are 5/8" steel rebar, 30 inches in length with a 1-1/4" diameter blue plastic cap stamped "Kinnison PS 8231".

All Deed Volumes and Official Record Books are referenced to the Hocking County Recorder's Office.

Bearings are based upon the South 3 degrees 36 minutes 2 seconds West line (NAD-83, Ohio South) of the east line of the Southwest Quarter of the Northeast Quarter of Section 29, Washington Township. All other bearings are from angles and distances as measured in the field and tied by GPS to the ODOT CORS stations.

A survey of this property was completed on February 1, 2021 under the supervision of Michael A. Kinnison, Engineer and Surveyor, 218 E. 2<sup>nd</sup> Street, Wellston, Ohio. Registered Surveyor Number 8231.

APPROVED MATHEMATICALLY
Hocking County Engineer's Office
By: EU Date: M.O. D. 23 Y. 2021

MICHAELA IGHNISON SCIST

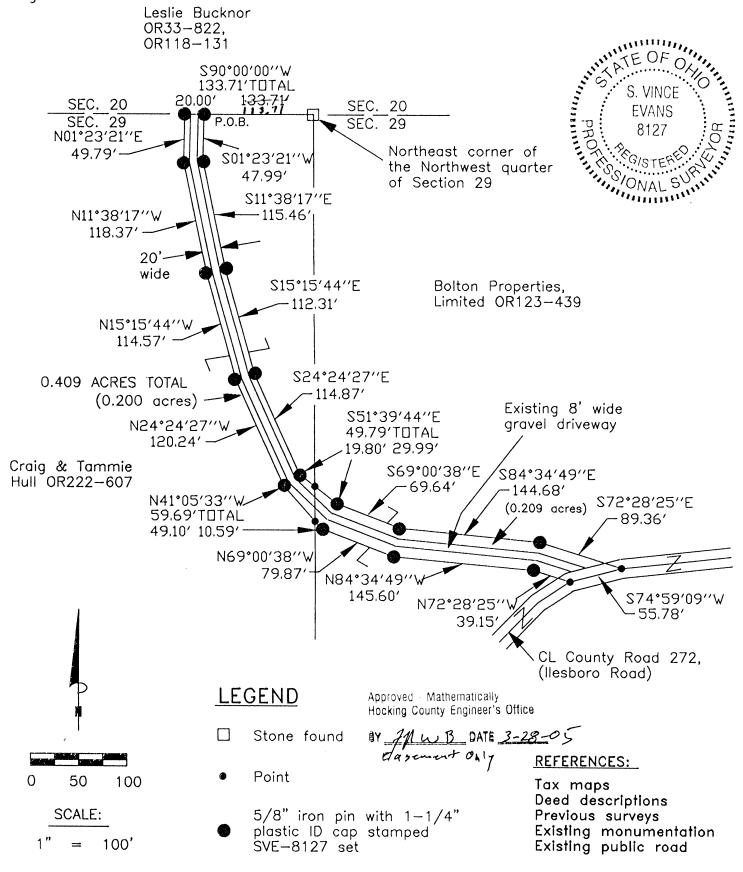
Michael A. Kinnison, P.L.S. No. 8231

ъ.

PLAT OF A 0.409 ACRE EASEMENT OF INGRESS AND EGRESS FOR LESLIE BUCKNOR

·409Ac. Easement

Situated in Washington Township, Hocking County, Ohio; being part of the Northwest quarter of the Northeast quarter and part of the Northwest quarter both of Section 29, Township 13, Range 17.



### REFERENCE BEARING:

The North line of Section 29 as South 90 degrees 00 minutes 00 seconds West. Bearings are based upon an assumed meridian and are to denote angles only.

### **CERTIFICATION:**

I hereby certify that an actual survey was made under my supervision of the premises shown hereon on the 24th day of March , 2005 and that the plat is a correct representation of the premises as described by said survey.

S. Circles
Registered Surveyor No. 8127

Survey by:

SVE Surveying — S. Vince Evans P.S. 8127 37381 Davis Chapel Road, Logan, Ohio 43138 Phone (740) 380—3884 FAX (740) 380—0134

## SURVEY DESCRIPTION OF A 0.409 ACRE EASEMENT OF INGRESS AND EGRESS FOR LESLIE BUCKNOR

Situated in Washington Township, Hocking County, Ohio; being part of the Northwest quarter of the Northeast quarter and part of the Northwest quarter both of Section 29, Township 13, Range 17; and being more particularly described as follows:

Being part of a 40 acre tract as described in deed book Volume OR123, Page 439 to Bolton Properties, Limited; being part of a 73.75 acre tract as described in deed book Volume OR222, Page 607 to Craig and Tammie Hull.

Commencing for reference at a Stone found at the Northeast corner of the Northwest of Section 29 of Washington Township;

Thence with the North line of Section 29, South 90 degrees 00 minutes 00 seconds West a distance of 133.71 feet to a 5/8" iron pin set and being the point of **Beginning** of the easement to be described; 113.71

Thence leaving the North line of Section 29, South 01 degrees 23 minutes 21 seconds West a distance of 47.99 feet to a 5/8" iron pin set;

Thence South 11 degrees 38 minutes 17 seconds East a distance of 115.46 feet to a 5/8" iron pin set;

Thence South 15 degrees 15 minutes 44 seconds East a distance of 112.31 feet to a 5/8" iron pin set;

Thence South 24 degrees 24 minute 27 seconds East a distance of 114.87 feet to a 5/8" iron pin set;

Thence South 51 degrees 39 minutes 44 seconds East a distance of 49.79 feet to a 5/8" iron pin set, passing a Point on the East line of the Northwest quarter of Section 29 at a distance of 19.80 feet;

Thence South 69 degrees 00 minutes 38 seconds East a distance of 69.64 feet to a 5/8" iron pin set;

Thence South 84 degrees 34 minutes 49 seconds East a distance of 144.68 feet to a 5/8" iron pin set;

Thence South 72 degrees 28 minutes 25 seconds East a distance of 89.36 feet to a Point in the centerline of County Road 272 (Ilesboro Road);

Thence with the centerline of said County Road 272 (Ilesboro Road), South 74 degrees 59 minutes 09 seconds West a distance of 55.78 feet to a Point;

Thence leaving the centerline of said County Road 272 (Ilesboro Road), North 72 degrees 28 minutes 25 seconds West a distance of 39.15 feet to a 5/8" iron pin set;

Thence North 84 degrees 34 minutes 49 seconds West a distance of 145.60 feet to a 5/8" iron pin set;

Thence North 69 degrees 00 minutes 38 seconds West a distance of 79.87 feet to a 5/8" iron pin set;

Thence North 41 degrees 05 minutes 33 seconds West a distance of 59.69 feet to a 5/8" iron pin set, passing a Point on the East line of the Northwest quarter of Section 29 at a distance of 10.59 feet;

Thence North 24 degrees 24 minutes 27 seconds West a distance of 120.24 feet to a 5/8" iron pin set;

Thence North 15 degrees 15 minutes 44 seconds West a distance of 114.57 feet to a 5/8" iron pin set;

Thence North 11 degrees 38 minutes 17 seconds West a distance of 118.37 feet to a 5/8" iron pin set;

Thence North 01 degrees 23 minutes 21 seconds East a distance of 49.79 feet to a 5/8" iron pin set on the

North line of Section 29;

Thence with the North line of Section 29, North 90 degrees 00 minutes 00 seconds East a distance of 20.00 feet to the point of beginning and containing 0.409 acres (0.209 acres in the Northwest quarter of the Northeast quarter of Section 29, and 0.200 acres in the Northwest quarter of Section 29, more or less, subject to the public easement of said County Road 272 (Ilesboro Road) and any other public or private easements of record.

The above 0.409 acre easement was based upon information obtained from tax maps, deed descriptions, previous surveys, existing monumentation, and an existing public road. The reference bearing for this survey is the North line of Section 29 as South 90 degrees 00 minutes 00 seconds West. Bearings are based upon an assumed meridian and are to denote angles only.

All iron pins set by this survey are 5/8" by 30" and are capped by a 1-1/4" plastic identification cap stamped "SVE-8127".

The above described property was surveyed by S. Vince Evans, Ohio Registered Surveyor No. 8127, on March 24, 2005.

S. VINCE

EVANS

Survey by: SVE Surveying

S. Vince Evans, P. S. 8127 37381 Davis Chapel Road Logan, Ohio 43138 Phone (740) 380-3884

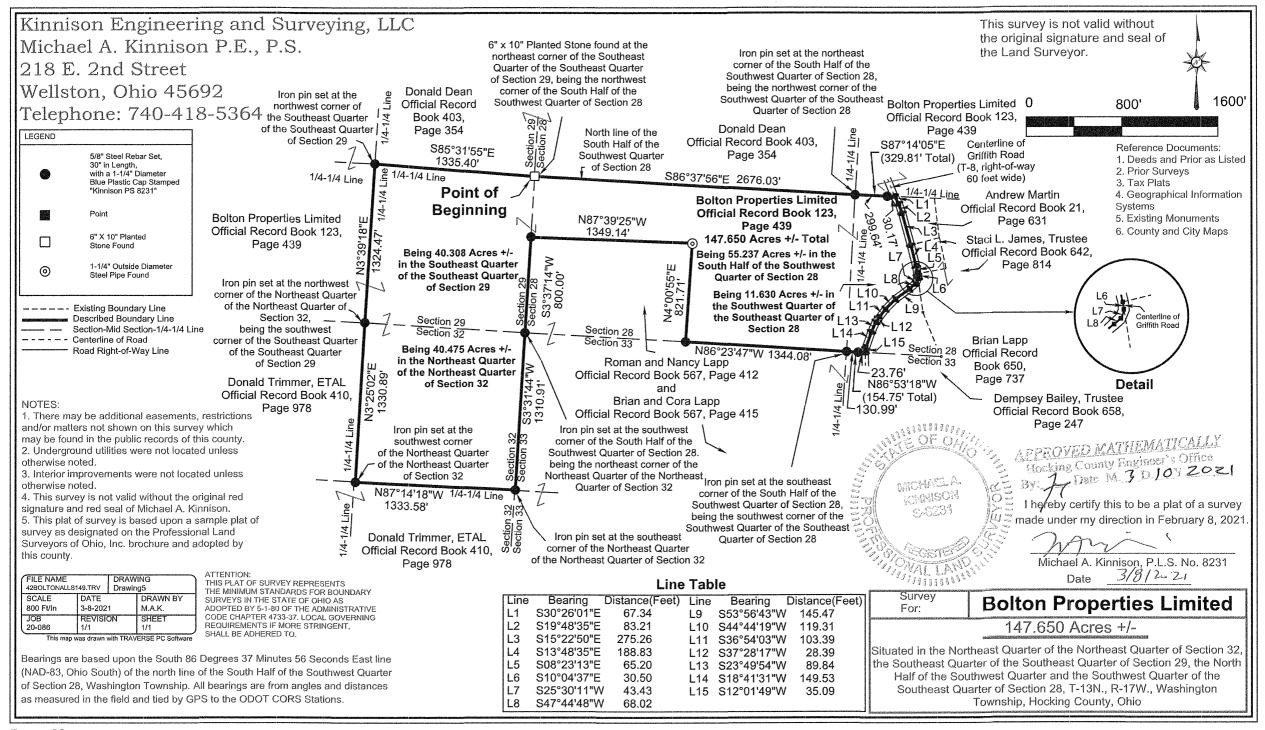
FAX (740) 380-0134

Approved - Mathematically
Hocking County Engineer's Office

NNCE

Approved - Mathematically
Hocking County Engineer's Office

/ La sema



# Survey for Bolton Properties Limited 147.650 Acres more or less

Situated in the State of Ohio, County of Hocking, Township of Washington, being in the Northeast Quarter of the Northeast Quarter of Section 32, the Southeast Quarter of the Southeast Quarter of Section 29, the South Half of the Southeast Quarter and the Southwest Quarter of the Southeast Quarter of Section 28, Township 13N., Range 17W. and being a part of the original tracts as transferred to Bolton Properties Limited and recorded in Official Record Book 123, Page 439 and being bounded and described as follows:

Beginning at a 6"x10" planted stone found at the northeast corner of said Southeast Quarter of the Southeast Quarter of Section 29, being the northwest corner of said South Half of the Southeast Quarter of Section 28, being in the east line of said Section 29, being in the west line of said Section 28, being the southeasterly corner of a tract as conveyed to Donald Dean and recorded in Official Record Book 403, Page 354, being the southwesterly corner of a second tract as conveyed to Donald Dean and recorded in Official Record Book 403, Page 354 and being the principle **Point of Beginning** of this survey;

thence leaving the east line of said Section 29 and the west line of said Section 28 and with the north line of said South Half of the Southeast Quarter of Section 28, being the southerly line of said second tract as conveyed to Donald Dean, South 86 degrees 37 minutes 56 seconds East a distance of 2676.03 feet to an iron pin set, being the northeast corner of said South Half of the Southeast Quarter of Section 28, being the northwest corner of said Southwest Quarter of the Southeast Quarter of Section 28, being the southeasterly corner of said second tract as conveyed to Donald Dean, being the southwesterly corner of a tract as conveyed to Bolton Properties Limited and recorded in Official Record Book 123, Page 439;

thence with the north line of said Southwest Quarter of the Southeast Quarter of Section 28, being the southerly line of said tract as conveyed to Bolton Properties Limited, South 87 degrees 14 minutes 5 seconds East a distance of 329.81 feet to a point in Griffith Road (T-8, right-of-way 60 feet wide), being in the north line of said Southwest Quarter of the Southeast Quarter of Section 28, being in the southerly line of said tract as conveyed to Bolton Properties Limited, being the northwesterly corner of a tract as conveyed to Andrew Martin and recorded in Official Record Book 21, Page 631, passing an iron pin set at a distance of 299.64 feet;

thence leaving the north line of said Southwest Quarter of the Southeast Quarter of Section 28 and with the centerline of said Griffith Road, being the westerly line of said tract as conveyed to Andrew Martin and continuing with the westerly lines of tracts as conveyed to Staci L. James, Trustee and recorded in Official Record Book 642, Page 814 and a tract as conveyed to Brian Lapp and recorded in Official Record Book 650, Page 737 for the next 15 calls:

- 1. South 30 degrees 26 minutes 1 seconds East a distance of 67.34 feet to a point; thence
- 2. South 19 degrees 48 minutes 35 seconds East a distance of 83.21 feet to a point; thence
- 3. South 15 degrees 22 minutes 50 seconds East a distance of 275.26 feet to a point; thence
- 4. South 13 degrees 48 minutes 35 seconds East a distance of 188.83 feet to a point; thence
- 5. South 8 degrees 23 minutes 13 seconds East a distance of 65.20 feet to a point; thence
- 6. South 10 degrees 4 minutes 37 seconds East a distance of 30.50 feet to a point; thence

- 7. South 25 degrees 30 minutes 11 seconds West a distance of 43.43 feet to a point; thence
- 8. South 47 degrees 44 minutes 48 seconds West a distance of 68.02 feet to a point; thence
- 9. South 53 degrees 56 minutes 43 seconds West a distance of 145.47 feet to a point; thence
- 10. South 44 degrees 44 minutes 19 seconds West a distance of 119.31 feet to a point; thence
- 11. South 36 degrees 54 minutes 3 seconds West a distance of 103.39 feet to a point; thence
- 12. South 37 degrees 28 minutes 17 seconds West a distance of 28.39 feet to a point; thence
- 13. South 23 degrees 49 minutes 54 seconds West a distance of 89.84 feet to a point; thence
- 14. South 18 degrees 41 minutes 31 seconds West a distance of 149.53 feet to a point; thence
- 15. South 12 degrees 1 minutes 49 seconds West a distance of 35.09 feet to a point, being in the south line of said Southwest Quarter of the Southeast Quarter of Section 28, being in the south line of said Section 28, being the southwesterly corner of said tract as conveyed to Brian Lapp and recorded in Official Record Book 650, Page 737, being the northeasterly corner of a tract as conveyed to Roman and Nancy Lapp and recorded in Official Record Book 567, Page 412 and Brian and Cora Lapp and recorded in Official Record Book 567, Page 415;

thence leaving the centerline of said Griffith Road, being the south line of said Southwest Quarter of the Southeast Quarter of Section 28, being the south line of said Section 28, being the north line of said tract as conveyed to Roman and Nancy Lapp, and Brian and Cora Lapp, North 86 degrees 53 minutes 18 seconds West a distance of 154.75 feet to an iron pin set, being the southwest corner of said Southwest Quarter of the Southeast Quarter of Section 28, being the southeast corner of said South Half of the Southwest Quarter of Section 28, being in the south line of said Section 28, being in the northerly line of said tract as conveyed to Roman and Nancy Lapp, and Brian and Cora Lapp, passing an iron pin set at a distance of 23.76 feet;

thence with the south line of said South Half of the Southwest Quarter of Section 28, being the south line of said Section 28, being the northerly line of said tract as conveyed to Roman and Nancy Lapp, and Brian and Cora Lapp, North 86 degrees 23 minutes 47 seconds West a distance of 1344.08 feet to an iron pin set, being in the south line of said South Half of the Southwest Quarter of Section 28, being in the south line of said Section 28, being the southeasterly corner of a second tract as conveyed to Roman and Nancy Lapp and recorded in Official Record Book 567, Page 412 and Brian and Cora Lapp and recorded in Official Record Book 567, Page 415;

thence leaving the south line of said of said South Half of the Southwest Quarter of Section 28, being the south line of said Section 28 and with the easterly line of said second tract as conveyed to Roman and Nancy Lapp, and Brian and Cora Lapp, North 4 degrees 0 minutes 55 seconds East a distance of 821.71 feet to a 1-1/4" outside diameter steel pipe found, being the northeasterly corner of said second tract as conveyed to Roman and Nancy Lapp, and Brian and Cora Lapp;

thence with the northerly line of said second tract as conveyed to Roman and Nancy Lapp, and Brian and Cora Lapp, North 87 degrees 39 minutes 25 seconds West a distance of 1349.14 feet to an iron pin set, being in the west line of said South Half of the Southwest Quarter of Section 28, being in the east line of said Southeast Quarter of the Southeast Quarter of Section 29, being in the west line of said Section 28, being in the east line of said Section 29, being the northwesterly corner of said second tract as conveyed to Roman and Nancy Lapp, and Brian and Cora Lapp;

thence with the west line of said South Half of the Southwest Quarter of Section 28, being the east line of said Southeast Quarter of the Southeast Quarter of Section 29, being the west line of said Section 28, being the east line of said Section 29, being the westerly line of said second tract

as conveyed to Roman and Nancy Lapp, and Brian and Cora Lapp, South 3 degrees 37 minutes 14 seconds West a distance of 800.00 feet to an iron pin set, being the southwest corner of said South Half of the Southwest Quarter of Section 28, being the southeast corner of said Southeast Quarter of the Southeast Quarter of Section 29, being the northeast corner of said Northeast Quarter of the Northeast Quarter of Section 32, being the southwest corner of said Section 28, being the southeast corner of said Section 32, being the southwesterly corner of said Section 32, being the southwesterly corner of said second tract as conveyed to Roman and Nancy Lapp, and Brian and Cora Lapp, being the northwesterly corner of said first tract as conveyed to Roman and Nancy Lapp, and Brian and Cora Lapp;

thence leaving the southwest corner of said Section 28 and the southeast corner of said Section 29 and the northeast corner of said Section 32 and with the east line of said Northeast Quarter of the Northeast Quarter of Section 32, being the east line of said Section 32, being the westerly line of said first tract as conveyed to Roman and Nancy Lapp, and Brian and Cora Lapp, South 3 degrees 31 minutes 44 seconds West a distance of 1310.91 feet to an iron pin set, being the southeast corner of said Northeast Quarter of the Northeast Quarter of Section 32, being in the east line of said Section 32, being in the westerly line of said first tract as conveyed to Roman and Nancy Lapp, and Brian and Cora Lapp, being the northeasterly corner of a tract as conveyed to Donald Trimmer, ETAL and recorded in Official Record Book 410, Page 978;

thence leaving the east line of said Section 32 and with the south line of said Northeast Quarter of the Northeast Quarter of Section 32, being the northerly line of said tract as conveyed to Donald Trimmer, ETAL, North 87 degrees 14 minutes 18 seconds West a distance of 1333.58 feet to an iron pin set, being the southwest corner of said Northeast Quarter of the Northeast Quarter of Section 32, being the northwesterly corner of said tract as conveyed to Donald Trimmer, ETAL, being the southeasterly corner of a second tract as conveyed to Donald Trimmer, ETAL and recorded in Official Record Book 410, Page 978;

thence with the west line of said Northeast Quarter of the Northeast Quarter of Section 32, being the easterly line of said second tract as conveyed to Donald Trimmer, ETAL, North 3 degrees 25 minutes 2 seconds East a distance of 1330.89 feet to an iron pin set, being the northwest corner of said Northeast Quarter of the Northeast Quarter of Section 32, being the southwest corner of said Southeast Quarter of the Southeast Quarter of Section 29, being in the north line of said Section 32, being in the south line of said Section 29, being the northeasterly corner of said second tract as conveyed to Donald Trimmer, ETAL, being the southeasterly corner of a tract as conveyed to Bolton Properties Limited and recorded in Official Record Book 123, Page 439;

thence leaving the north line of said Section 32 and the south line of said Section 29 and with the west line of said Southeast Quarter of the Southeast Quarter of Section 29, being the easterly line of said tract as conveyed to Bolton Properties Limited, North 3 degrees 39 minutes 18 seconds East a distance of 1324.47 feet to an iron pin set, being the northwest corner of said Southeast Quarter of the Southeast Quarter of Section 29, being the northeasterly corner of said tract as conveyed to Bolton Properties Limited, being the southwesterly corner of said first tract as conveyed to Donald Dean and recorded in Official Record Book 403, Page 354;

thence with the north line of said Southeast Quarter of the Southeast Quarter of Section 29, being the southerly line of said tract as conveyed to Donald Dean, South 85 degrees 31 minutes 55 seconds East a distance of 1335.40 feet to the **Point of Beginning** and containing 147.650 acres more or less, being 55.237 acres more or less in the South Half of the Southwest Quarter of Section 28, being 11.630 acres more or less in the Southwest Quarter of the Southeast Quarter of Section 28, being 40.475 acres more or less in the Northeast Quarter of the Northeast Quarter of Section 32 and being 40.308 acres more or less in the Southeast Quarter of the Southeast Quarter of Section 29 and subject to the right-of-way of Griffith Road (T-8, right-of-way 60 feet wide), restrictions, reservations, zoning and easements of record.

All iron pins set are 5/8" steel rebar, 30 inches in length with a 1-1/4" diameter blue plastic cap

stamped "Kinnison PS 8231".

All Deed Volumes and Official Record Books are referenced to the Hocking County Recorder's Office.

Bearings are based upon the South 86 degrees 37 minutes 56 seconds East line (NAD-83, Ohio South) of the north line of the South Half of the Southwest Quarter of Section 28, Washington Township. All other bearings are from angles and distances as measured in the field and tied by GPS to the ODOT CORS stations.

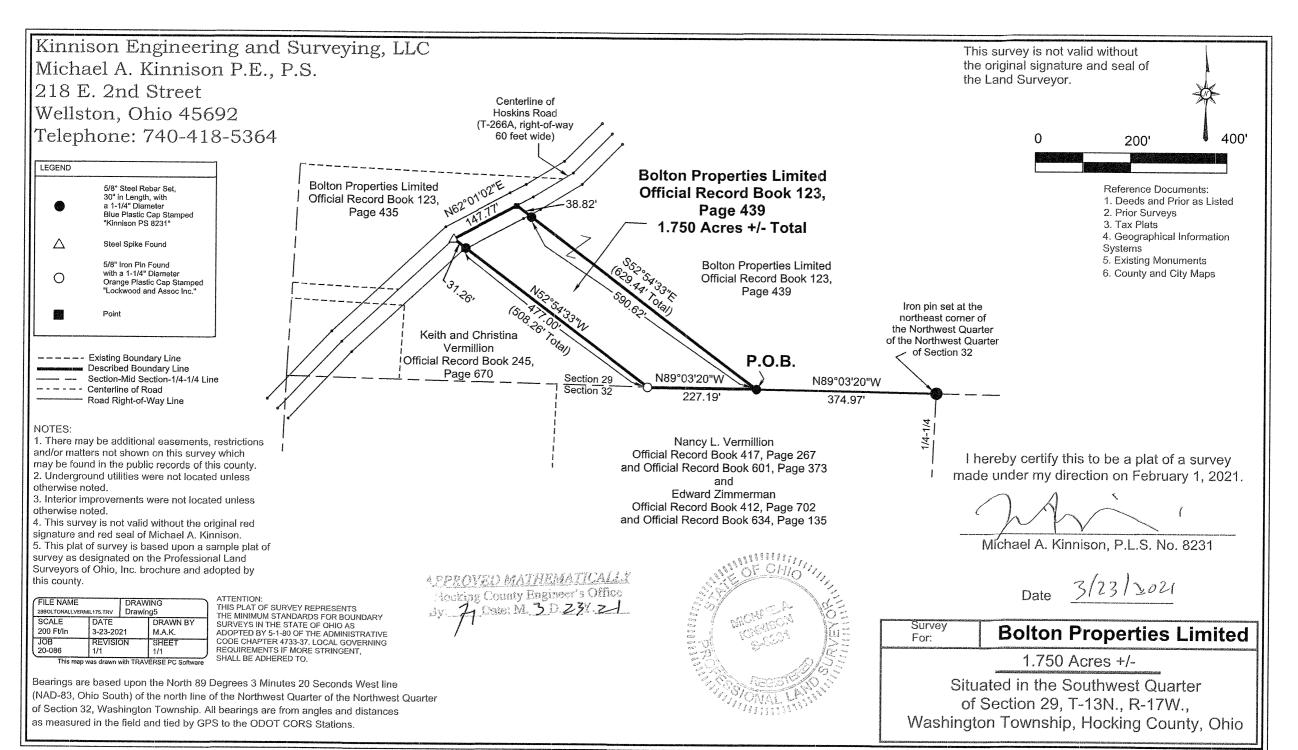
A survey of this property was completed on February 8, 2021 under the supervision of Michael A. Kinnison, Engineer and Surveyor, 218 E. 2<sup>nd</sup> Street, Wellston, Ohio. Registered Surveyor Number 8231.

APPROYED MAINEMAIRCALLY
Hocking County Engineer's Office
By: Jy Outo: M. 3.D. (O: 202)



Michael A. Kinnison, P.L.S. No. 8231

Date



# Survey for Bolton Properties Limited 1.750 Acres more or less

Situated in the State of Ohio, County of Hocking, Township of Washington, being in the Southwest Quarter of Section 29, Township 13N., Range 17W. and being a part of the original tracts as transferred to Bolton Properties Limited and recorded in Official Record Book 123, Page 439 and being bounded and described as follows:

Beginning at an iron pin set at the northeast corner of the Northwest Quarter of the Northwest Quarter of Section 32, Washington Township, being in the south line of said Section 29, being the northeasterly corner of a tract as conveyed to Nancy L. Vermillion and recorded in Official Record Book 417, Page 267 and Official Record Book 601, Page 373 and Edward Zimmerman and recorded in Official Record Book 412, Page 702 and Official Record Book 634, Page 135;

thence with the north line of said Northwest Quarter of the Northwest Quarter of Section 32, being the south line of said Section 29, being the northerly line of said tract as conveyed to Nancy L. Vermillion and Edward Zimmerman, North 89 degrees 3 minutes 20 seconds West a distance of 374.97 feet to an iron pin set, being in the north line of said Northwest Quarter of the Northwest Quarter of Section 32, being in the south line of said Section 29, being in the northerly line of said tract as conveyed to Nancy L. Vermillion and Edward Zimmerman and being the principle **Point of Beginning** of this survey;

thence with the north line of said Northwest Quarter of the Northwest Quarter of Section 32, being the south line of said Section 29, being the northerly line of said tract as conveyed to Nancy L. Vermillion and Edward Zimmerman, North 89 degrees 3 minutes 20 seconds West a distance of 227.19 feet to a 5/8" iron pin found with a 1-1/4" diameter orange cap stamped "Lockwood and Assoc Inc.", being in the north line of said Northwest Quarter of the Northwest Quarter of Section 32, being in the south line of said Section 29, being in the northerly line of said tract as conveyed to Nancy L. Vermillion and Edward Zimmerman, being the southeasterly corner of a tract as conveyed to Keith and Christina Vermillion and recorded in Official Record Book 245, Page 670;

thence leaving the north line of said Northwest Quarter of the Northwest Quarter of Section 32 and the south line of said Section 29 and with the northerly line of said tract as conveyed to Keith and Christina Vermillion, North 52 degrees 54 minutes 33 seconds West a distance of 508.26 feet to a steel spike found in the centerline of Hoskins Road (T-266A, right-of-way 60 feet wide), being the northwesterly corner of said tract as conveyed to Keith and Christina Vermillion, being in the easterly line of a tract as conveyed to Bolton Properties Limited and recorded in Official Record Book 123, Page 435;

thence with the centerline of said Hoskins Road, being the easterly line of said tract as conveyed to Bolton Properties Limited and recorded in Official Record Book 123, Page 435, North 62 degrees 1 minutes 2 seconds East a distance of 147.77 feet to a point;

thence leaving the centerline of said Hoskins Road and with a division line through said tracts that this survey is a part, South 52 degrees 54 minutes 33 seconds East a distance of 629.44 feet to the **Point of Beginning** and containing 1.750 acres more or less, passing an iron pin set at a distance of 38.82 feet and being and subject to the right-of way (60 feet wide) of Hoskins Road (T-266A), restrictions, reservations, zoning and easements of record.

All iron pins set are 5/8" steel rebar, 30 inches in length with a 1-1/4" diameter blue plastic cap stamped "Kinnison PS 8231".

All Deed Volumes and Official Record Books are referenced to the Hocking County Recorder's Office.

Bearings are based upon the North 89 degrees 3 minutes 20 seconds West line (NAD-83, Ohio South) of the north line of the Northwest Quarter of the Northwest Quarter of Section 32, Washington Township. All other bearings are from angles and distances as measured in the field and tied by GPS to the ODOT CORS stations.

A survey of this property was completed on February 1, 2021 under the supervision of Michael A. Kinnison, Engineer and Surveyor, 218 E. 2<sup>nd</sup> Street, Wellston, Ohio. Registered Surveyor Number 8231.

APPROVED MATHEMATICALLA Hocking County Engineer's Office By: Cate: M. 3. D. 2. 37. 24

MICHAELA KANNISON S-5231 WESTER STEED TO THE STEED TO THE

Michael A. Kinnison, P.L.S. No. 8231

Date