
BENTON 26 N/2Pt.

SECTION 26-T,11-R18

Scole 1"=200"

STATE FOREST LAND SURVEYS (DIVISION OF FORESTRY) HOCKING COUNTY ENGINEERS OFFICE



DESCRIPTION OF SURVEY FOR MR. & MRS. VERL HOUSE

Being a part of a tract of land last transferred in Vol. 138, Pg. 49, Hocking Co. Deed Records, situated in the SW4 of the NW4 of Sec. 26, Benton Twp., T-11N, R-18W, Hocking Co., Ohio, and being more particularly described as follows:

Beginning at a stone monument found on the NW corner of said SW^{1}_{4} of the NW of Sec. 26;

Thence, S 83° 57' 03" E a distance of 1310.14 ft. to an iron pin set on the NE corner of said SW4 of the NW4;

Thence, with the east line of said quarter-quarter section, S 7° 50' 45" W, passing an iron pin set at 380.02 ft., going a total distance of 405.02 ft. to a point in the center of St. Rt. No. 56;

Thence with the center of said state route the following twelve (12) courses:

- S 77^o 58' 38" W a distance of 150.06 ft. to a point;
- 2) S 76° 50' 32" W a distance of 148.62 ft. to a point;
- 3) S 87° 58' 27" W a distance of 130.30 ft. to a point;
- 4) N 78° 18' 39" W a distance of 123.40 ft. to a point;
- 5) N 67° 57' 00" W a distance of 182.13 ft. to a point;
- 6) N 57° 53' 31" W a distance of 75.27 ft. to a point;
- 7) N 50 $^{\circ}$ 18' 57" W a distance of 120.51 ft. to a point;
- 8) N 37⁰ 55' 58" W a distance of 114.93 ft. to a point;
- 9) N 34^o 07' 26" W a distance of 130.70 ft. to a point;
- 10) N 42° 44' 47" W a distance of 60.31 ft. to a point;
- 11) N 56^o 06' 44" W a distance of 153.59 ft. to a point;
- 12) N 73° 02' 28" W a distance of 77.10 ft. to a point on the west line of Sec. 26;

 Thence, with said west line, N 7° 45' 34" E a distance of 47.82 ft. to the place of beginning, containing 11.0347 acres, more or less, and being subject to the right-of-way of St. Rt. No. 56 and all valid easements.

Cited bearings are based on the west line of Sec. 26 as running N 7° 45' 34" E. All iron pins described as being set are 5/8" X 30" with an attached plastic identification cap.

The above description is the result of an actual survey made by Michael P. Berry, Ohio Registered Surveyor No. 6803, on October 19, 1988.

Approved - Mathematically
Hashing County Engineer's office
By 14 CK Date 10-25-88

Michael P. Berry

#6803

DESCRIPTION OF 0.8701 ACRE YRACT

Being a part of the tract of land described in Vol. 185, Pg. 101, situated in the SW 1/4 of the NE 1/4 of Sec. 26, Benton Twp., T-11N, R-18W, Hocking Co., Ohio, and being more particularly described as follows:

Beginning at a point on the NW corner of the 3.266 Ac. tract described in O. R. Vol. 258, Pg. 178;

Thence, with the west line of said 3.266 Ac. tract, S 0 degrees 00' 05" W, passing a 5/8" iron pin found at 30.07 ft. and an iron pin set at 192.85 ft., going a total distance of 212.85 ft. to a point in the center of St. Rt. 56;

Thence, with the centerline of said St. Rt. 56 the following two courses:

- 1) N 62 degrees 30' 10" W a distance of 100.00 ft. to a point;
- 2) N 64 degrees 06' 25" W a distance of 126.34 ft. to a point;

Thence, leaving St. Rt. 56 and with a new line, N 4 degrees 30' 09" W, passing iron pins set at 25.21 ft. and 122.13 ft., going a total distance of 136.93 ft. to a point on the face of a rock cliff;

Thence with said rock face the following three (3) courses:

- 1) N 84 degrees 50' 27" E a distance of 105.09 ft. to a point, said point being referenced by an iron pin set which bears S 5 degrees 23' 46" W a distance of 1.50 ft.;
 - 2) S 66 degrees 45' 36" E a distance of 32.93 ft. to a point;
- 3) S 74 degrees 39' 11" E a distance of 81.08 ft. to the place of beginning, containing 0.8701 acre, more or less, and being subject to the right-of-way of St. Rt. 56 and all valid easements.

Cited bearings are based on the bearing system of the 3.266 Ac. tract described in O. R. Vol. 258, Pg. 178.

All iron pins described as being set are 5/8" X 30" with a 1 1/4" I.D. cap stamped "M.P.B. S-6803".

The above description is the result of an actual survey made by Michael P. Berry, Ohio Registered Surveyor No. 6803, on November 9, 2004.

Approved - Mathematically Hocking County Engineer's Office

BY WIS DATE 11-17.09

CONDITIONAL APPROVAL/ TRANSFER Not to be used as separate building site or transferred as an independent parcel in the future without Planning Commission and/or Health Department approval

Michael P. Berry

#6803

BENTON 26 1.6942Ac.

BEING A PART OF FRAC. LOT NO. 5 OF SEC. 26, BENTON TWP., T-IM, R-18W, MOCKENG CO., ONIO MOVE: CLOSED BEARINGS ARE BASED ON A PREVIOUS SURJEY AND ARE FOR THE

DETERMENTATION OF MIGHES ONLY.

DEFERENCES:

COUNTY TAX PLATS SURVEYS OF RECORD 1880 PLAT RECORDS DEEDS (AS NOTES)

564°20'48"E

28.33

SCALE: 1"=100'

0 = /2" xxx PIS(5) W XD CAP

= JEON PIN (FD.)

NUZI° 12:37"EZ

156.02

522°45'01" W 122.77

> (358°)7'21"E 144.25

> > 5-14°38')9"W

588°54'13"W

A9.31'

516°23'17"E

365.34

56.22'

入()5°58'28'E-140.94

V. EM. HOUSE

VOL. 138,96.69

7 3

213

J(20°03'20"E-

273.56

1.6942 Ac. (PT. OF VOL.

138, 56.69)

72.00 -

08'15"

SW COR. OF FRAC. LOT 10.5 OF SEC. 26,

BENTON TWP.

A. BOCZOVADIE

290.91

VOL. 110, 96.17-5 VOL. 183, 56. 543

1684.

YOL. 187, 96.626

Approved - Mathematically Hasking County Engineer's office By K-CK Date 6-17-92

* CONDITIONAL APPROVAL/TRANSFER-Not to be used as separate building site or transferred as an independent parcel in the future without Planning Commission and/or health Bapt, approval.

BLAY PREPARED FROM SURVEY

MASS JUNE 15, 1992, BY:



DESCRIPTION OF SURVEY FOR DR, & MRS, VERL HOUSE

Being a part of a tract of land last transferred in Vol. 138, Pg. 69, Hocking Co. Deed Records, situated in Frac. Lot No. 5 of Sec. 26, Benton Twp., T-11N, R-18W, Hocking Co., Ohio, and being more particularly described as follows:

Beginning at an iron pin found at the intersection of the centerline of Twp. Rd. No. 265 with the south line of said Frac. Lot No. 5, said pin being referenced by an iron pin set on the SW corner of said Frac. Lot which bears N 84^o 08' 15" W a distance of 382.03 ft.:

Thence with the center of said Twp. Rd. 265 the following three (3) courses:

- 1) N 20° 03' 20" E a distance of 273.56 ft. to a point;
- 2) N 15° 58° 28" E a distance of 140.94 ft. to a point;
- 3) N 21° 12' 37" E a distance of 156.02 ft. to a point;

Thence, leaving said township road and with a new line, S 64° 20' 48" E, passing an iron pin set at 9.00 ft., going a total distance of 28.33 ft. to a point in the center of an existing creek;

Thence with the meanderings of the centerline of said creek the following five (5) courses:

- 1) S 22° 45' 01" W a distance of 122,77 ft. to a point;
- 2) S 58° 17' 21" E a distance of 144,25 ft, to a point;
- 3) S 74⁰ 38' 19" W a distance of 56.22 ft. to a point;
- 4) S 88° 54' 13" W a distance of 49.31 ft. to a point;
- 5) S 16° 23 to 17 E a distance of 365.34 ft. to a point on the south line of said Frac. Lot No. 5;

Thence, with said south line, N 84° 08' 15" W, passing an iron pin set at 72.00 ft., going a total distance of 290.91 ft. to the place of beginning, containing 1.6942 acres, more or less, and being subject to the right-of-way of Twp. Rd. No. 265 and all valid easements.

Cited bearings are based on a previous survey and are for the determination of angles only.

All iron pins described as being set are $1/2^{\text{H}}$ X 30" with an attached plastic identification cap.

The above description is the result of an actual survey made by Michael P. Berry, Ohio Registered Surveyor No. 6803, from August 20 to September 14, 1991.

Approved - Mathematically +
Hocking County Engineer's office
By LL Date 6-17-9 Z

Michael P. Berry

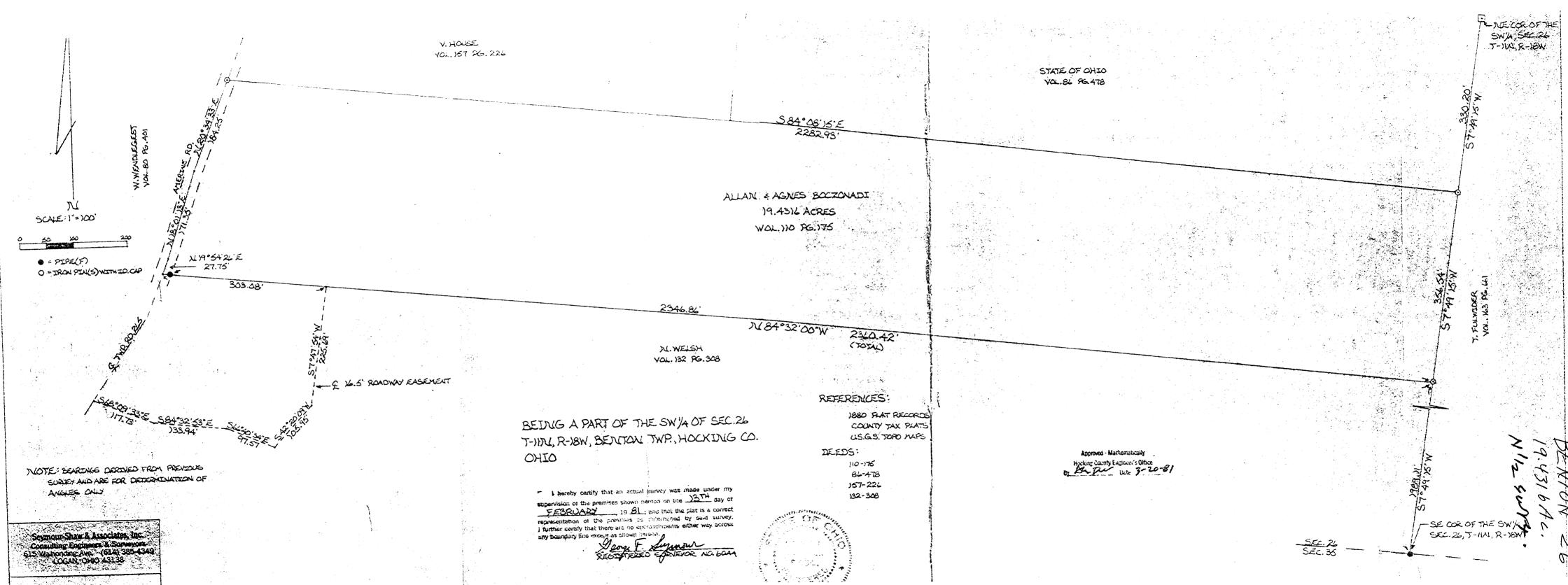
6803

**CONDITIONAL APPROVAL/TRANSFER-Not to be used as separate building site or transferred as an independent parcel in the future without Planning Commission and/or

health Dept. approval.

THIS PAGE LEFT BLANK

INTENTIONALLY



Seymour-Shaw & Associates, Inc.

the second of the second of

Consulting Engineers & Surveyors

WILLIAM R. SHAW, P.E., P.S. GEORGE F. SEYMOUR, P.S.

PHONE 614 - 385-4349 615 WALHONDING AVE. LOGAN, OHIO 43138

rescription of Survey of the Allan & Agnes Boczonadi
Tract in Section 26

Being a part of the southwest quarter of Section 26, T11N, R18W, Benton Township, Hocking County, State of Ohio, and more particularly described as follows:

Beginning at a 5/8" iron pin with a 2" aluminum identification cap set on the east line of the southwest quarter of Section 26, T11N, R18W, from which an iron pipefound on the southeast corner of said southwest quarter bears South 7° 49' 15" West a distance of 1989.11 feet;

Thence leaving the east line of said southwest quarter, North 84° 32° West, passing through an iron pipefound at 2346.86 feet, going a total distance of 2360.42 feet to a point in the center of Township Road 265;

Thence with the center of said road, the following three courses: (1)North 19° 54' 26" East a distance of 27.75 feet to a point, (2)North 18° 01' 13" East a distance of 171.35 feet to a point, and (3)North 20° 34' 33" East a distance of 184.25 feet to a 5/8" iron pin with a 2" aluminum identification cap set:

Thence leaving the center of said road, South 84° 08' 15" East a distance of 2282.93 feet to a 5/8" iron pin set on the east line of the southwest quarter of said section;

Thence with the east line of said southwest quarter, South 7° 49° 15" West a distance of 356.54 feet to the place of beginning, containing 19.4316 acres, more or less, subject to the right of way of Township Road 265.

The above described tract was surveyed by George F. Seymour, Ohio Registered Surveyor No. 6044, February 13, 1981.

The bearings used in the above described tract were taken from a previous survey and are for the determination of angles only.

Sleoy V. Lezman

Seymour-Shaw & Associates, Inc.

요요. TT : 이 사람이 아무리 아무리 아무리는 하는 이 소프린이 아이들은 사람들이 아니는 사람들이 되었습니다. 그는 사람들은 바람들은 사용을 보면 사용하는 것이 나온다.

——— Consulting Engineers & Surveyors -

WILLIAM R. SHAW, P.E., P.S. GEORGE F. SEYMOUR, P.S.

PHONE 614 - 385-4349 615 WALHONDING AVE. LOGAN, OHIO 43138

Description of survey of the Centerline of the 16.5 foot wide Easement for ingress and egress to the Allen & Agnes Boczonadi Tract

Beginning at a point on the south line of the 19.4316 acre tract from which the southwest corner of said tract bears North 84° 32' West a distance of 303.08 feet;

Thence South 7° 47' 54" West a distance of 225.69 feet to a point;

Thence South 42° 20' 09" West a distance of 105.95 feet to a point,

Thence North 66° 40' 34" West a distance of 97.57 feet to a point,

Thence North 84° 32' 53" West a distance of 133.94 feet to a point;

Thence North 68° 09' 33" West a distance of 117.73 feet to a point in the center of Township Road 265.

Approved - Mathematically

Hocking County Engineer's Office

By Per Pur Date 3-20-8/

Benton Twp. 0,3864 Ac. 0.0803 Ac BETHE A PART OF THE SWIP OF THE MELA 07 55. 26, B3-100 TWA, T-IW, 12-18W, NOCKERS CO., 0120 عال دو سعود عالمعدد على حود المال المعدد عدم حداد المعدد ا へいらいこうの人 3,266 A. HEACT DECKERSD IN UR VOL. 278 RS. 178 WE GE OF THE SWILL OF THE NEW OF THE. 26, THU, R-18W M. SO COCOS C. BAKE KUKLER, ET.AL. VOL. 125, RE. 101, O.R. 127, R. 179 LLE (0)E. 3.266 A. 42ACT OR. 167, Ro. 574 08.258, 85.178 £90'00 00 E 28,8.18 557°AB'37 110.60 0,0803 A 09,256,6.70 O-08.42. 入(62,30,10) 100.00 C. BAKER-KULLER VOL. 185,56,101 O.R. 167, R. 574, O.R. 127, FILE SLATS COW BY 0- Sie DESCO (AS NOTED) Approved - Mathematically Hocking County Engineer's Office DATE 8-2-04 CONDITIONAL APPROVAL/ TRANSFER Not to be used as separate building site or transferred as an independent parcel in the future without Planning Commission and/or Health Department approval = 5/0" son son (D) ARE WILL MIQ = R/Q 3845 (FD. = 5/3/x30 500 500 (C5) U MICHAEL®. DISTATES TAIR 1/2" SOCOP STANTED eerry MUY IC, BONA, BY: MPB5-6833 5-5803 C POINTENS, かんりょうとう SCP3.C0736 0,620 SUPTREE のりをははび、のしょしと

DESCRIPTION OF 0.3864 ACRE TRACT

Being a part of the tract of land described in Vol. 185, Pg. 101, situated in the SW 1/4 of the NE 1/4 of Sec. 26, Benton Twp., T-11N, R-18W, Hocking Co., Ohio, and being more particularly described as follows:

Beginning at a point on the NW corner of the 3.266 Ac. tract described in O. R. Vol. 258, Pg. 178;

Thence, with the west line of said 3.266 Ac. tract, S 0 degrees 00' 05" W, passing a 5/8" iron pin found at 30.00 ft., going a total distance of 212.85 ft. to a railroad spike found in the center of St. Rt. 56;

Thence, with the centerline of said state route, N 62 degrees 30' 10" W a distance of 100.00 ft. to a point;

Thence with new lines the following two (2) courses:

- 1) N 0 degrees 00' 00" E, passing iron pins set at 20.00 ft. and 136.68 ft., going a total distance of 166.68 ft. to a point;
- 2) N 90 degrees 00' 00" E a distance of 88.71 ft. to the place of beginning, containing 0.3864 acre, more or less, and being subject to the right-of-way of St. Rt. 56 and all valid easements.

Cited bearings are based on the bearing system of the 3.266 Ac. tract described in O. R. Vol. 258, Pg. 178.

All iron pins described as being set are 5/8" X 30" with a 1 1/4" I.D. cap stamped "M.P.B. S-6803".

The above description is the result of an actual survey made by Michael P. Berry, Ohio Registered Surveyor No. 6803, on July 16, 2004.

CONDITIONAL APPROVAL/ TRANSFER Not to be used as separate building site or transferred as an independent parcel in the future without Planning Commission and/or Health Department approval

Michael P. Berry

#6803

18.10-0A

Approved - Mathematically Hocking County Engineer's Office

BY FN DATE 8-10-04

DESCRIPTION OF 0.0803 ACRE TRACT

Being a part of the tract of land described in O. R. Vol. 258, Pg. 178, situated in the SW 1/4 of the NE 1/4 of Sec. 26, Benton Twp., T-11N, R-18W, Hocking Co., Ohio, and more particularly described as follows:

Beginning at an iron pin set on the NE corner of the 3.266 Ac. tract described in O. R. Vol. 258, Pg. 178, said pin being within the right-of-way of St. Rt. 374 and being referenced by the NE corner of said SW 1/4 of the NE 1/4 which bears N 0 degrees 00' 05" E a distance of 557.81 ft.;

Thence, with the east line of said SW 1/4 of the NE 1/4, S 0 degrees 00' 05" W a distance of 33.53 ft. to a point in the center of St. Rt. 374;

Thence, with the centerline of said state route, S 32 degrees 11' 23" W a distance of 30.00 ft. to a point;

Thence, with a new line, N 57 degrees 48' 37" W, passing an iron pin set at 17.00 ft. going a total distance of 110.60 ft. to an iron pin set on the north line of said SW 1/4 of the NE 1/4;

Thence, with said north line, N 90 degrees 00' 00" E a distance of 109.58 ft. to the place of beginning, containing 0.0803 acre, more or less, and being subject to the right-of-way of St. Rt. 374 and all valid easements.

All iron pins described as being set are 5/8" X 30" with a 1 1/4" I.D. cap stamped "M.P.B. S-6803".

Cited bearings are based on the bearing system of the 3.266 Ac. tract described in O. R. Vol. 258, Pg. 178.

The above description is the result of an actual survey made by Michael P. Berry, Ohio Registered Surveyor No. 6803, on July 16, 2004.

CONDITIONAL APPROVAL/ TRANSFER Not to be used as separate building site or transferred as an independent parcel in the future without Planning Commission and/or Health Department approval

Approved - Mathematically Hocking County Engineer's Office

BY FN DATE 8-10-04

Michael P. Berry

#6803

Seymour-Shaw & Associates, Inc.

	— Consulting Engineers & Surveyors —	A A STATE OF THE S
WILLIAM R. SHAW, P.E. GEORGE F. SEYMOUR, P.S.	PHONE 614 - 385-4349	615 WALHONDING AVE. LOGAN, OHIO 43138
BEING A PART OF THE	SOUTHWEST QUARTER OF THE MORTHEAST	STATE CONCRETE MONUMENT AT THE ME CORNER OF THE
	T-11-N , R-18-W , BENTON TOWNShip,	Swild OF THE NEW Sec. 26, BENTON TWO
Socking County, OF	128-34T	Swi4 of the Nei4 Sec. 26, Benton Two
Gayle D. Boyle N. 200 20 05 E 212.85	3.2660 ACRES	0- IRON PIN 0- RAIL ROAD SPIN
Approved - Mathematically Hocking County Engineer's Office By Hun W. Date 7-7-79	N 635 87 8 5 7 7 8 8 8 8 8 8 8 8 8 8 8 8 8 8	S00'00'05"W 42 STRTE OF OHIS 105-158
,	et an eclus' survey was made under my	

Thereby certify that an actual survey was made under my supervision of the premises shown hereon on the 20m day of 19.79; and that the plot is a correct representation of the premises as alternated by said survey. I further certify that there are no encreachments either way across any boundary line except as shown hereon.

SUBLIVISION REGULATIONS WAIVED

BY: L. Gestnen DATE 7-9-79 BY: Au

Seymour-Shaw & Associates, Inc.

Consulting Engineers & Surveyors

WILLIAM R. SHAW, P.E. GEORGE F. SEYMOUR, P.S.

PHONE 614 - 385-4349 615 WALHONDING AVE. LOGAN, OHIO 43138

Description of Survey for Gayle Boyle

Being a part of the northeast quarter of Section 26, TllN, R18W, Benton Township, Hocking County, State of Ohio, and more particularly described as follows:

Beginning at a 5/8" iron pin set on the east line of the southwest quarter of the northeast quarter of Section 26, TllN, R18W, from which a concrete monument found marking the northeast corner of the southwest quarter of the northeast quarter bears North 0° 00' 05" East a distance of 557.81 feet;

Thence with the east line of the southwest quarter of the northeast quarter, South 0° 00' 05" West a distance of 429.29 feet to a railroad spike set in the center of State Route 56;

Thence leaving the east line of said quarter quarter section and with the center of said road, North 63° 57' 56" West a distance of 493.13 feet to a railroad spike;

Thence leaving the center of said road, North 0° 00' 05" East, passing through a 5/8" iron pin set at 182.85 feet, going a total distance of 212.85 feet to a point;

Thence East a distance of 443.09 feet to the place of beginning, containing 3.266 acres, more or less, subject to the right of way of State Route 56 and State Route 374 and all easements of record.

The above described tract was surveyed by George F. Seymour, Ohio Registered Surveyor No. 6044, June 28, 1979.

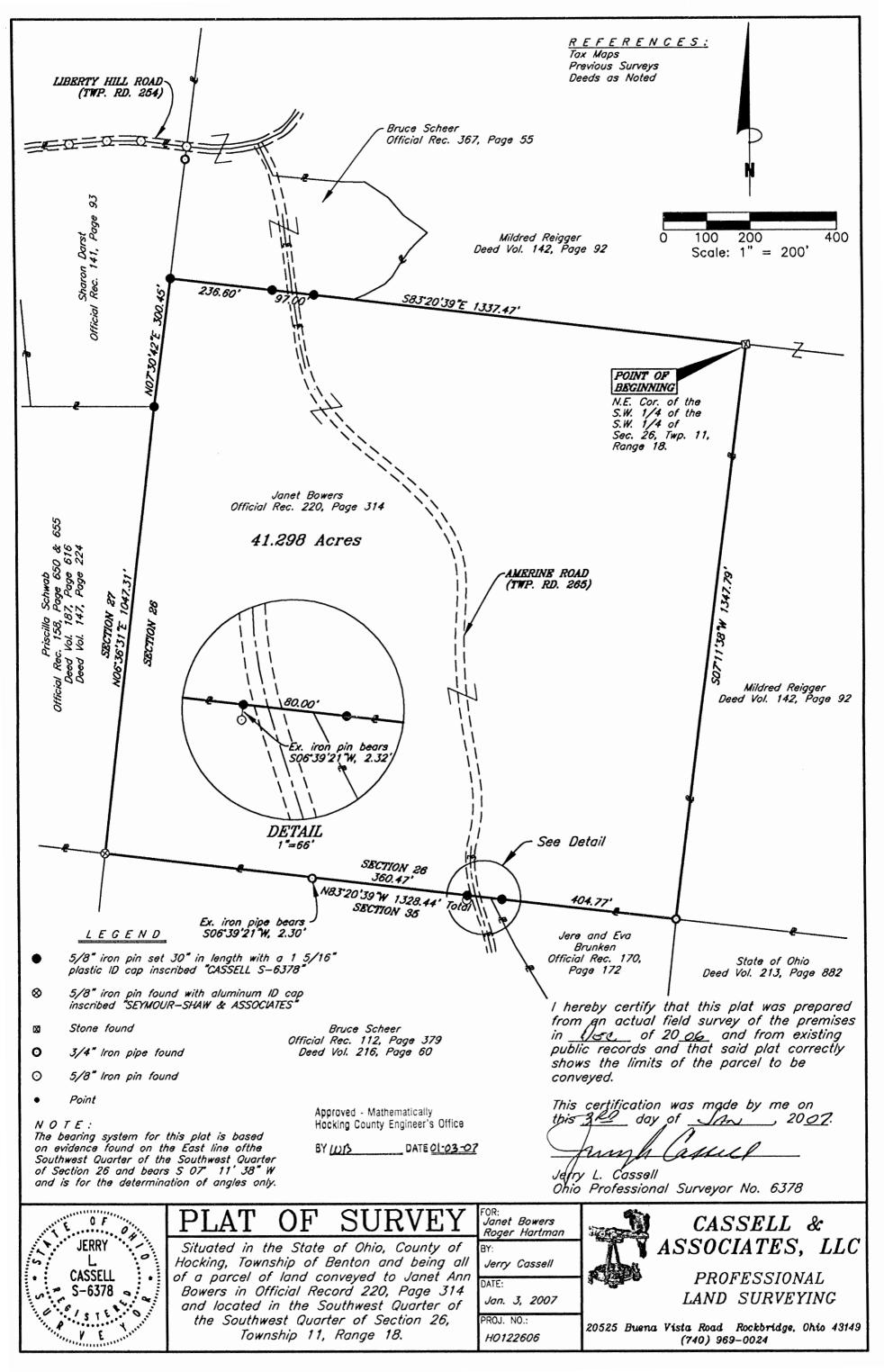
Approved - Mathematically

Hocking County Engineer's Office By An DZ Date 7-9-79

SUBDIVISION REGULATIONS WAIVED

BY L. Gerstuer DATE 7-9-79

By: Aca



DESCRIPTION OF A 41.298 ACRE PARCEL

Situated in the State of Ohio, County of Hocking, Township of Benton and being all of a parcel of land conveyed to Janet Bowers (hereinafter referred to as "Grantor") in Official Record 220, Page 314 and located in the Southwest Quarter of the Southwest Quarter of Section 26, Township 11, Range 18 and being more particularly described as follows:

<u>BEGINNING</u> at a stone found, said stone being the Northeast corner of the Southwest Quarter of the Southwest Quarter of Section 26, the Grantor's Northeasterly property corner and a property corner of a parcel of land conveyed to Mildred Reigger in Deed Volume 142, Page 92;

Thence S 07° 11' 38" W along East line of the Southwest Quarter of the Southwest Quarter of Section 26, the Grantor's Easterly property line and a property line of the aforementioned Reigger parcel a distance of 1347.79 feet to a ¾ inch iron pipe found, said iron pipe being Southeast corner of the Southwest Quarter of the Southwest Quarter of Section 26, the Grantor's Southeasterly property corner, the Southwesterly property corner of the aforementioned Reigger parcel, the Northwesterly property corner of a parcel of land conveyed to the State of Ohio in Deed Volume 213, Page 882 and the Northeasterly property corner of a parcel of land conveyed to Jere and Eva Brunken in Official Record 170, Page 172;

Thence N 83° 20' 39" W along the South line of the Southwest Quarter of the Southwest Quarter of Section 26, the Grantor's Southerly property line, the Northerly property line of the aforementioned Brunken parcel and the Northerly property line of a parcel of land conveyed to Bruce Scheer in Official Record 112, Page 379 and Deed Volume 216, Page 69 a distance of 1328.44 feet to an 5/8 inch iron pin found with an aluminum identification cap inscribed "SEYMOUR-SHAW & ASSOCIATES" (passing an iron pin set at 404.77 feet, an iron pin set at 484.77 feet [from which a 5/8 inch iron pin bears S 06° 39' 21" W a distance of 2.32 feet], a point at 845.24 feet [from which a ¾ inch iron pipe bears S 06° 39' 21" W a distance of 2.30 feet]) said iron pin being the Southwest corner of the Southwest Quarter of the Southwest Quarter of Section 26, the Grantor's Southwesterly property corner, the Northwesterly property corner of the aforementioned Scheer parcel and the Southeasterly property corner of a parcel of land conveyed to Priscilla Schwab in Official Record 158, Page 650 and 655, Deed Volume 187, Page 616 and Deed Volume 147, Page 224;

Thence N 06° 36' 31" E along the West line of the Southwest Quarter of the Southwest Quarter of Section 26, the Grantor's Westerly property line and the Easterly property line of the aforementioned Schwab parcel a distance of 1047.31 to an iron pin set, said iron pin being the Northeasterly property corner of the aforementioned Schwab parcel and the Southeasterly property corner of a parcel of land conveyed to Sharon Darst in Official Record 141, Page 93;

Thence N 07° 30' 42" E continuing along the West line of the Southwest Quarter of the Southwest Quarter of Section 26, the Grantor's Westerly property line and along the Easterly property line of the aforementioned Darst parcel a distance of 300.45 to an iron pin set, said iron pin being the Northwest corner of the Southwest Quarter of the Southwest Quarter of Section 26, the Grantor's Northwesterly property corner and the Southwesterly property corner a parcel of land conveyed to Bruce Scheer in Official Record 367, Page 55;

Thence S 83° 20′ 39″ E along the North line of the Southwest Quarter of the Southwest Quarter of Section 26, the Grantor's Northerly property line, the Southerly property line of the aforementioned Scheer parcel and a property line of the aforementioned Reigger parcel a distance of 1337.47 feet (passing an iron pin set at 236.60 feet and an iron pin set at 333.60 feet) to the point of beginning, containing 41.298 Acres, more or less and subject to all legal easements and rights of way of record.

All iron pins set are 5/8-inch iron pins 30" in length with a 1 5/16 inch plastic identification caps inscribed "CASSELL S-6378."

The bearing system for this description is based on the East line of Southwest Quarter of the Southwest Quarter of Section 26 and bears S 07° 11' 38" W and is for the determination of angles only.

This description was prepared on January 3, 2007 by Jerry L. Cassell, Ohio Professional Surveyor No. 6378 and is based on an actual field survey of the premises in December of 2006 and existing public records.

JERRY L CASSELL S-6378

Approved - Mathematically Hocking County Engineer's Office

BY <u>WB</u> DATE 01-03-07

Jerry L. Cassell, P.S.

BEING A PART OF FRAC. LOT NO. 5 OF SEC. 26, BENTON TWP. T-IM, R-18W, MOCKENG CO., OHEO MORE: CETED BEARINGS ARE DADED ON A PREVIOUS SANCY AND ARE FOR THE DETERMINATION OF ANGUES ONLY. S. METZ VOL. 182, 96,739 309.85 TO ON ALE 14,534°07'26'E SIME OF OMEO 86.13 285.76 YOL. 214, 56, 638 537°55 50 E (ERE) BEARS 114,93 STB'OR'AI'W GEOFT. FROM CODE) 350° 18'57'E 120.51 1 357 52 DIE 61.44 522°11 13'E 219.12 Y. E.M. ADUSE. 18.933A ACRES 18 A VOL. 138, 96.09 (ST. OF VOL. 138, 86.69) 522°48 12 E 235.2 5 556'59 39"W 182.90" (crific) 381° 44 43 24 135.02 5.34°03'49'W 322°45'01"W V. EM. HOUSE 122.77 YOL. 198, 90, LA 550° 17 21'E 144.25 N. 214, 38, 14, M 56.22 388° 54 13 W 50 100 49.31 SCALE I" = NOO" 0 = /2" 100M PEN (5) W/30 CAP JAON PAN (FD.) 516° 23' 17' E 0 = SPIKE NAME (5) 365.3A REFERENCES: COUNTY THE PLATS SUDVICED OF RECORD 72.00 COSCOSAS TAJR COSCI N. 51. 80° 78.77 DEEDS (AS NOTED) 218,91 672.94 SW COR. OF FRAC. LOT Approved - Mathematically NO. 5 OF SEC. X. Hocking County Engineer's office
By M Date 10-16-91 BEHTON TWS! A. BUCZOVANI Paired 11-7-91 VOL. 110, PG. 175 VIX. 183 86.548 W. WE-DELCEST PLAT PROMED MADE SUNCEY MADE Vex. 187 85.626 VOL. 80, 96, AUI 14.20 TO SETT. 14, 1991 BY: MICHAEL P. BERRY 3-8903 GISTERED P. CEU3 REVISED: 11-6-91

DESCRIPTION OF SURVEY FOR DR. & MRS. VERL HOUSE

Being a part of a tract of land last transferred in Vol. 138, Pg. 69, Hocking Co. Deed Records, situated in Frac. Lot No. 5 of Sec. 26, Benton Twp., T-11N, R-18W, Hocking Co., Ohio, and being more particularly described as follows:

Beginning at an iron pin set on the SW corner of said Frac. Lot No. 5;

Thence, with the west line of Sec. 26, N 8° 03' 41" E a distance of 1310.02 ft. to a point on the southern-most corner of a 2.00 acre tract described in Vol. 182, Pg. 739, said point being referenced by an iron pin set which bears S 78° 09' 41" W a distance of 6.50.;

Thence, with the south line of said 2.00 acre tract, N 78° 09' 41" E, passing an iron pin set at 285.76 ft., going a total distance of 309.85 ft. to a point in the center of St. Rt. No. 56;

Thence with the center of said state route the following four (4) courses:

- 1) S 34° 07' 26" E a distance of 86.13 ft. to a point;
- 2) S 37° 55' 58" E a distance of 114.93 ft. to a point;
- 3) S 50° 18' 57" E a distance of 120.51 ft. to a point;
- 4) S 57° 52' 01" E a distance of 61.44 ft. to a spike nail set;

Thence, leaving St. Rt. 56 and with the meanderings of the center of an existing creek the following ten (10) courses:

- 1) S 22° 11' 13" E a distance of 219.12 ft. to a point;
- 2) S 22° 48' 12" E a distance of 235.26 ft, to a point;
- 3) S 56° 59' 39" W a distance of 182.90 ft. to a point;
- 4) S 81° 44' 43" W a distance of 135.02 ft. to a point;
- 5) S 34° 03' 49" W a distance of 76.80 ft. to a point;
- 6) S 22° 45' 01" W a distance of 122.77 ft. to a point;
- 7) S 58° 17' 21" E a distance of 144.25 ft. to a point;
- 8) S 74° 38' 19" W a distance of 56.22 ft. to a point;
- 9) S 88° 54' 13" W a distance of 49.31 ft. to a point;
- 10) S 16° 23' 17" E a distance of 365.34 ft. to a point on the south line of said Frac. Lot No. 5;

Thence, with said south line, N 84° 08' 15" W, passing an iron pin set at 72.00 ft. and passing an iron pin found in the center of Twp. Rd. No. 265 at 290.91 ft., going a total distance of 672.94 ft. to the place of beginning, containing 18.9334 acres, more or less, and being subject to the rights-of-way of St. Rt. No. 56, Twp. Rd. No. 265, and all valid easements.

Cited bearings are based on a previous survey and are for the determination of angles only.

All iron pins described as being set are 1/2" X 30" with an attached plastic identification cap.

The above description is the result of an actual survey made by Michael P. Berry, Ohio Registered Surveyor No. 6803, from August 20 to September 14, 1991.

Michael P. Berry

DEING A PART OF THE NWY OF THE SWA SEC. 26 BENTON TUP, T-IW, R-18W, MOCK-1 CO., OUTO BEARDICE ARE BASED ON THE BEARDIC STORY : 3704 CZVED 17.2392 Ac. TRACT DESCRISED IN OR. 332, SC. AM. SW COR. 17. 2392 Ac. APPROYED MATHEMATICALLY Hocking County Engineer's Office By: W Date: M.12 D.29 Y.2010 O.R. 332, PE. 444 J. BUDDE 092, 332, 56, 444 08 15 E 382.03 340.27 CUND DESWA) 520,34,33,M 184.25 0 6282 Ac T. BAKEZ 0.2.432, 2.86 CO.R. A25, 96,951 OR. 12,96,545, OR.7, B. EL. FLETCHER 18,01,13.M 171.35 519.50 26"W 27.75 525 39 46"W 173.48 531°36"W 60.53 LECTO 500, 24 25 W 50.70 565°56 27" W 55.62 CSCALE: 1:=100' 0 = 73" X 30" 2000 PERCO) W/1/4" PLANTEC 3D CAP STAMPED "MPB 5-6803" N. C. B. ⊕ = /2"×30" ZROW PIN (Phou. SET) W/1" PLASTIC ID CAP STANDED MPB5-1803 = PK. LUX CFO) B. SCHOOL DAT PREMIED FROM SURVEY 092.367, 96.55 MADE DEC. 25, 2010, 137: (12-29-10) EOBDION SKENSLE

DESCRIPTION OF SURVEY FOR MR. & MRS. BRIAN FLETCHER

Being the tract of land described in Vol. 425, Pg. 951, Hocking Co. Official Records, situated in the NW ¼ of the SW ¼ of Sec. 26 Benton Twp., T-11N, R-18W, Hocking Co., Ohio, and being more particularly described as follows:

Beginning at an iron pin previously set on the SW corner of the 17.2392 Ac. tract described in O.R. Vol. 332, Pg. 444;

Thence, with the south line of said tract and along the south line of Frac. Lot No. 5, S 84 degrees 08' 15" E, passing an iron pin set at 340.27 ft., going a total distance of 382.03 ft. to a point in the center of Twp. Rd. 265 (Amerine Rd.);

Thence with the centerline of said Twp. road the following six (6) courses:

- 1) S 20 degrees 34' 33" W a distance of 184.25 ft. to a point;
- 2) S 18 degrees 01' 13" W a distance of 171.35 ft. to a point;
- 3) S 19 degrees 54' 26" W a distance of 27.75 ft. to a point;
- 4) S 25 degrees 39' 46" W a distance of 173.48 ft. to a point;
- 5) S 31 degrees 36' 31" W a distance of 60.53 ft. to a point;
- 6) S 50 degrees 24' 25" W a distance of 50.70 ft. to a P.K. nail found at the intersection of the centerline of Twp. Rd. 254 (Liberty Hill Rd.);

Thence with the centerline of said Twp. Rd. 254 the following four (4) courses:

- 1) S 65 degrees 56' 27" W a distance of 55.62 ft. to a point;
- 2) S 79 degrees 31' 16" W a distance of 60.84 ft. to a point;
- 3) S 88 degrees 18' 17" W a distance of 63.50 ft. to a point;
- 4) N 81 degrees 24' 25" W a distance of 28.18 ft. to a point on the west line of Sec. 26;

Thence, leaving Twp. Rd. 254 and with said west line, N 8 degrees 02' 51" E, passing an iron pin set at 9.99 ft., going a total distance of 678.87 ft. to the place of beginning, containing 4.6282 acres, more or less, and being subject to the rights-of-way of Twp. Rd. 265, Twp. Rd. 254, and all valid easements.

Cited bearings are based on the bearing system of the 17.2392 Ac. tract described in O.R. 332, Pg. 444.

All iron pins described as being set are 5/8" X 30" with a 1 1/4" plastic I.D. cap stamped "M.P.B. S-6803".

All iron pins described as being previously set are ½" X 30" with a 1" plastic I.D. cap stamped "M.P.B. S-6803".

The above description is the result of an actual survey made by Michael P. Berry, Ohio Registered Surveyor No. 6803, on December 20, 2010.

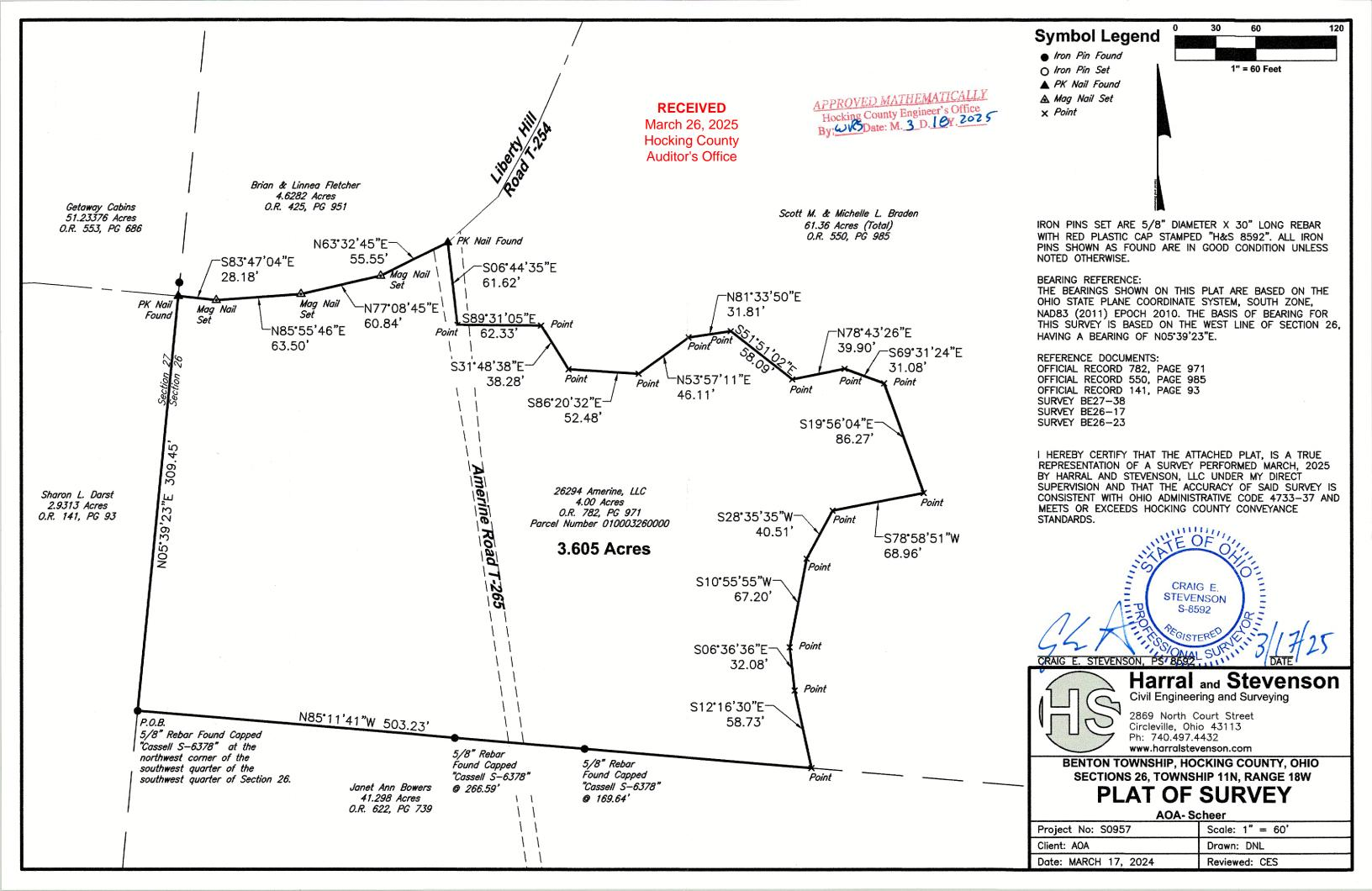
APPROVED MALLEMATICALLY

Hocking County Engineer's Office

By: CW Date: M.12 D.29 Y.2010

Michael P. Berry

#6803



Legal Description Benton Township, Hocking County, Ohio Congress Lands East of the Scioto River Section 26, Township 11N, Range 18W 3.605 Acres

Situated in the Township of Benton, County of Hocking, and State of Ohio, Section 26, Township 11N, Range 18W and in the Congress Lands East of the Scioto River being more particularly bounded and described as follows:

Being all of a 4.00 acre tract Parcel Number 010003260000, conveyed to 26294 Amerine, LLC in Official Record 782, page 971.

Beginning at a **5/8" Rebar Capped "Cassell S-6378" Found** at the northwest corner of the southwest quarter of the southwest quarter of Section 26, at the southwest corner of said 4.00 acre tract, and at the northwest corner of a 41.298 acre tract conveyed to Janet Ann Bowers in Official Record 622, page 739, being the **TRUE POINT OF BEGINNING**;

Thence with the west line of Section 26, the west line of said 4.00 acre tract, and with the east line of a 2.9313 acre tract conveyed to Sharon L. Darst in Official Record 141, page 93, N05°39'23"E 309.45 feet to a PK Nail Found in the centerline of Liberty Hill Road (T-254), being the Northeast corner of said 2.9313 acre tract, Southeast corner of a 51 acre tract conveyed to Getaway Cabins in Official Record 553, page 686, and Southwest corner of a 4.6282 acre tract conveyed to Brian and Linnea Fletcher in Official Record 425, page 951;

Thence with the centerline said Liberty Hill Road the following four (4) calls;

S83°47'04"E 28.18 feet to a Mag Nail Set;

N85°55'46"E 63.50 feet to a Mag Nail Set;

N77°08'45"E 60.84 feet to a Mag Nail Set;

N63°32'45"E 55.55 feet to a Mag Nail Found at the intersection of Liberty Hill Road (T-254), and Amerine Road (T-265);

Thence with the centerline of Amerine Road **S06°44'35"E 61.62 feet** to a **Point** on a bridge where the south bank of a branch stream intersects:

Thence with the meanders of the south bank of said stream the following nine (9) calls;

S89°31'05"E 62.33 feet to a Point

S31°48'38"E 38.28 feet to a Point;

S86°20'32"E 52.48 feet to a Point;

N53°57'11"E 46.11 feet to a Point;

N81°33'50"E 31.81 feet to a Point;

S51°51'02"E 58.09 feet to a Point;

N78°43'26"E 39.90 feet to a Point;

S69°31'24"E 31.08 feet to a Point;

S19°56'04"E 86.27 feet to a Point in Queer Creek;

Thence with the meanders of Queer Creek the following four (4) calls;

S78°58'51"W 68.96 feet to a Point;

S28°35'35"W 40.51 feet to a Point;

S10°55'55"W 67.20 feet to a Point;

S06°36'36"E 32.08 feet to a Point;

S12°16'30"E 58.73 feet to a Point in the north line of said 41.298 acre tract;

Thence with the north line of said 41.298 acre tract N85°11'41"W (Passing a 5/8" Rebar Found Capped "Cassell S-6378" at 169.64 feet, and at 266.59 feet) 503.23 feet to the TRUE POINT OF BEGINNING:

Containing 3.605 Acres, more or less;

Subject to all existing rights-of-way and easements of record.

The basis of bearing for this survey is based on the west line of Section 26, having a bearing of N05°39'23"E.

Iron Pins Set are 5/8" diameter x 30" long rebar with 1¼" diameter red plastic cap stamped "H&S 8592"

I, Craig E. Stevenson P.S. 8592, hereby certify that the foregoing legal description is a true representation of the conditions as they existed on March, 2025 and that the accuracy of same is consistent with accepted surveying standards.

Craig E. Stevenson P.S. 8592

Harral and Stevenson

03/17/25 Date

RECEIVED

March 26, 2025

Hocking County
Auditor's Office
Auditor's Office

Hocking County Engineer's Office By: WBDate: M.3 D.18Y.2025

CRAIG E. TEVENSON S-8592