

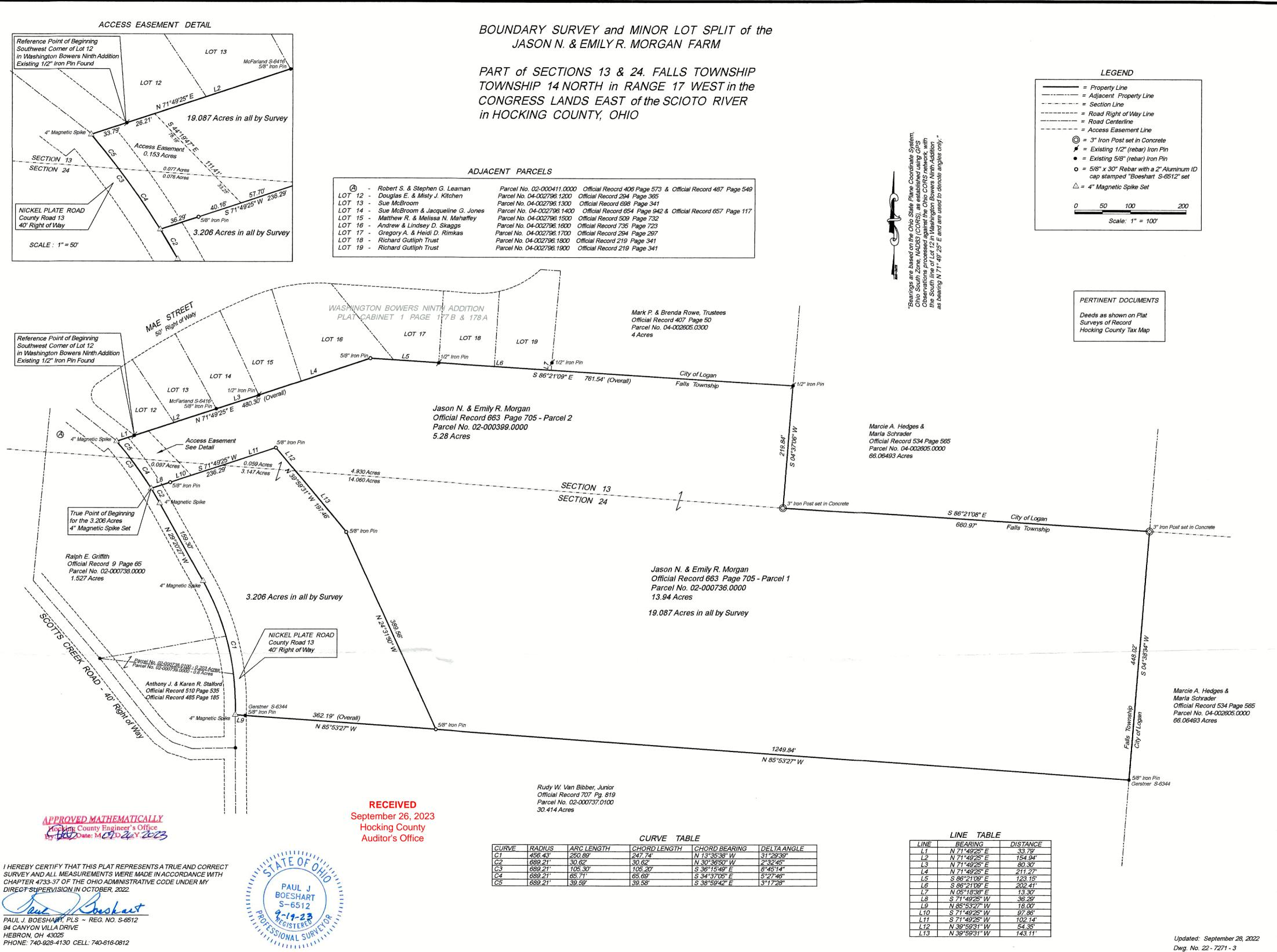
Clarles Zeigler from Emanuel Schaal

Pt. Sec. 13-14, Falls Township, Hooking County, Ohio

Being a part of Lot 7, in Section 13, and a part of Lot 1, in Section 14, Falls Township, T14N, R17W, Hooking County, and State of Ohio, and more particularly described as follows: Beginning at the iron pin set at the Southwest corner of said Section 13; thence South 83 degrees - 58 minutes East 166.46 feet to a point in the county road; thence with the center of said road the following seven courses: North 35 degrees - 37 minutes West 68,90 foot, North 54 degrees - 44 minutes West 109.23 feet, North 46 degrees - 33 minutes West 209.61 feet, North 34 degrees - 50 minutes West 122.76 feet, North 12 degrees - 59 minutes West 150.42 feet, North 35 degrees - 19 minutes West 144.79 feet, North 9 degrees - 18 minutes West 194.97 feet; thence leaving said road, South 47 degrees - 22 minutes West 178,78 feet to an iron pin, a 10 inch Red Oak bears South 8 degrees East 22.8 feet; thence continuing with said bearing South 47 degrees -22 minutes West 331.86 feet to an iron pin set in the center of the township road; a five-sprouted 20 inch Beech bears South 81 degrees - 30 minutes East 18.5 feet, and a 14 inch Elm bears South 44 degrees - 15 minutes East 72.8 feet; thence with the center of said township road the following four courses: South 51 degrees - 31 minutes East 99.05 feet, South 48 degrees - 24 minutes East 335,68 feet, South 59 degrees - 19 minutes East 109.15 foot, South 44 degrees - 57 minutes East 112.51 feet; thence leaving said road South 84 degrees - 15 minutes East 211.85 feet to the place of beginning, containing 5.7418 Acres, of which 0.26 Acres lies in Section 13.

> Approved - Mathematically Hocking County Engineer's office By______Date_____

Donated, June 1982, by ALBERT W. SEABRIGHT, P.E., P.S. COUNTY ENGINEER 1949 - 1964



PAUL J. BOESHART, Professional Land Surveyor Email: <u>pjboeshart@hotmail.com</u>

94 CANYON VILLA DRIVE Hebron, OH 43025

Ph: 740-928-4130

Revised : September 8, 2023

Job No. 22–7271

Surveyor's Description – Part of Parcel No. 02-000399.0000 – 0.059 Acres and Part of Parcel No. 02-000736.0000 – 3.147 Acres ~ 3.206 Acres in all

The parcel herein described is known as being Part of the same lands conveyed to **Jason N. & Emily R. Morgan** as described in Official Record 663 on Page 705 found recorded in the Hocking County Recorder's Office in Logan, Ohio and is situated in and being a part of Sections 13 & 24 in Falls Township, Township 14 North in Range 17 West in the Congress Lands East of the Scioto River in Hocking County, Ohio and is better described as follows:

Beginning for a reference at the Southwest Corner of Lot 12 in Washington Bowers Ninth Addition to the City of Logan (Plat Cabinet 1 on Page 177 B & 178 A) at an existing 1/2" (rebar) iron pin;

Thence, with the south line of Lots 12, in the said Washington Bowers Ninth Addition, extended westerly, **South 71 degrees 49 minutes 25 seconds West, 33.79 feet** to a set 4" Magnetic Spike in the center of construction of Nickel Plate Road (County Road 13 – 40' Right of Way);

Thence, with the center of construction of the said road on a curve to the right, Curve Data: Delta = 8 degrees 45 minutes 14 seconds, Radius = 689.21 feet, Arc = 105.30 feet, **South 36 degrees 15 minutes 49 seconds East, 105.20 feet** along the chord to a set 4" Magnetic Spike and the **True Point of Beginning** for the herein described parcel;

Thence, leaving the said road and on new lines through the Morgan lands, the following (3) three courses:

- North 71 degrees 49 minutes 25 seconds East, passing a set 5/8" (rebar) iron pin at 36.29 feet, crossing the section line between Section 13 and Section 24 at 134.15 feet, a total distance of 236.29 feet to a set 5/8" (rebar)iron pin;
- 2.) Thence, South 39 degrees 59 minutes 31 seconds East, crossing the section line between Section 13 and Section 24 at 54.35 feet, a total distance of **197.46 feet** to a set 5/8" (rebar) iron pin;
- Thence, South 24 degrees 31 minutes 50 seconds East, 389.56 feet to a set 5/8" (rebar) iron pin on the north line of Rudy W. Van Bibber, Junior (Official Record 707 Page 819);

Thence, with the north line of Rudy W. Van Bibber, Junior (Official Record 707 Page 819), **North 85 degrees 53 minutes 27 seconds West**, passing an existing 5/8" (rebar) iron pin (Gerstner S-6344) at 344.19 feet, a total distance of **362.19 feet** to a set 4" Magnetic Spike in the center of construction of Nickel Plate Road (County Road 13 – 40' Right of Way);

Thence, with the center of construction of the said road and on the east line of Anthony J. & Karen R. Stalford (Official Record 485 Page 185 and O.R. Vol. 510 Pg. 535) and Ralph E. Griffith (Official Record 9 Page 65), on a curve to the left, Curve Data: Delta = 31 degrees 29 minutes 39 seconds, Radius = 456.43 feet, Arc = 250.89 feet, **North 13 degrees 35 minutes 38 seconds West, 247.74 feet** along the chord to a set 4" Magnetic Spike;

Thence, continuing with center of construction of the said road and Griffith's east line, the following (2) two courses:

- North 29 degrees 20 minutes 27 seconds West, 159.30 feet to a set 4" Magnetic Spike;
- 2.) Thence, on a curve to the left, Curve Data: Delta = 2 degrees 32 minutes 45 seconds, Radius = 689.21 feet, Arc = 30.62 feet, North 30 degrees 36 minutes 50 seconds West, 30.62 feet along the chord to the True Point of Beginning.

Containing **3.206 ACRES**, of which, 0.059 acres are in Parcel No. 02-000399.0000 (Section 13), 3.147 acres are in Parcel No. 02-000736.0000 (Section 24) and being subject to all legal roads, easements and restrictions of record.

All iron pins set are 5/8" x 30" rebar with a 2" Aluminum ID cap stamped "Paul J. Boeshart S-6512".

ALSO – An Access Easement better described as follows:

The Access Easement herein described is known as being Part of the same lands conveyed to **Jason N. & Emily R. Morgan** as described in Official Record 663 on Page 705 found recorded in the Hocking County Recorder's Office in Logan, Ohio and is situated in and being a part of Sections 13 & 24 in Falls Township, Township 14 North in Range 17 West in the Congress Lands East of the Scioto River in Hocking County, Ohio and is better described as follows:

Beginning for a reference at the Southwest Corner of Lot 12 in Washington Bowers Ninth Addition to the City of Logan (Plat Cabinet 1 on Page 177 B & 178 A) at an existing 1/2" (rebar) iron pin;

Thence, with the south line of Lot 12 in the said Washington Bowers Ninth Addition, North 71 degrees 49 minutes 25 seconds East, 26.21 feet to a point;

Thence, through the said Morgan lands, on a new line, **South 44 degrees 19 minutes 47 seconds East**, crossing the section line between Section 13 and Section 24 at 78.16 feet, a total distance of **111.41 feet** to a point on the new north line of the above described 3.206 Acres;

Thence, with the said new north line, **South 71 degrees 49 minutes 25 seconds West**, passing a set 5/8" (rebar) iron pin at 40.16 feet, a total distance of **76.45 feet** to a set 4" Magnetic Spike in the center of construction of Nickel Plate Road (County Road 13 – 40' Right of Way);

Thence, with the center of construction of the said road on a curve to the left, Curve Data: Delta = 8 degrees 45 minutes 14 seconds, Radius = 689.21 feet, Arc = 105.30 feet crossing the section line between Section 13 and Section 24 at an arc distance of 65.71 feet, **North 36 degrees 15 minutes 49 seconds West, 105.20 feet** along the chord to a set 4" Magnetic Spike;

Thence, leaving the said road, North 71 degrees 49 minutes 25 seconds East, 33.79 feet to the Point of Beginning.

Containing **0.153 ACRES**, of which, 0.077 acres are in Parcel No. 02-000399.0000, 0.076 acres are in Parcel No. 02-000736.0000 and being subject to all legal roads, easements and restrictions of record.

"Bearings are based on the Ohio State Plane Coordinate System, Ohio South Zone, NAD83 (CORS), as established using GPS Observations processed against the Ohio CORS network, with the south line of Lot 12 in Washington Bowers Ninth Addition to Logan (Plat Cabinet 1 Page 177 B & 178 A) as bearing North 71 degrees 49 minutes 25 seconds East, and are used to denote angles only."


I, **Paul J. Boeshart**, (Reg. No. S-6512), hereby certify that the above description represents a true and correct survey and all measurements were made under my direct supervision in accordance with Chapter 4733-37 of the Ohio Administration Code in November, 2022.

Auk

Paul J. Boeshart, P.L.S. Registration No. S-6512

RECEIVED September 26, 2023 Hocking County Auditor's Office





PAUL J. BOESHART, Professional Land Surveyor Email: <u>pjboeshart@hotmail.com</u>

94 CANYON VILLA DRIVE Hebron, OH 43025

Ph: 740-928-4130

Revised : September 8, 2023

Job No. 22-7271

Surveyor's Description – Part of Parcel No. 02-000399.0000 – 4.930 Acres and Part of Parcel No. 02-000736.0000 – 14.157 Acres ~ 19.087 Acres in all

The parcel herein described is known as being Part of the same lands conveyed to **Jason N. & Emily R. Morgan** as described in Official Record 663 on Page 705 found recorded in the Hocking County Recorder's Office in Logan, Ohio and is situated in and being a part of Sections 13 & 24 in Falls Township, Township 14 North in Range 17 West in the Congress Lands East of the Scioto River in Hocking County, Ohio and is better described as follows:

Beginning for a reference at the Southwest Corner of Lot 12 in Washington Bowers Ninth Addition to the City of Logan (Plat Cabinet 1 on Page 177 B & 178 A) at an existing 1/2" (rebar) iron pin;

Thence, with the south line of Lots 12 through Lot 16 in the said Washington Bowers Ninth Addition, **North 71 degrees 49 minutes 25 seconds East**, passing an existing 5/8" (rebar) iron pin (stamped McFarland S-6416) at 154.94 feet, an existing 1/2" (rebar) iron pin at 235.24 feet, a total distance of **446.51 feet** to a set 5/8" (rebar) iron pin;

Thence, with the south line of Lots 16 through 19 of said Washington Bowers Ninth Addition and the south line of Mark P. & Brenda Rowe, Trustees (Official Record 407 Page 50), the same being the line between the City of Logan and Falls Township, **South 86 degrees 21 minutes 09 seconds East**, passing an existing 1/2" (rebar) iron pin at 123.15 feet, a total distance of **761.54 feet** to an existing 1/2" (rebar) iron pin;

Thence, with the lines of Marcie A. Hedges Marla Schrader (Official Record 534 Page 565), the same being the line between the City of Logan and Falls Township, the following (3) three courses:

- 1.) South 4 degrees 37 minutes 06 seconds West, 219.84 feet to an existing 3" Iron Post set in Concrete;
- 2.) Thence, South 86 degrees 21 minutes 08 seconds East, 660.97 feet to an existing 3 Inch Iron Post set in Concrete;
- 3.) Thence, South 4 degrees 38 minutes 34 seconds West, 448.02 feet to an existing 5/8" (rebar) iron pin (stamped Gerstner S-6344);

Thence, with the north line of Rudy W. Van Bibber, Junior (Official Record 707 Page 819), **North 85 degrees 53 minutes 27 seconds West, 1249.84 feet** to a set 5/8" (rebar) iron pin;

Thence, on new lines through the Morgan lands, the following (3) three courses:

- 1.) North 24 degrees 31 minutes 50 seconds West, 389.56 feet to a set 5/8" (rebar) iron pin;
- Thence, North 39 degrees 59 minutes 31 seconds West, crossing the section line between Section 13 and Section 24 at 143.11 feet, a total distance of 197.46 feet to a set 5/8" (rebar) iron pin;
- 3.) Thence, South 71 degrees 49 minutes 25 seconds West, crossing the section line between Section 13 and Section 24 at 102.14 feet, passing a set 5/8" (rebar) iron pin at 200.00 feet, a total distance of 236.29 feet to a set 4" Magnetic Spike in the center of construction of Nickel Plate Road (County Road 13 40' Right of Way);

Thence, with the center of construction of the said road on a curve to the left, Curve Data: Delta = 8 degrees 45 minutes 14 seconds, Radius = 689.21 feet, Arc = 105.30 feet, crossing the section line between Section 13 and Section 24 at an arc distance of 65.71 feet, **North 36 degrees 15 minutes 49 seconds West, 105.20 feet** along the chord to a set 4" Magnetic Spike; Thence, leaving the said road, North 71 degrees 49 minutes 25 seconds East, 33.79 feet to the Point of Beginning.

Containing 19.087 ACRES, of which, 4.930 acres are in Parcel No. 02-000399.0000, 14.157 acres are in Parcel No. 02-000736.0000 and being subject to all legal roads, easements and restrictions of record.

All iron pins set are 5/8" x 30" rebar with a 2" Aluminum ID cap stamped "Paul J. Boeshart S-6512".

SAVE and EXCEPT - An access easement better described as follows:

The Access Easement herein described is known as being Part of the same lands conveyed to Jason N. & Emily R. Morgan as described in Official Record 663 on Page 705 found recorded in the Hocking County Recorder's Office in Logan, Ohio and is situated in and being a part of Sections 13 & 24 in Falls Township, Township 14 North in Range 17 West in the Congress Lands East of the Scioto River in Hocking County, Ohio and is better described as follows:

Beginning for a reference at the Southwest Corner of Lot 12 in Washington Bowers Ninth Addition to the City of Logan (Plat Cabinet 1 on Page 177 B & 178 A) at an existing 1/2" (rebar) iron pin;

Thence, with the south line of Lot 12 in the said Washington Bowers Ninth Addition, North 71 degrees 49 minutes 25 seconds East, 26.21 feet to a point;

Thence, through the said Morgan lands, on a new line, South 44 degrees 19 minutes 47 seconds East, crossing the section line between Section 13 and Section 24 at 78.16 feet, a total distance of 111.41 feet to a point on the new north line of the above described 3.206 Acres;

Thence, with the said new north line, South 71 degrees 49 minutes 25 seconds West, passing a set 5/8" (rebar) iron pin at 40.16 feet, a total distance of 76.45 feet to a set 4" Magnetic Spike in the center of construction of Nickel Plate Road (County Road 13 – 40' Right of Way);

Thence, with the center of construction of the said road on a curve to the left. Curve Data: Delta = 8 degrees 45 minutes 14 seconds, Radius = 689.21 feet, Arc = 105.30 feet crossing the section line between Section 13 and Section 24 at an arc distance of 65.71 feet, North 36 degrees 15 minutes 49 seconds West, 105.20 feet along the chord to a set 4" Magnetic Spike;

Thence, leaving the said road, North 71 degrees 49 minutes 25 seconds East, 33.79 feet to the Point of Beginning.

Containing 0.153 ACRES, of which, 0.077 acres are in Parcel No. 02-000399.0000, 0.076 acres are in Parcel No. 02-000736.0000 and being subject to all legal roads, easements and restrictions of record.

"Bearings are based on the Ohio State Plane Coordinate System, Ohio South Zone, NAD83 (CORS), as established using GPS Observations processed against the Ohio CORS network, with the south line of Lot 12 in Washington Bowers Ninth Addition to Logan (Plat Cabinet 1 Page 1778) as bearing North 71 degrees 49 minutes 25 seconds East, and are used to denote angles only."

I, Paul J. Boeshart, (Reg. No. S-6512), hereby certify that the above description represents a true and correct survey and all measurements were made under my direct supervision in accordance with Chapter 4733-37 of the Ohio Administration Code in November, 2022.

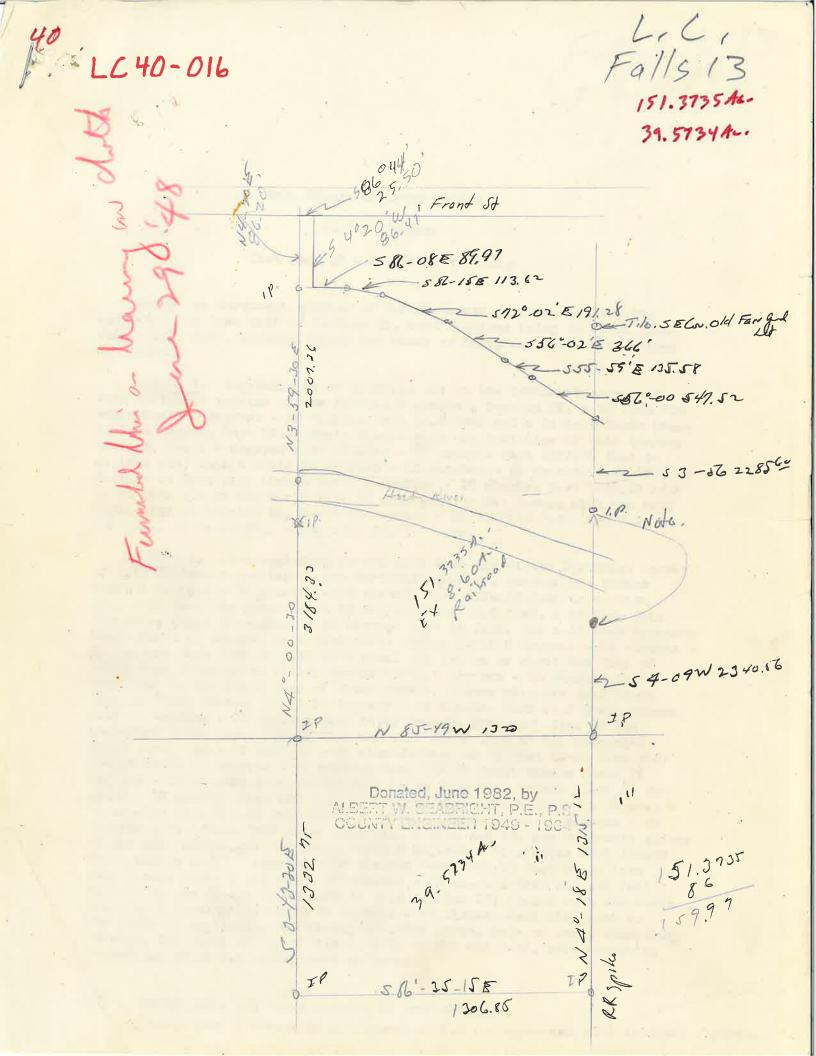
Paul J. Boeshart, P.L.S

Registration No. S-6512





RECEIVED September 26, 2023 Hocking County Auditor's Office



FALLS 13 TICPT-

Mrs. Minnie McCarthy Geslin

to Fred Graham

Part Sec. 13 & 24, Falls Township

Being the Northwest quarter of the Northeast quarter, Section 24, and Lot 11 in East half of Section 13, both Sections being in Falls Township, T14N, R17W, Hocking County and State of Ohio, and further described as follows:

PARCEL 1. Beginning at an iron pin set at the Northwest corner of said Morthwest quarter of the Northeast quarter, Section 24, a 12 inch Elm bears North 2 degrees - 30 minutes Mest 16.8 feet and a 14 inch Maple bears South 4 degrees East 26.65 feet; thence with the Mest line of said quarter quarter, South 3 degrees - 43 minutes - 30 seconds Mest 1332.75 feet to an iron pin; thence South 86 degrees - 35 minutes - 15 seconds East 1306.85 feet to an iron pin; thence North 4 degrees - 18 minutes East 1315.12 feet to an iron pin on the North line of said Section 24; thence with the said North line of Section 24, North 85 degrees - 49 minutes West 1320 feet to the place of beginning, containing 39.5734 Acres.

PARCEL 2. Also beginning at the said iron pin at the Northwest corner of said Northwest quarter of the Northeast quarter, Section 24; thence North 4 degrees - 00 minutes - 30 seconds East 3184.33 feet to an iron pin, a 50 inch Elm bears North 25 degrees West 19.6 feet, a 40 inch Twin Elm bears North 73 degrees - 15 minutes East 18 feet, and a 42 inch Sycamore bears North 41 degrees West 39.4 feet; thence North 3 degrees - 59 minutes -30 seconds East 2007.36 feet to a canal pin set on or about the City of Logan East Corporation Limit; thence North 4 degrees - 20 minutes East 36 2 feet to the South line of Front Street; thence with the said South line of Front Street, South 86 degrees - 44 minutes East 25.5 feet; thence South 4 degrees - 20 minutes West 86.47 feet to the south line of the abandoned Canal Land; thence with the said South line of the abandoned Canal Land, South 36 degrees - 08 minutes East 89.97 feet to an iron pin; thence South 86 degrees - 15 minutes East 113.62 feet; thence South 72 degrees - O2 minutes East 191.28 feet to an iron pin; thence South 56 degrees - 02 minutes East 366 feet to an iron pin; thence South 55 degrees -59 minutes East 135.58 feet to an iron pin; thence South 56 degrees - 00 minutes East 547.52 feet to an iron pin; a tile set for the Southeast corner of the old Fairfrounds Lot bears North 3 degrees - 56 minutes East 130.05 feet; thence South 3 degrees - 56 minutes West 2285.60 feet to an iron pin; thence South 4 degrees - 09 minutes - 30 seconds West 2340.56 feet to an iron pin on the South line of said Section 13; thence with the South line, said Section 13, North 85 degrees - 49 minutes West 1320 feet to the place of beginning, containing 151.3735 Acres, more or less, excepting, however, the Right of Way of the C. & O. Tracks and Yard, said exception containing about 8.6 Acres, more or less.

NOTE: Hubert this 8.6 Acres appears in your abstract. Please make a change in my figures of 8.6 for agreement with abstract figures.