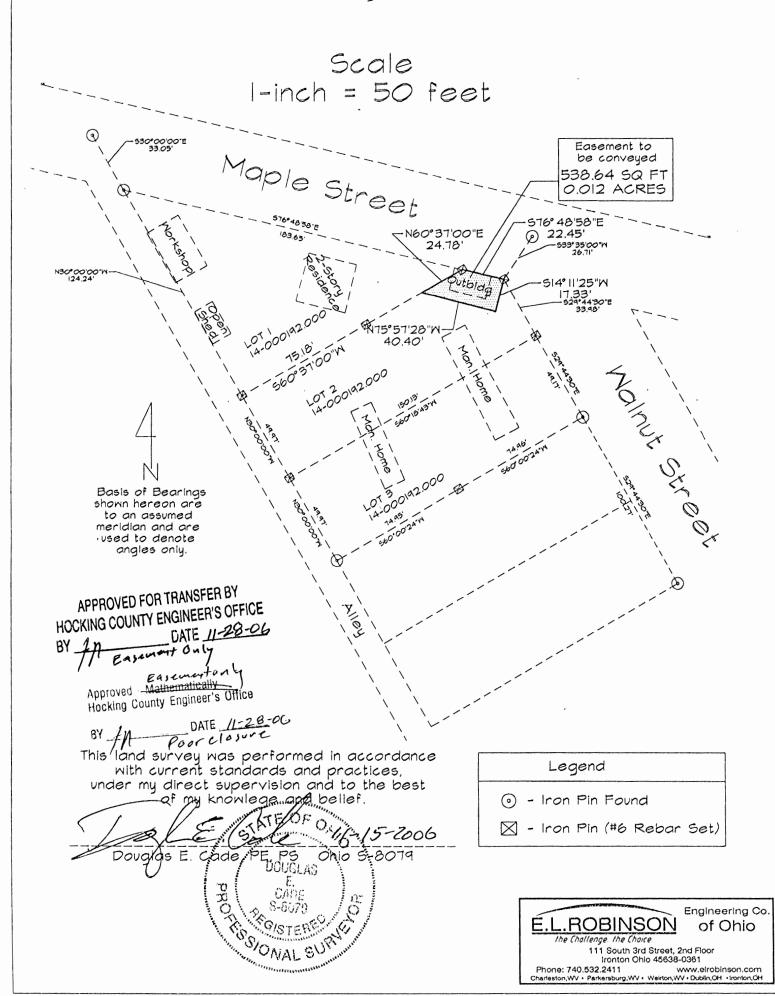
EXHIBIT "A"

Plat of Survey

Map 05 Lourelville Sec. 31 BT Perry Twp. 0,012 Ac Easement

Section 31, Township 12, Range 19 Village of Laurelville, Hocking County, State of Ohio Asa Strous Second Addition to the Village of Laurelville Congress Lands East of the Scioto River

Boundary Division Survey of Lot 2 for easement purposes of Real Estate belonging to Gary and Margaret Hunt as described in Hocking County Recorder's Official Record Volume 377 Page 577 (Lot 2 and 3).



EASEMENT

KNOW ALL MEN BY THESE PRESENTS that GARY L. HUNT and MARGARET C. HUNT, husband and wife of Hocking County, Ohio, Grantors, for good and valuable consideration, the receipt of which is hereby acknowledged, do hereby grant, bargain and convey unto GARY L. HUNT and MARGARET C. HUNT, who are the current owners of the following described real estate: Situated in the State of Ohio, County of Hocking, Township of Perry, and in the Village of Laurelville, Section 31, T12N, R19W, and bounded and described as follows: Being Lots Number 1 and Number 2 of the Asa Strous Second Addition to the Village of Laurelville as set forth on the recorded plat in Village Plat Book 2, Page 197, Hocking County, Ohio;

A perpetual easement and right-of-way over and upon Lot Number 2 for the location and use of an outbuilding now located upon said Lot 2. Said easement consisting of 538.64 square feet being 0.012 acres and being described on the plat of survey designated as Exhibit "A" attached hereto and incorporated herein. Said easement to be for the perpetual benefit and use of the current and all subsequent owners of Lot Number 1 of the Asa Strous Second Addition to the Village of Laurelville, as set forth on the recorded plat in Village Plat Book 2, Page 197, Hocking County, Ohio.

TO HAVE AND TO HOLD such easement and right-of-way, with all the privilege and appurtenances thereunto belonging.

IN WITNESS THEREOF, GARY L. HUNT and MARGARET C. HUNT, husband and wife have hereunto set their hands this 27 day of NOVEMBEL, 2006.

Lary R. Hunt
Gary L. Hunt

Margaret C. Hunt

STATE OF OHIO, HOCKING COUNTY: SS

Before me, a Notary Public, in and for said County and State, personally appeared the above-named GARY L. HUNT and MARGARET C. HUNT, who acknowledged that they did sign the foregoing instrument, and that the same is their free act and deed.

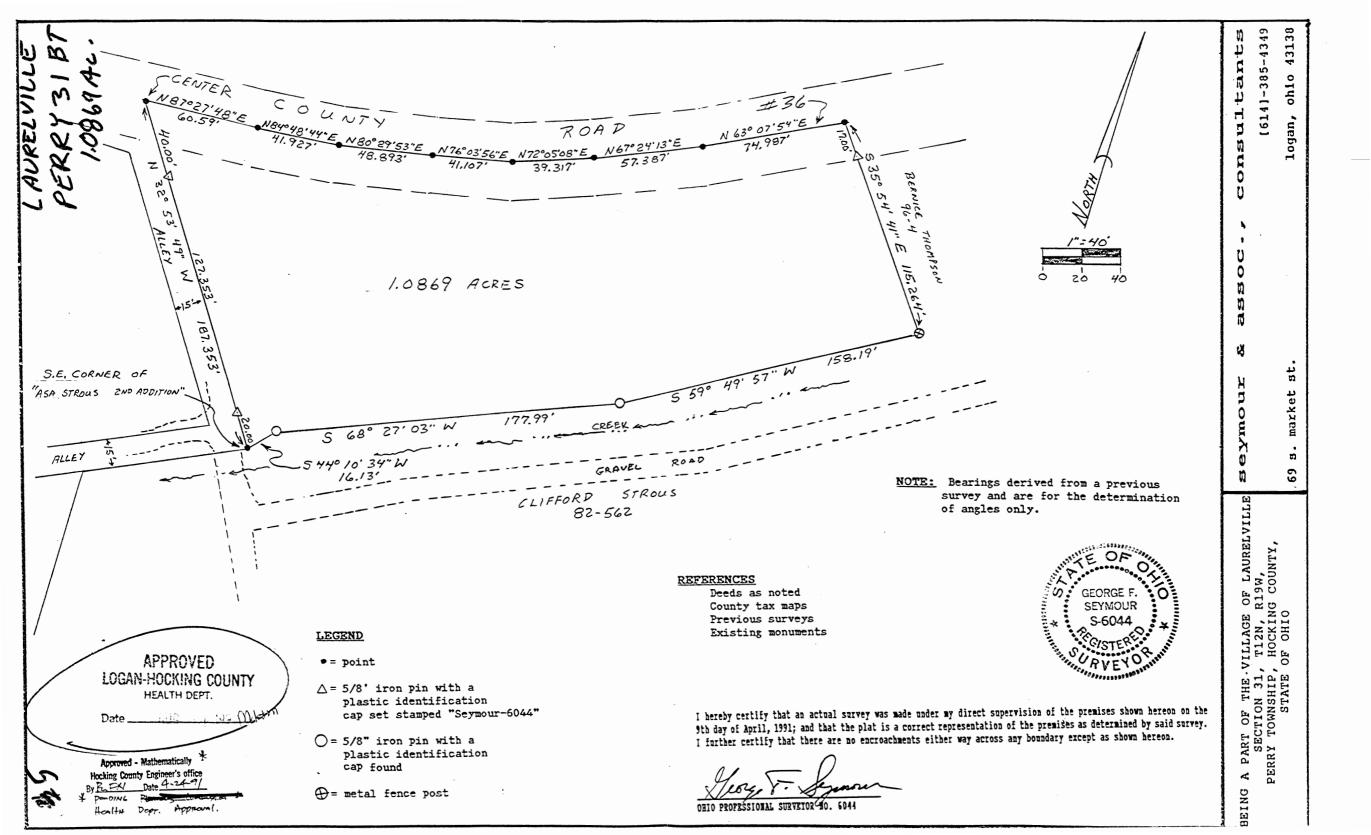
IN TESTIMONY WHEREOF, I have hereunto set my hand and official seal this 21 day of November , 2006.

Commission Expires:

This instrument prepared by Christopher E. Veidt, Attorney at Law, Logan, Ohio.

THIS PAGE LEFT BLANK

INTENTIONALLY



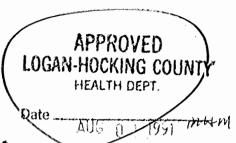


EXHIBIT "A"

Being a part of the tract of land now or formerly in the name of Clifford Strous as recorded in Deed Book 82 at page 562, Hocking County Recorders Office, said tract being situated in the Village of Laurelville in Section 31, T12N, R19W, Perry Township, Hocking County, State of Ohio and more particularly described as follows;

Beginning at the southeast corner of "Asa Strous's 2nd Addition";

Thence along the east line of said addition North 32 degrees 53 minutes 49 seconds West, passing through 5/8" iron pins with plastic identification caps set at 20.00 feet and 147.353 feet, going a total distance of 187.353 feet to a point in the center of County Road #36;

Thence along center of County Road #36 the following seven courses:

- [1] North 87 degrees 27 minutes 48 seconds East a distance of 60.59 feet to a point,
- [2] North 84 degrees 48 minutes 44 seconds East a distance of 41.927 feet to a point,
- [3] North 80 degrees 29 minutes 53 seconds East a distance of 48.893 feet to a point,
- [4] North 76 degrees 03 minutes 56 seconds East a distance of 41.107 feet to a point,
- [5] North 72 degrees 05 minites 08 seconds East a distance of 39.317 feet to a point,
- [6] North 67 degrees 24 minutes 13 seconds East a distance of 57.387 feet to a point, and
- [7] North 63 degrees 07 minutes 54 seconds East a distance of 74.987 feet to a point;

Thence leaving center of said road South 35 degrees 54 minutes 41 seconds East passing through a 5/8" iron pin with a plastic identification cap set at 17.00 feet and going a total distance of 115.264 feet to a metal fence post;

Thence South 59 degrees 49 minutes 57 seconds West a distance of 158.19 feet to a 5/8" iron pin with a plastic identification cap found;

Thence South 68 degrees 27 minutes 03 seconds West a distance of 177.99 feet to a 5/8" iron pin with a plastic identification cap found;

Thence South 44 degrees 10 minutes 34 seconds West a distance of 16.13 feet to the place of beginning, containing 1.0869 acres, more or less, and subject to the right of way of County Road #36 and all easements of record.

The bearings used in the above described tract were derived from a previous survey and are for the determination of angles only.

The above described tract was surveyed by George F. Seymour, Ohio Professional Surveyor No. 6044, April 9th, 1991.

Approved - Mathematically +
Hocking County Engineer's office
By 12-FN Date 4-24-91

commence I Health Dept. Approvel.

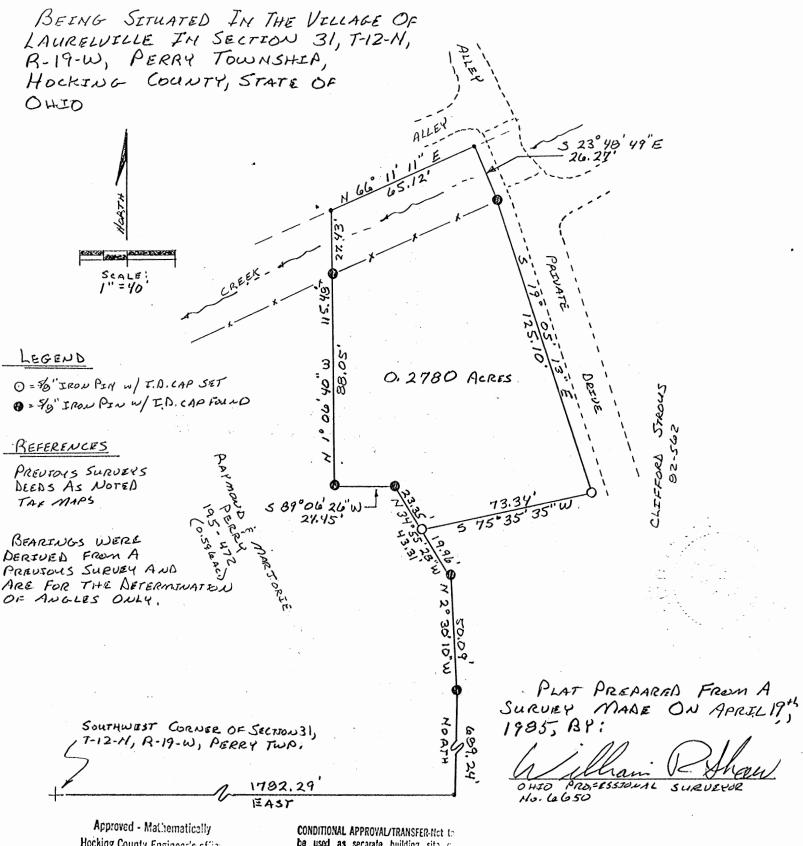


PERRY 31 B.T. ,2780Ac. Laurelville

William R. Shaw & Associates, Inc.

CONSULTING ENGINEERS & SURVEYORS WILLIAM R. SHAW, P.E., P.S.

63 WEST MAIN STREET LOGAN OHIO 43138 (614) 385-4349



Hocking County Engineer's office Date Z-8-89

be used as separate building site of transferred as an independent parcel in the future without Planning Commission and/a health Dept. approval.

Being a part of a tract of land last transferred to Clifford Strous as recorded in Deed Book 82 at page 562, Hocking County Recorder's Office, said tract being situated in the Village of Laurelville, Section 31, Tl2N, Rl9W, Perry Township, Hocking County, State of Ohio, and being more particularly described as follows:

Beginning for reference at the southwest corner of Section 31, Tl2N, Rl9W, Perry Township;

Thence East a distance of 1782.29 feet to a point;

Thence North a distance of 689.24 feet to a 5/8" iron pin with I.D. cap found on the southeast corner of a 0.5962 acre tract recorded in Deed Book 195 at page 472;

Thence with the east line of said 0.5962 acre tract, North 2° 30' 10" West a distance of 50.09 feet to a 5/8" iron pin with I.D. cap found;

Thence North 34° 55' 28" West a distance of 19.96 feet to a 5/8" iron pin with I.D. cap set, said iron pin being the principal place of beginning for the tract herein described;

Thence continuing with the east line of said 0.5962 acre tract, the following three courses:
1) North 34° 55' 28" West a distance of 23.35 feet to a 5/8"

iron pin with I.D. cap found, 2) South 89° 06' 26" West a distance of 24.45 feet to a 5/8"

iron pin with I.D. cap found, and 3) North 1°06'40" West, passing a 5/8" iron pin with I.D. cap found at 88.05 feet, going a total distance of 115.48 feet to a point at the northeast corner of said 0.5962 acre tract on the south line of an alley;

Thence with the south line of said alley, North 66 11' 11" East a distance of 65.12 feet to a point;

Thence South 23° 48' 49" East a distance of 26.27 feet to a 5/8" iron pin with I.D. cap found;

Thence along a private drive, South 19 05 13 East a distance of 125.10 feet to a 5/8" iron pin with I.D. cap set;

Thence South 75° 35' 35" West a distance of 73.34 feet to the principal place of beginning, containing 0.2780 acres, more or less, subject to all easements of record.

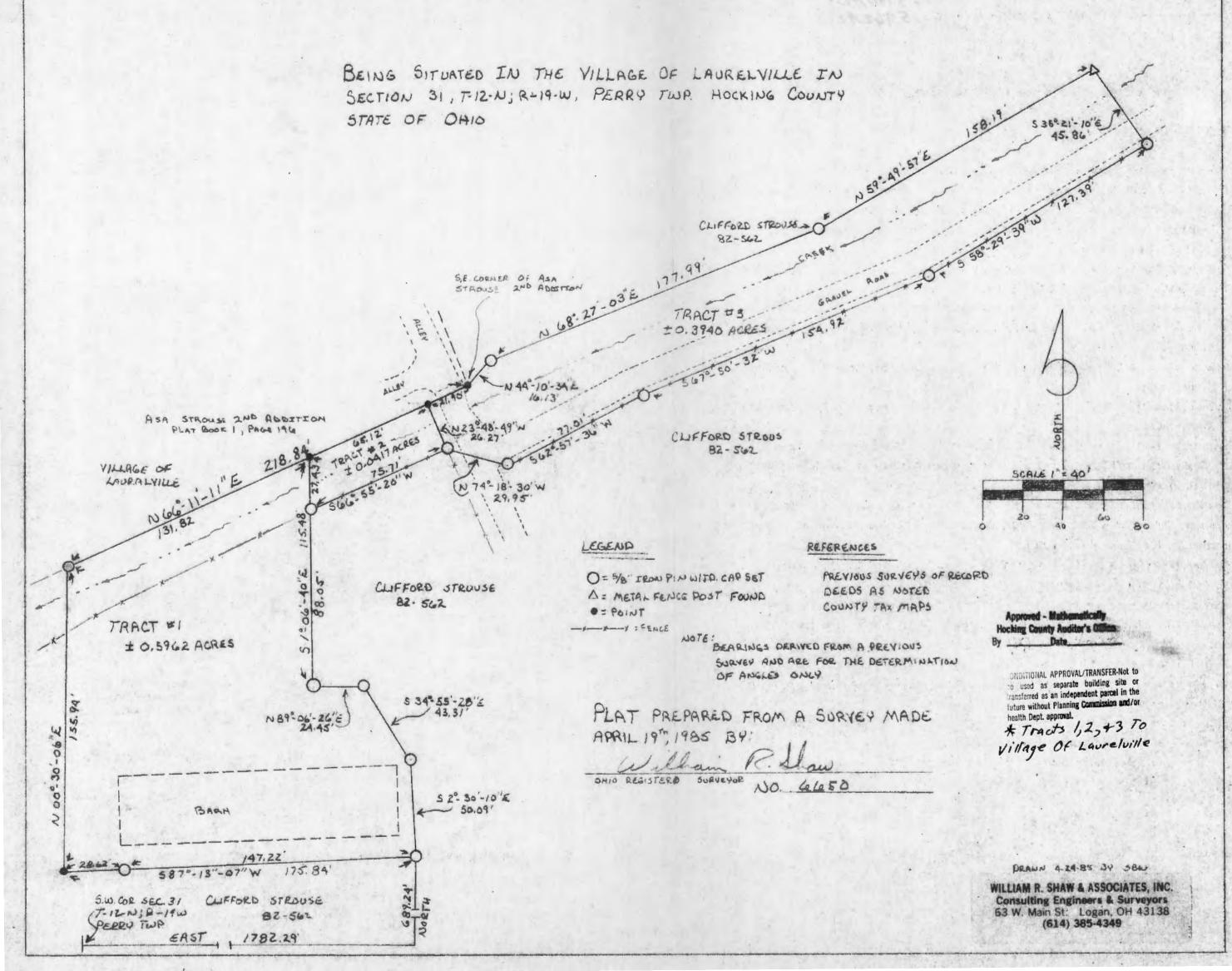
The bearings used were derived from a previous survey and are for the determination of angles only.

The above description was prepared from a survey made on April 19th, 1985, by William R. Shaw, Ohio Professional Surveyor No. 6650.

Wilhan Pothan

Approved - Mathematically Hocking County Engineer's office By \$44 Date 2-8-89

CONDITIONAL APPROVAL/TRANSFER-Not to be used as separate building site or transferred as an independent parcel in the future without Planning Commission and/or health Planning Commission and/or health Dept. approval.



4

William R. Shaw & Associates, Inc.

Consulting Engineers & Surveyors

WILLIAM R. SHAW, P.E., P.S.

PHONE 614 · 385 · 4349 63 WEST MAIN ST. LOGAN, OHIO 43138

Description of Survey for Clifford Strouse

TRACT #2

Being a part of the tract of land last transferred to Clifford Strouse as recorded in Deed Book 82 at page 562, Hocking County Recorder's Office, said tract being situated in the Village of Laurelville in Section 31, T12N, R19W, Perry Township, Hocking County, State of Ohio, and being more particularly described as follows:

Beginning for reference at the southwest corner of Section 31, T12N, R19W; Thence East a distance of 1782.29 feet to a point;

Thence North a distance of 689.24 feet to a 5/8" iron pin with I.D. cap set; Thence North 2° 30° 10" West a distance of 50.09 feet to a 5/8" iron pin with I.D. cap set;

Thence North 34° 55' 28" West a distance of 43.31 feet to a 5/8" iron pin with I.D. cap set;

Thence South 89° 06° 26" West a distance of 24.45 feet to a 5/8" iron pin with I.D. cap set;

Thence North 1° 06° 40" West a distance of 88.05 feet to a 5/8" iron pin with I.D. cap set, said iron pin being the principal place of beginning for the tract herein described;

Thence continuing North 1° 06' 40" West a distance of 27.43 feet to a point on the south line of the Asa Strouse Second Addition to the Village of Laurelville as recorded in Plat Book 1 at page 196;

Thence with the south line of said addition, North 66° 11' 11" East a distance of 65.12 feet to a point;

Thence leaving the south line of said addition, South 23° 48' 49" East a distance of 26.27 feet to a 5/8" iron pin with I.D. cap set at the base of a fence corner post;

Thence with the existing fence line, South 66° 55' 20" West a distance of 75.71 feet to the principal place of beginning, containing 0.0417 acres, more or less, subject to all easements of record;

The bearings used in the above description were derived from a previous survey and are for the determination of angles only.

The above description was prepared from a survey made on April 19, 1985, by William R. Shaw, Ohio Registered Surveyor No. 6650.

Approved - Mathematically
Hocking County Auditor's Office
By Date 4-33-65

CONDITIONAL APPROVAL/TRANSFER-Not to be used as separate building site of transferred as an independent parcel in the future without Planning Commission and health Dept. approval

William R. Shaw & Associates, Inc.

Consulting Engineers & Surveyors

WILLIAM R. SHAW, P.E., P.S.

PHONE 614 · 385 · 4349 63 WEST MAIN ST. LOGAN, OHIO 43138

Description of Survey for Clifford Strouse

TRACT #1

Being a part of the tract of land last transferred to Clifford Strouse as recorded in Deed Book 82 at page 562, Hocking County Recorder's Office, said tract being situated in the Village of Laurelville in Section 31, T12N, R19W, Perry Township, Hocking County, State of Chio, and being more particularly described as follows:

Beginning at a 5/8" iron pin with I.D. cap set which bears East a distance of 1782.29 feet and North a distance of 689.24 feet from the southwest corner of Section 31, T12N, R19W;

Thence South 87° 13° 07" West, passing a 5/8" iron pin with I.D. cap set at 147.22 feet, going a total distance of 175.84 feet to a point;

Thence North 0° 30° C6" East a distance of 155.94 feet to a 5/8" iron pin with I.D, cap set on the south line of the Asa Strouse Second Addition to the Village of Laurelville as recorded in Plat Book 1 at page 196;

Thence with the south line of said addition, North 66° 11' 11" East a distance of 131.82 feet to a point;

Thence leaving the south line of said addition, South 1° 06' 40" East, passing a 5/8" iron pin with I.D. cap set at 27.43 feet, going a total distance of 115.48 feet to a 5/8" iron pin with I.D. cap set;

Thence North 89° 06' 26" East a distance of 24.45 feet to a 5/8" iron pin with I.D. cap set;

Thence South 34° 55' 28" East a distance of 43.31 feet to a 5/8" iron pin with I.D. cap set;

Thence South 2° 30' 10" East a distance of 50.09 feet to the place of beginning, containing 0.5962 acres, more or less, subject to all easements of record;

The bearings used in the above description were derived from a previous survey and are for the determination of angles only.

The above description was prepared from a survey made on April 19, 1985, by William R. Shaw, Chio Registered Surveyor No. 6650.

Approved - Mathematically
Hocking County Auditor's Office
By Date 4:23:35

CONDITIONAL APPROVAL/TRANSFER-Not to be used as separate building site or transferred as an independent parcel in the future without Planning Commission and

William R. Shaw & Associates, Inc.

Consulting Engineers & Surveyors

WILLIAM R. SHAW, P.E., P.S.

614 - 385-4349

TO A THE STANDARD AND THE THE THE TOTAL MAIN ST. LOGAN, OHIO 43138

Description of Survey for Clifford Strouse

The second state of

1 20 39 15 15 30 39 38 38 38 38

TRACT #3

Being a part of the tract of land last transferred to Clifford Strouse as recorded in Deed Book 82 at page 562, Hocking County Recorder's Office, said tract being situated in the Village of Laurelville in Section 31, T12N, R19W, Perry Township, Hocking County, State of Ohio, and being more particularly described as follows:

Beginning for reference at the southwest corner of Section 31, T12N, R19W; Thence East a distance of 1782.29 feet to a point;

Thence North a distance of 689.24 feet to a 5/8" iron pin with I.D. cap set:

Thence North 2° 30' 10" West a distance of 50.09 feet to a 5/8" iron pin with I.D. cap set;

Thence North 34° 55' 28" West a distance of 43.31 feet to a 5/8" iron pin with I.D. cap set;

Thence South 89° 06' 26" West a distance of 24.45 feet to a 5/8" iron pin with I.D. cap set;

Thence North 1º 06' 40" West a distance of 88.05 feet to a 5/8" iron pin with I.D. cap set;

Thence North 66° 55' 20" East a distance of 75.71 feet to a 5/8" iron pin with I.D. cap set at the base of a fence corner post, said iron pin being the principal place of beginning for the tract herein described;

Thence North 23° 48' 49" West a distance of 26.27 feet to a point on the south line of the Asa Strouse Second Addition to the Village of Laurelville as recorded in Plat Book 1 at page 196;

Thence with the south line of said addition, North 66° 11' 11" East a distance of 21.90 feet to a point at the southeast corner of said addition;

Thence North 440 10' 34" East a distance of 16.13 feet to a 5/8" iron pin with I.D. cap set;

Thence North 68° 27' 03" East a distance of 177.99 feet to a 5/8" iron pin with I.D. cap set;

Thence North 59° 49' 57" East a distance of 158.19 feet to a metal fence post found;

Thence South 35° 21' 10" East a distance of 45.86 feet to a 5/8" iron pin with I.D. cap set in an existing fence line;

Thence with the existing fence line, the following three courses:

- (1) South 58° 29' 39" West a distance of 127.39 feet to a 5/8" iron pin with I.D. cap set,
- (2) South 67° 50' 32" West a distance of 154.92 feet to a 5/8" iron pin with I.D. cap set, and

(continued)

(3) South 62° 57" 36" West a distance of 77.01 feet to a 5/8" iron pin with I.D. cap set at the base of a fence corner post;

Thence North 74° 18° 30" West a distance of 29.95 feet to the principal place of beginning, containing 0.3940 acres, more or less, subject to all easements of record.

The bearings used in the above description were derived from a previous survey and are for the determination of angles only.

The above description was prepared from a survey made on April 19, 1985, by William R. Shaw, Chio Registered Surveyor No. 6650.

15 4 G 1888 1 4.

ារីក្រុស្នាក្រុស មក្ខិក្

Approved - Mathematically
Hocking County Auditor's Office
By Date 4-23-85

CONDITIONAL APPROVAL/TRANSFER-Not to
Se used as separate building site or transferred as an independent parcel in the future without Planning Commission and/or health Dept. approval.

and the state of the state of

and the second major that are two the area of the second and the second area.

I was to be a few

The second of th

6,7

in the all victors of the constant of a confidence of all the constant of the

entre de la companya La companya de la companya de

Pas , toe a co

Description of Survey for Salt Creek Village

Being a part of the tract of land last transferred to Clifford Strous as recorded in Deed Book 82 at page 562, Hocking County Recorder's Office, said tract being situated in the Village of Laurelville, in Section 31, T12N, R19W, Perry Township, Hocking County, State of Ohio, and more particularly described as follows:

Beginning for reference at the southwest corner of Section 31, T12N, R19W;

Thence with the south line of Section 31, East a distance of 1747.14 feet to a right of way monument found on the east right of way of State Route 56;

Thence leaving the south line of said section, and with the east line of said right of way, North 32° 19' 00" West a distance of 260.29 feet to an iron pin found on the northwest corner of a 2.15 acre tract recorded in Deed Book 120 at page 530, said iron pin being the principal place of beginning for the tract herein described;

Thence continuing with the easterly right of way line of State Route 56, North 34° 34° 17" West a distance of 467.06 feet to a 5/8" iron pin with I.D. cap set on the southerly right of way of a 15'alley in the Asa Strous 1st Addition to the Village of Laurelville as recorded in Plat Book 1 at page 196;

Thence with the southerly right of way of said 15 alley, North 34° 21° 11" East a distance of 162.25 feet to a 5/8" iron pin with I.D. cap set, said iron pin also being on the southerly right of way of a 15 alley in the Asa Strous 2nd Addition to the Village of Laurelville as recorded in Plat Book 1 at page 197;

Thence continuing with the southerly right of way line of said 15 foot alley, the following two courses:

(1) North 58° 38' 11" East a distance of 150.10 feet to a 5/8" iron pin with I.D. cap set, and

(2) North 66 11 11" East a distance of 49.56 feet to a 5/8" iron pin with I.D. cap set;

Thence leaving the right of way of said alley, South 0° 30' 06" West a distance of 211.49 feet to a 5/8" iron pin with I.D. cap set;

Thence South 34⁶ 53' 10" East a distance of 394.26 feet to a 5/8" iron pin with I.D. cap set on the north line of the before mentioned 2.15 acre tract;

Thence with the north line of said 2.15 acre tract, South 69° 55' 00" West a distance of 238.16 feet to the principal place of beginning,

containing 3.08 acres, more or less, subject to all easements of record.

The bearings used in the above description were derived from a

previous survey and are for the determination of angles only.

The above description was prepared from a survey made on July 14-24, 1984, by William R. Shaw, Ohio Registered Surveyor No. 6650.

BEING SITUATED IN THE VILLAGE OF LAURELVILLE IM SECTION 31, T-12-M, R-19-W, PERRY TOWNSHIP, HOCKING COUMTY, STATE OF OHID LEDGEND 0 = 5/8 IRON PIN W I.D. CAP SET . I IRON PIN FOUND A = REGHT OF WAY MONUMENT FOUND ------- = EXISTING FENCE LINE O STANS : SAMITARY SEWER - WATER LENE = TEST BORENG LOCATION REFERENCES WALNUT COUNTY TAX MAPS DEEDS AS MOTED STREET CLIFFORD STROUS 82-562 MOTE: BEARINGS WERE DEREUED FROM A PREUTOUS SURVEY & ARE FOR THE BETERMINATION OF ANGLES ONLY. 394,26 5 3.4° 53′ 10″ E 759.8 3.08 ACRES = ASA STROUS 2" AMBITION ALLEY ASA STADUS IST ADDITION # 2 T.C.= 749.57 Æ out= 742.96 Æ IN= 744.30 3-3 STATE OF ONTO 120-530 N 32° 19' 00" W 260.29 STATE PLAT PREPARED FROM A SURVEY MADE ON JULY 14th - 24th, 1984 BY: S.W. CORNER OF SECTION 31, T-12-N, R-19-W OHTO REGISTERED SURVEYOR NO. 6650

M

BETUG A PART OF THE SWA OF SEC. 31 PERRY TUP. T-12N, R-PW, HOCKENS CO., OHTO LIONE: CEYED BEARDING ARE BASES ON THE WEST LINE OF SEC. 31 AS RUXUENCE NT. 59: 29" E. REPERSUS: (3/4") E. BOWES COUNTY TAX PLATS VOL. 172, 96. 281 assert of record VILL. PLAT BK. 2, PG. IK DESON SA CAS NOTES BOARD OF SOURTHEN OF THE LANGE VELLE VELLE DERET OF · VOL. 59, PE. 663 1.0631 Ac. (Pr. OF O.R. VOL. 276, PE. 361) 52. 235 W (ent day) J. HETTELLER E. BOWESS ((1/2") VOL. 172, PE. 281 (2002) - Agros) 1(3/1) B. HETTILE YOL. 133, PE. 241 APPROVED MATHEMATICALLY Hocking County Engineer's Office By: FN Date: M. | D. | Le y 2011 (SCALE : 1 = 50' 0 = 28. X 20, IDON BEN (2) M/1/4. 5WCole. SEC. 31. BLASHER STA CAP STANDE "LAP. B T-124, &-19W 5-6803" @ = IRON PORT (A.) ASKOTES = \$8" IDON PONCED.) MICHAEL P. PLAT DESALES FROM SEVEN MADE A, 2011, BY: SURVEYO

DESCRIPTION OF PROPOSED 1.0631 ACRE ANNEXATION TRACT

Being a part of the 1.158 Ac. tract described in Vol. 276, Pg. 361, Hocking Co. Official Records, situated in the SW ¼ of Sec. 31 Perry Twp., T-12N, R-19W, Hocking Co., Ohio, and being more particularly described as follows:

Beginning at an iron pin set at the intersection of the Village of Laurelville corporation line with the easterly line of the 1.158 Ac. tract described in O.R. Vol. 276, Pg. 361, said pin being referenced by the SW corner of said Sec. 31 which bears S 7 degrees 55' 24" W a distance of 1320.00 ft. and N 82 degrees 04' 36" W a distance of 1638.99 ft., said pin being further referenced by a 1" iron pipe found which bears S 62 degrees 52' 28" W a distance of 75.85 ft.;

Thence, with said corporation line, N 82 degrees 04' 36" W a distance of 109.09 ft. to an iron pin set on the west line of said 1.158 Ac. tract, said pin being referenced by a ¾" iron pipe found which bears S 26 degrees 08' 48" W a distance of 47.95 ft.;

Thence with the boundaries of the previously cited 1.158 Ac. tract the following three (3) courses:

- 1) N 26 degrees 08' 48" E a distance of 281.92 ft. to 3/4" iron pipe found;
- 2) S 57 degrees 52' 10" E a distance of 269.05 ft. to an iron pin set;
- 3) S 62 degrees 52' 28" W a distance of 274.19 ft. to the place of beginning, containing 1.0631 acres, more or less, and being subject to all valid easements.

Cited bearings are based on the west line of Sec. 31 as running N 7 degrees 59' 29" E. All iron pins described as being set are 5/8" X 30" with a 1 ¼" plastic I.D. cap stamped "M.P.B. S-6803".

The above description is the result of an actual survey made by Michael P. Berry, Ohio Registered Surveyor No. 6803, on November 14, 2011.

APPROVED MATHEMATICALLY
Hocking County Engineer's Office
By: FN Date: M. II D. IL Y. 2011
CW

Michael P. Berry

(11-16-11)

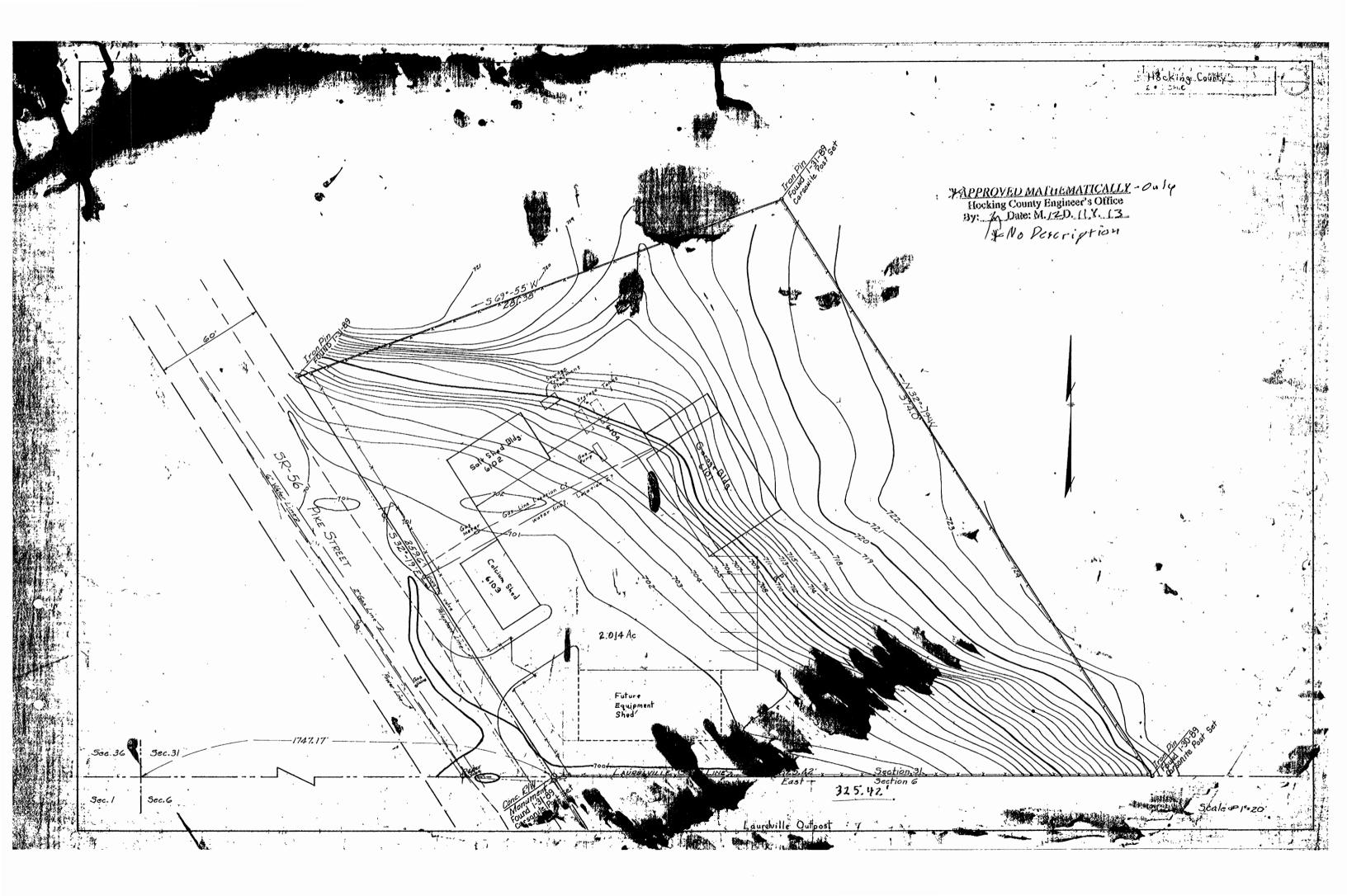


EXHIBIT A

Situate in the State of Ohio, County of Hocking, Village of Laurelville, and being part of the West Half of Section 31, Town 12 North, Range 19 West Congress Lands East of the Scioto River and being part of Fractional Lot Number 4, a 90 acre tract, as described in Section Plat Book A4, Page 277 surveyed by Levi Davis in 1870. Being all of a (Senior) 2.15 acre tract conveyed to the State of Ohio (hereafter referred to as subject tract) as described in Deed Book 120, Page 530 (Senior Deed) by Clifford Strous on March 15, 1967, being more particularly described as follows:

COMMENCING at a **5/8**" **Rebar Set with a 2**" **Aluminum Cap** at the Southeast corner of said Fractional Lot 4 and on the South line of said Section 31 and the South line of Township line 12 North and on the South line of 60.1389 acre tract of lands conveyed to Jack A. Hupp as described in Official Record 383, Page 309 and on the North line of a 8.629 acre tract of lands conveyed to James Ronald Leach and Patricia Ann Leach Trustees as described in Official Record 488, Page 508, witness a 5/8" rebar found (Sharrett) bearing South 85° 40'40" East at a distance of 91.99 feet;

THENCE on the South line of Section 31 and Township line 12 North and the South line of Hupps lands and the North line of said Leach Trustees lands, **North 85° 25′ 09″ West** for a distance of **558.10 feet** and the **TRUE POINT OF BEGINNING** of the herein described parcel, witness a 5/8″ Rebar Found with cap (unreadable) found bearing North 27° 51′ 58″ West at a distance of 0.08 feet from subject tract's Southeast boundary corner;

THENCE continuing on the South line of said Fractional Lot 4 and on the South line of said Section 31 and the South line of Township line 12 North, **North 85° 25' 09" West** for a distance of **325.92 feet** to a **5/8" Rebar Set with a 2" Aluminum Cap** on the South line of said Fractional Lot 4 and on the South line of said Section 31 and the South line of Township line 12 North and within the Right-of-way of State Route 56, passing the standard highway easement at a distance of 319.04', witness a **Mag Nail Set** on the South line of said Fractional Lot 4 and on the South line of said Section 31 and the South line of Township line 12 North and the Centerline of State Route 56 bearing North 85° 25' 09" West at a distance of 29.41 feet, also witness a **5/8" Rebar Set with a 2" Aluminum Cap** at the Southwest corner of said Fractional Lot 4 and the Southwest corner of said Section 31 and the Southwest corner of Township 12 North, Range 19 West and on the County line between Hocking and Ross Counties bearing North 85° 25' 09" West at a distance of 1751.42 feet

THENCE on the West line of the subject tract's lands and within the Right-of-way of State Route 56, North 27° 51′ 58″ West for a distance of 258.52 feet to a 5/8″ Rebar Found with Cap (unreadable) within the Right-of-way of State Route 56;

THENCE on the North line of the subject tract's lands, **North 74° 19′ 34″ East** for a distance of **281.38 feet**, passing the standard highway easement at a distance of 3.76′ and witness a 60-penny carpenter nail driven in a tree root found bearing North 58° 02′ 30″ East at a distance of 2.44 feet from the subject tract's Northeast corner;

THENCE on the West line of the subject tract's lands, **South 27° 51′58″ East** for a distance of **373.96 feet BACK TO THE TRUE POINT OF BEGINNING** containing **1.997 acres** more or less.

North based on GPS Observations tied to ODOT's CORS System, acquired through ODOT's VRS system, Ohio State Plane Coordinated South Zone (3402), NAD83 (2011) epoch 2010.0 Reference Frame. Reference to the South Township Line as monumented by this survey with

EXHIBIT A

a bearing of North 85° 25′ 09″ West. Units described herein are based on the US SVY definition.

Subject to all easements, covenants, and restrictions of record.

The above description is based on an actual field survey of the existing conditions performed on September 27, 2024 under my direct supervision, William C. LeRoy P.S., Ohio License Number 7664.

William C. LeRoy, PS Ohio License No. 7664 WILLIAM C.
LEROY 7664

ONAL SURMAN

10-25-2026

Date

RECEIVED

OCT 25 2024

HOCKING COUNTY ENGINEERS OFFICE APPROVED MATHEMATICALLY
Hocking County Engineer's Office

Date: M. O D. 75Y. 202

RECEIVED

October 29, 2024 Hocking County Auditor's Office