

Perry

Card # 247-A

O

Tast 00200

1,417,80'

West 00-00'

A

A

A

Line

2.3

Scak: 1"= 400' May 1969

DESCRIPTION:

Situated in the State of Ohio, County of Hocking, Township of Perry, being a part of the South half of Sec. 14, T. 12, R. 19 and bounded as follows:

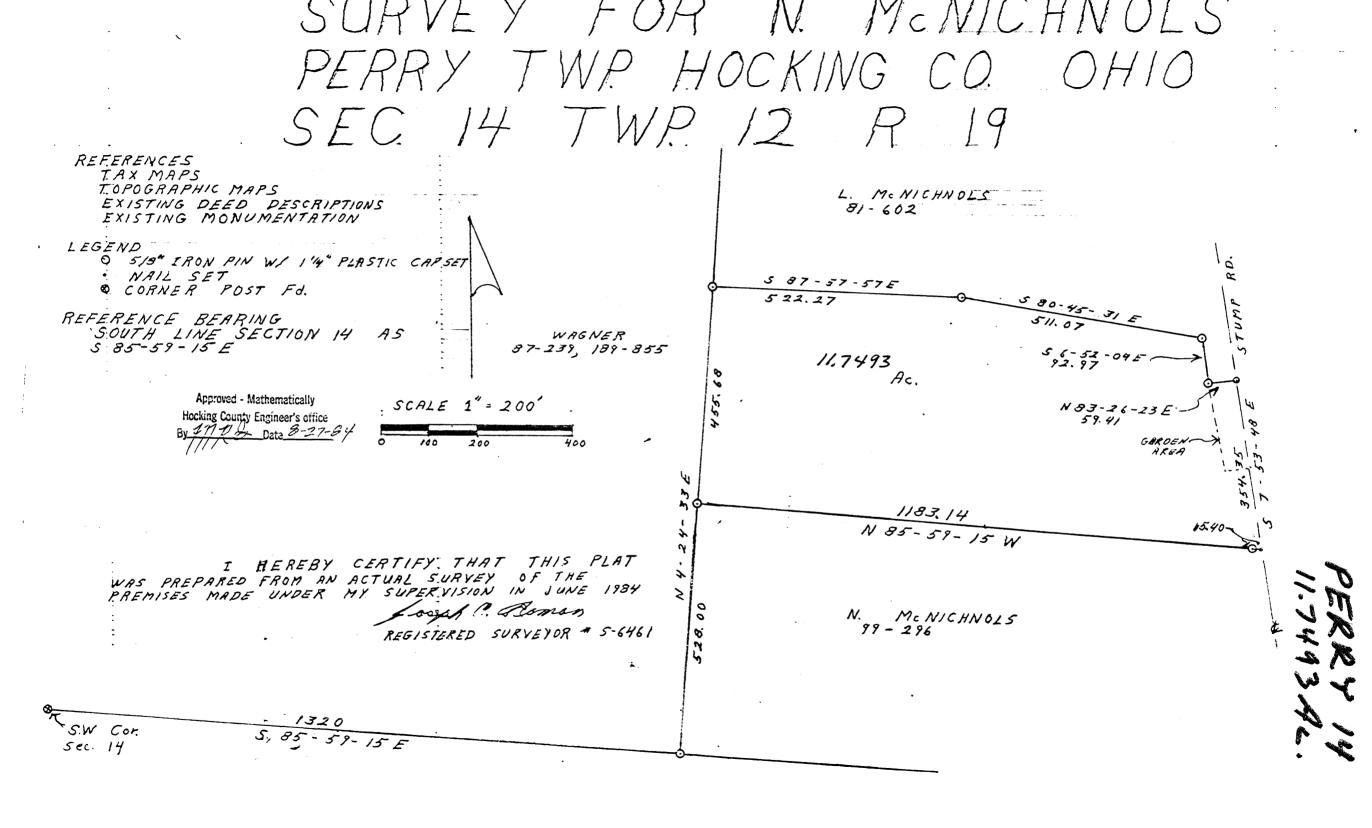
Beginning at a point in the center of Stump Run Rd., said point bears North 00°-00' 610,00 ft from a point where the center of Stump Run Rd. Attrosects the South line of said Section 14, thence continuing with said road, North 00°-00' 210.00 ft. thence East 00°-00' 1417.80 ft. to an iron pin, thence South 00°-00' 210.00 ft. to aniron pin, thence South 00°-00' 210.00 ft. to aniron pin, thence West 00°-00' 1417.00 ft. to the beginning. Containing 6.84 acres, more or less.

Dead rof. Vol. 81 - 602

Grantor: Lemuel Mc Nichols

Grantoe: Raymond and Goldie Mueller.





Situated in the Southeast & of the Southwest & of Section 14, Township 12, Range 19, Township of Perry, County of Hocking, State of Chio and further described as follows:

Beginning at the Southwest corner of Section 14, thence, South 85 degrees 59 minutes 15 seconds East a distance of 1320.00 feet, along the south Section line, to an iron pin; thence, North 4 degrees 24 minutes 33 seconds East a distance of 528.00 feet to an iron pin being the true point of beginning; thence, continuing North 4 degrees 24 minutes 33 seconds East a distance of 455.68 feet to an iron pin; thence, South 87 degrees 57 minutes 57 seconds East a distance of 522.27 feet to an iron pin; thence, South 80 degrees 45 minutes 31 seconds East a distance of 511.07 feet to an iron pin; thence, South 6 degrees 52 minutes 04 seconds East a distance of 92.97 feet to an iron pin; thence, North 83 degrees 26 minutes 23 seconds East a distance of 59.41 feet to a railroad spike set in the center of Stump Road; thence, South 7 degrees 53 minutes 48 seconds East, along the centerline of said road, a distance of 354.35 feet to a nail set; thence, North 85 degrees 59 minutes 15 seconds West, passing through an iron pin at 15.40 feet, a distance of 1183.14 feet to the true point of beginning.

Containing 11.7493 Acres

Subject to all right-of-ways and easements of record.

Reserving the right to use an area at the northeast corner of the above described tract for a garden and further described as follows:

Beginning at a railroad spike at the northeast corner of the above described tract, thence South 83 degrees 26 minutes 23 seconds West a distance of 59.41 feet to an Iron pin; thence, South 7 degrees 59 minutes 48 seconds East a distance of 185 feet to a point; thence, North 83 degrees 26 minutes 23 seconds East a distance of 59.41 feet to a point; thence North 7 degrees 53 minutes 48 seconds West a distance of 185 feet to the point of beginning.

All iron pins in the above description were set and are 5/8" diameter with 12" plastic caps. Reference bearing is the south line of Section 14 as being South 85 degrees 59 minutes 15 seconds East.

The above description was prepared from an actual survey done under the supervision of Joseph C. Roman Registered Surveyor No. 6461

Approved - Methametica Hocking County Engineer By FAR 2 Data 8-27-84

001

DESCO THE 51/2 OF THE SE'N OF THE NE'N AND PART OF THE 51/2 OF THE 5W/ OF THE WELL OF SEC. 14, SLEDEN THA, T-12N, R-19W, HOWERE CO., OHTO NOW CERTS ASSERTED ASSERTED ON HE ASSERT OF HE MILITA AC HOUT DEWELLS IN T. II EM. Dudon O.R. VOL. 238, 96.794 582.12.18 E 452.19. J. E. R. Quess 08.121,56.393 イン(9:49:38)定 2559.91 200.53 584.05'KE 200.31' SULCEROSCHUS COST 33.6535 Actos (O.R. VOL. 254, Rs. 378) JC84.32,18.M LONGSUM. T 1069.39. 08.23,86.129 7680°16.24.A E. MUSCH, JE. 08.256, 802 1312.13. 03による ン・ナ REFERENCES: (SCALE: 1"= 200) VOL. ZIZ &. 583 COUNTY TOU PLATES 0 = \$6"x50" Show Pour (5) DE COR. OF HE 5/20= THE SURIES OF REGIONS ANS CZZ W SE'/A OF THE NE'/A OF SEE. IN (LETON 2K) ECESS 6 - 2204 PEN (PD.) (A) The VOST = 0 Approved - Mathematically Hocking County Engineer's Office BY 11 B DATE 3-31-0> They was post of the 25, 2003 /

DESCRIPTION OF SURVEY FOR MR. THOMAS DUNDON

Being the tract of land described in Vol. 254, Pg. 378, Hocking Co. Official Records, consisting of all of the S 1/2 of the SE 1/4 of the NE 1/4 and part of the S 1/2 of the SW 1/4 of the NE 1/4 of Sec. 14, Perry Twp., T-12N, R-19W, Hocking Co., Ohio, and being more particularly described as follows:

Beginning at an iron pin found on the SE corner of said S 1/2 of the SE 1/4 of the NE 1/4; Thence, with the south line of said S 1/2, N 80 degrees 16' 54" W a distance of 1312.13 ft. to an iron pipe found;

Thence with the south line of the S 1/2 of the SW 1/4 of the NE 1/4, N 84 degrees 35' 18" W a distance of 1069.39 ft. to an iron pipe found on the SE corner of the 2.00 Ac. tract described in Vol. 215, Pg. 868;

Thence with the south, east, and north lines of said tract the following four (4) courses:

- 1) N 9 degrees 52' 11" E a distance of 420.63 ft. to an iron pipe found;
- 2) S 84 degrees 05' 15" E a distance of 206.31 ft. to an iron pipe found;
- 3) N 9 degrees 49' 38" E a distance of 206.53 ft. to an iron pipe found;
- 4) N 84 degrees 10' 54" W, passing an iron pin set at 437.19 ft., going a total distance of 452.19 ft. to a point on the west line of the NE 1/4 of Sec. 14;

Thence, with said west line and within the right-of-way of Twp. Rd. No. 148, N 8 degrees 12' 22" E a distance of 38.38 ft. to a point on the north line of said S 1/2 of the SW 1/4 of the NE 1/4;

Thence, with said north line and an extension thereof, S 82 degrees 12' 18" E, passing an iron pin set at 30.00 ft., going a total distance of 2599.91 ft. to an iron pin found on the east line of Sec. 14;

Thence, with said east line and crossing Twp. Rd. No. 140, S 7 degrees 32' 47" W a distance of 655.89 ft. to the place of beginning, containing 33.6535 acres, more or less, and being subject to the rights-of-way of Twp. Rd. 140, Twp. Rd. 148, and all valid easements.

Cited bearings are based on the bearing system of the 111.173 Ac. tract described in O. R. Vol. 238, Pg. 794.

All iron pins described as being set are 5/8" X 30" with an attached plastic identification cap.

The above description is the result of an actual survey made by Michael P. Berry, Ohio Registered Surveyor No. 6803, on March 25, 2003.

Approved - Mathematically Hocking County Engineer's Office

BY 74 13 DATE 3-31-03

Michael P. Berry

#680

BEING A PART OF THE 51/2 OF THE SW/A OF THE NEW AND THE 51/2 OF BYTHE SEL OF THE NEW OF SEC. IA, DEBY TUP, T-12N, R-19W, MOCKERS ANOTO MORE COMO DE ANOS ON A PROGRES SHE DE THE DETERMINANT 582.12.18.2 T. I EM. QUEDON 0.2.238, 72.794 20.02 N (R. Or O.R. Voz. 254, Rs. 3B) T. E.D. ENTERSONE, LIC OR. W. 254, Ro. 378 REPERLES: 15.00 COUNTY TOK PLATS SEVERS OF RECEN DEEDS (AS NORES) 2(82.27/3 W. 29.69 Approved - Mathematically Hocking County Engineer's Office (SEACE: 1"=50") SR COR. OF DHE S/200 PHE 0 = 3/3" X30" I we to a // I DEK OF THE MEK COD STANKED" MPB 5 4803" • = 78" = 200 (D.) EVAN RIVE MORE CENTERS TAIR 50 ACC 23, 2004 /

DESCRIPTION OF SURVEY FOR MR. THOMAS DUNDON

Being a part of the tract of land described in Vol. 254, Pg. 378, Hocking Co. Official Records, situated in the S 1/2 of the SE 1/4 of the NE 1/4 and in the S 1/2 of the SW 1/4 of the NE 1/4 of Sec. 14, Perry Twp., T-12N, R-19W, Hocking Co., Ohio, and being more particularly described as follows:

Beginning at an iron pin set on the east line of Sec. 14 from which a 5/8" iron pin found on the SE corner of said S 1/2 of the SE 1/4 of the NE 1/4 bears S 7 degrees 32' 47" W a distance of 593.53 ft.;

Thence with new lines the following two (2) courses:

- 1) N 82 degrees 27' 13" W a distance of 29.69 ft. to a point in the center of Twp. Rd. No. 140;
- 2) N 80 degrees 04' 20" W, passing an iron pin set at 15.00 ft., going a total distance of 1679.26 ft. to an iron pin set on the north line of the S 1/2 of the SW 1/4 of the NE 1/4 of Sec. 14;

Thence, with said north line and an extension thereof, S 82 degrees 12' 18" E, passing a point in the center of Twp. Rd. No. 140 at 1694.32 ft., going a total distance of 1707.52 ft. to a 5/8" iron pin found on the east line of Sec. 14;

Thence, with said east line, S 7 degrees 32' 47" W a distance of 62.36 ft. to the place of beginning, containing 1.246 acres, more or less, and being subject to the right-of-way of Twp. Rd. No. 140 and all valid easements.

Cited bearings are based on a previous survey and are for the determination of angles only.

All iron pins described as being set are 5/8" X 30" with a 1 1/4" I.D. cap stamped "M.P.B. S-6803".

The above description is the result of an actual survey made by Michael P. Berry, Ohio Registered Surveyor No. 6803, on September 23, 2004.

Approved - Mathematically Hocking County Engineer's Office

BY JUB DATE 1-24-05

Michael P. Berry

4,000

(6-24-03)

Know all Men by these Mresents

That EVELYN MAY AYERS, widow and unmarried, the grantor, of Perry Township

in consideration of One Dollar and other valuable consideration-----

to her in hand paid by DIANE B. WHEELER, the grantee.

whose address is Rural Route # 1, Stoutsville, Ohio 43154
do es hereby Grant, Bargain, Sell and Convey
to the said Diane B. Wheeler,

assigns forever, the following described Real Estate, situate in the Tof Perry, in the County of Hocking and State of Ohio.

her heirs and Township

Being a part of Section 14, Township II, Range 19, bounded and described as follows:

Beginning at a point in the center line of Stump Run Road on the North line of the Southeast Quarter of said section; thence East, passing an Iron pin at 31.15 feet, 1,233.20 feet to an Iron pin; thence South 2° 55' West 346.5 feet to an Iron pin; thence West, passing an iron pin at 1,234.27 feet, 1,255.62 feet to a point in the center line of said road; thence North 17° 43' East 203.48 feet to a railroad spike; thence North 8° 10' West 153.80 feet to the place of beginning, containing 9.74 acres, more or less.

The foregoing description is based upon a survey made by Dumond, Sifford and Associates, Professional Surveyors and Engineers, on November 21, 1968.

The premises are the same lands conveyed to Anthony James Ayers and Evelyn May Ayers by Marabelle Higgins by deed dated September 13, 1967, recorded in Vol. 122, Page 377, Hocking County Deed Records, and therein described as follows:

Being a part of Section 14, Township II, Range 19, beginning at a stone on the West side of Stump Rum Road, the Northeast corner of a 1/2 acre tract of land owned by Shirley Bailey; thence along the South line of lands owned by Linza Belcher in an Easterly direction approximately 77 rods to a stone; thence in a Southerly direction along the West line of lands owned by Roy Notestone approximately 21 rods to a stone; thence in a Westerly direction approximately 80 rods to a stone in the West side of the Stump Rum Road; thence along the West side of Stump Rum Road a Northerly direction approximately 21 rods to the place of beginning, containing 10 acres, more or less.

EXCEPTING from this conveyance, however, the gas, oil and gas storage rights as here-tofore excepted and reserved by Lemuel McNichols in his deed appearing of record in Vol. 98, Page 600, Hocking County Deed Records, to which instrument reference is hereby made.

Last Transfer: Deed Record Volume 153, Page 172, Hocking County Recorder's office,

and all the Estate. Right. Ditte and Interest of the said grantor in and to said premises; To have and to hold the same, with all the privileges and appurtenances thereunto belonging, to said grantee , her heirs and assigns forever.

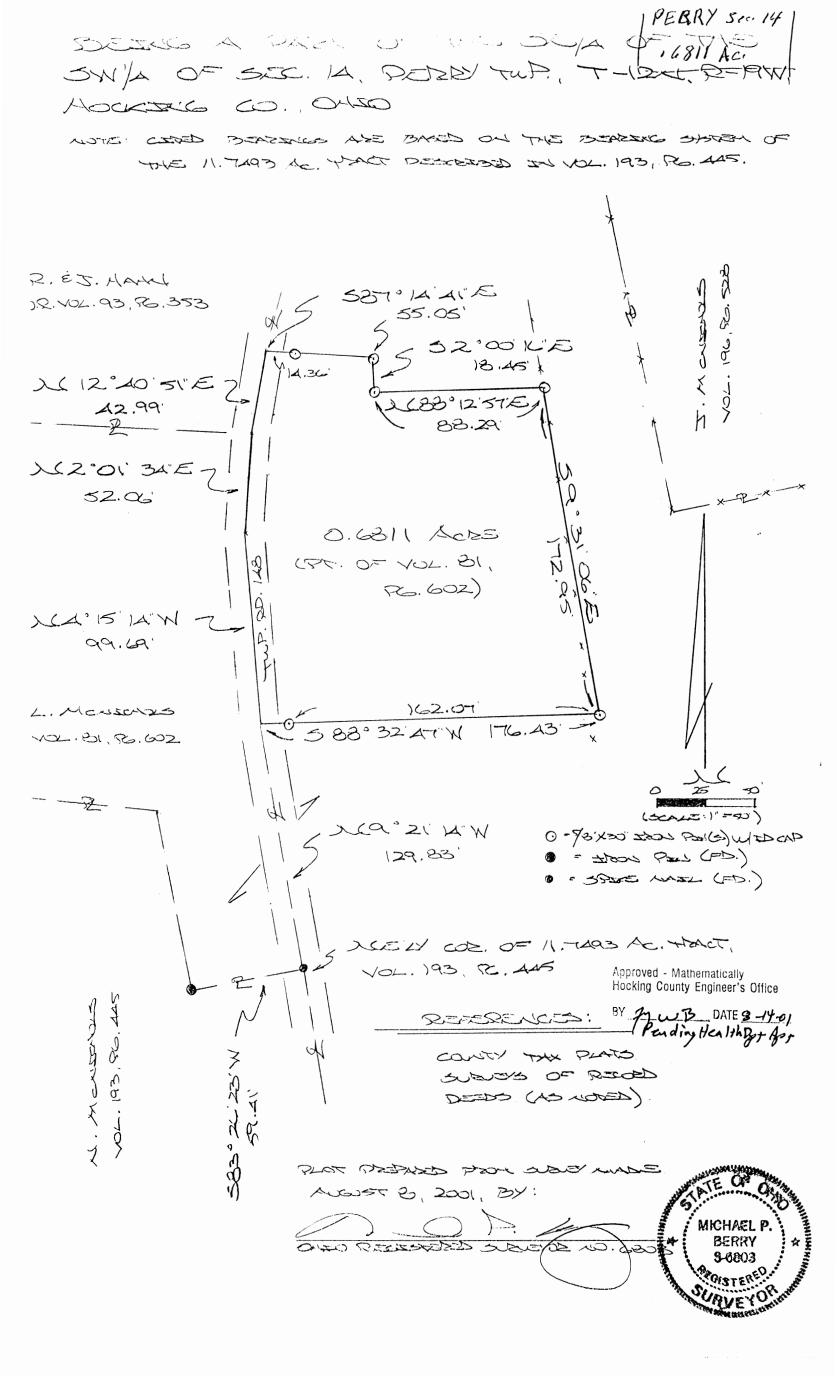
And the said Evelyn May Ayers

do es hereby Covenant and Warrant that the title so conveyed is Clear, Bree and Unincombered, and that she will Defend the same against all lawful claims of all persons whomsoever. Except legal highways; except as hereinbefore provided in the natter of gas, oil and gas storage rights; and excepting taxes for the year 1977 and thereafter, for which taxes an adjustment has been made between the parties and which the grantee, therefore, assumes and agrees to pay.

BY THE HOCKING COUNTY

ENCINEER'S OFFICE

FOR TAX MAPPING



DESCRIPTION OF SURVEY FOR THE STUMP RUN TABERNACLE

Being a part of a tract of land last transferred in Vol. 81, Pg. 602, Hocking Co. Deed Records, situated in the SE 1/4 of the SW 1/4 of Sec. 14, Perry Twp., T-12N, R-19W, Hocking Co., Ohio, and being more particularly described as follows:

Beginning, for reference, at a spike nail found in the center of Twp. Rd. No. 148, said pin being the northeasterly corner of the 11.7493 Ac. tract described in Vol. 193, Pg. 445, and being referenced by an iron pin found which bears S 83 degrees 26' 23" W a distance of 59.41 ft.;

Thence, with said Twp. road, N 9 degrees 21' 14" W a distance of 129.83 ft. to a point, said point being the principal place of beginning for the tract herein described;

Thence with the center of said Twp. Rd. 148 the following three (3) courses:

- 1) N 4 degrees 15' 14" W a distance of 99.69 ft. to a point;
- 2) N 2 degrees 01' 34" E a distance of 52.06 ft. to a point;
- 3) N 12 degrees 40' 51" E a distance of 42.99 ft. to a point;

Thence leaving Twp. Rd. 148 and with new lines the following five (5) courses:

- 1) S 87 degrees 14' 41" E, passing an iron pin set at 14.36 ft., going a total distance of 55.05 ft. to an iron pin set;
 - 2) S 2 degrees 00' 16" E a distance of 18.45 ft. to an iron pin set;
 - 3) N 88 degrees 12' 57" E a distance of 88.29 ft. to an iron pin set;
 - 4) S 9 degrees 31' 06" E a distance of 172.95 ft. to an iron pin set;
- 5) S 88 degrees 32' 47" W, passing an iron pin set at 162.07 ft., going a total distance of 176.43 ft. to the principal place of beginning, containing 0.6811 acre, more or less, and being subject to the right-of-way of Twp. Rd. No. 148 and all valid easements.

Cited bearings are based on the bearing system of the 11.7493 Ac. tract described in Vol. 193, Pg. 445.

All iron pins described as being set are 5/8" X 30" with an attached plastic identification cap.

The above description is the result of an actual survey made by Michael P. Berry, Ohio Registered Surveyor No. 6803, on August 8, 2001.

nved - Mathematically Ling County Engineer's Office

DATE 8-N-01

Michael P. Berry

#6803

BETWO A PART OF THE SE'N OF THE SWIN OF SEC. IN, PEDEY TUP, T-124, R-19W, HORITICO CO., OHTO NOVE: CETTED DEPORTED DE PAREZ ON THE BEARDUS SYSTEM OF THE 11.743 AC. WART DESCRIPTION IN VOL. 193, PG. ALS. CONDITIONAL APPROVAL/ TRANSFER Not to be used as A victored - Mathematically Hocking County Engineer's Office separate building site or transferred as an independent RY 71 55 DATE 5-31-01 parcel in the future without Planning Commission and/or N. MCNEHOLS Health Department approval VOL. 193, RS. AAS R. ÉG. MUELLE VOL. 126, PG. 597 0.7813 Ac. USCHETSOM. MY (St. 0= VOL. 193, RG. AAS) 100-131 126-631 0 7(82, 20, 12, M (SCALE: 11=0) 15.40 457.65 0=90"XD" 50x Poich w/5D T. EC. MCNICHOLS • - 1200 850 (FL.) 02.94,96.631 SE COZ. 11.7493 Ac. REFERENCES: WEACT, VOL. 193, RG. AAS COUTY TAX PLATS DEVEYS OF RECUED PLAT PESPICED DESM SUBJECT MADE (DEDOS CAS COUED) MARCH 23, 2001, 37: EUSD. COLO SIVENZE COLO

DESCRIPTION OF SURVEY FOR MR. TIM McNICHOLS

Being a part of the 11.7493 Ac. tract described in Vol. 193, Pg. 445, Hocking Co. Deed Records, situated in the SE 1/4 of the SW 1/4 of Sec. 14, Perry Twp., T-12N, R-19W, Hocking Co., Ohio, and being more particularly described as follows:

Beginning at a point in the center of Twp. Rd. No. 148, said point being the SE corner of said 11.7493 Ac. tract;

Thence, with the south line of said tract, N 85 degrees 59' 15" W, passing an iron pin found at 15.40 ft., going a total distance of 457.65 ft. to a point;

Thence with a series of new lines the following three (3) courses:

- 1) N 59 degrees 11' 00" E, passing an iron pin set at 11.89 ft., going a total distance of 99.31 ft. to an iron pin set;
 - 2) N 81 degrees 42' 07" E a distance of 251.29 ft. to an iron pin set;
- 3) S 68 degrees 49' 12" E, passing an iron pin set at 98.71 ft., going a total distance of 120.19 ft. to a point in the center of Twp. Rd. No. 148;

Thence, with the center of said Twp. road, S 7 degrees 53' 48" E a distance of 76.46 ft. to the place of beginning, containing 0.7813 acre, more or less, and being subject to the right-of-way of Twp. Rd. No. 148 and all valid easements.

Cited bearings are based on the bearing system of the 11.7493 Ac. tract described in Vol. 193, Pg. 445.

All iron pins described as being set are 5/8" X 30" with an attached plastic identification cap.

The above description is the result of an actual survey made by Michael P. Berry, Ohio Registered Surveyor No. 6803, on March 23, 2001.

Approved - Mathematically Hocking County Engineer's Office

RY 1455 DATE 5-3-01

CONDITIONAL APPROVAL/ TRANSFER Not to be used as separate building site or transferred as an independent parcel in the future without Planning Commission and/or Health Department approval Michael P. Berry

BEING A PART OF THE SELA OF THE SWA OF SEC. IA. PERRY TUD., T-124, R-19W, MOCKETUG CO., OHTO MORE CERTS DEARBORS ARE DANCE ON THE BEARDING OFFICE OF THE 11. TAB AL. TRACT DESCRIBED IN VOL. 193, PG. AAR. NEW COR. OF THE SEX OF THE SWILL OF SIEC. LA, THEN, R-19W N. EB. WOLFENGER VOL. 188,56.342 VOL. 211, 86.597 R. EJ. HAM 08. 401.93, 82. 353 5.3248 ACA=S (St. 0= VOL. 81, 96.602) (& 1'=/00') 40 CEX'88=0 (.CE) 35C2 PDS (FD.) L. MCKITCHIS · = = = ((D.) VOL. 81, 76.602 160°45 31"W REFIERENCES: 123.93 ~ X(87° 57' 57"W 522.22 COULTY YXX PLACE SUBJECT OF RECORD DEEDS (AS MORE) W. MCUZCHOYS (1P(3) BENZS 53°37'A3'W VOL. 193,36, AAS 0.17' For cor.) CONDITIONAL APPROVAL/ ZAM YOUSH MOST COUNTY MADE TRANSFER Not to be used as 100000352 20,1998; BY: separate building site or Approved - Mathematically transferred as an independent Hocking County Engineer's Office parcel in the future without CON SOPUSAC CECTAZER COMO BY 1-14-89 Planning Commission and/or Health Department approval

DESCRIPTION OF SURVEY FOR MR. NORMAN McNICHOLS

Being a part of a tract of land last transferred in Vol. 81, Pg. 602, Hocking Co. Deed Records, situated in the SE 1/4 of the SW 1/4 of Sec. 14, Perry Twp., T-12N, R-19W, Hocking Co., Ohio, and being more particularly described as follows:

Beginning at an iron pin found on the NW corner of the SE 1/4 of the SW 1/4; Thence, with the north line of said quarter-quarter section, S 85 degrees 56' 28" E a distance of 641.43 ft. to an iron pipe found on the NW corner of the 2.000 Ac. tract described in O.R. Vol. 93, Pg. 353;

Thence, with the west line of said 2.000 Ac. tract, S 4 degrees 04' 34" W a distance of 201.64 ft. to an iron pipe found;

Thence, with a new line, S 3 degrees 37' 43" W a distance of 161.77 ft. to a point on the north boundary of the 11.7493 Ac. tract described in Vol. 193, Pg. 445, said point being referenced by an iron pin set which bears S 3 degrees 37' 43" W a distance of 0.17 ft.;

Thence with the north boundary of said 11.7493 Ac. tract the following two (2) courses:

1) N 80 degrees 45' 31" W a distance of 123.93 ft. to an iron pipe found;

2) N 87 degrees 57' 57" W a distance of 522.22 ft. to an iron pipe found on the west line of said SE 1/4 of the SW 1/4;

Thence, with said west line, N 4 degrees 28' 54" E a distance of 370.68 ft. to the place of beginning, containing 5.3248 acres, more or less, and being subject to all valid easements.

Cited bearings are based on the bearing system of the 11.7493 Ac. tract described in Vol. 193, Pg. 445.

All iron pins described as being set are 5/8" X 30" with an attached plastic identification cap.

The above description is the result of an actual survey made by Michael P. Berry, Ohio Registered Surveyor No. 6803, on November 28, 1998.

#6803

Approved - Mathematically Hocking County Engineer's Office

BY K FN DATE 1-14-49

CONDITIONAL APPROVAL/
TRANSFER Not to be used as separate building site or transferred as an independent parcel in the future without Planning Commission and/or Health Department approval



1.49

ROYER D.B.169

00

000

 ψ

57.45

30

STEPHEN

SITUATE IN THE N.W.Y4 OF SECTION 14, TIZN, RIGW, PERRY TOWNSHIP HOCKING COUNTY STATE OF OHIO SURVEY FOR: ROBERT SHORT ROBERT & VIRGINIA SHORT D.B. 119 Pg. 570

100.00

SECTION LINE SEC. 11

S 87°32' 05"E

53°25'28"W Min 579.14"

208ERT D.8,105

52,42,

20

S

N.E.CORNER N.W. YY OF SEC. 14 TIZN, RIGW

0.2295 ACRE

TRACT FOR CEMETERY
PURPOSES

PURPOSES

/"=20'

N 87°32'05"W 100,00'

ROBERT ShORT D.B. 105 Pg 499

MOTE:
BEARINGS DERIVED
FROM PERINDISSURVEYS
AND AEG FOE CETER:
MINATION OF ANGLES
ONLY.

** Approved · Mathematically
Hocking County Engineer's office
By H Date 6-18-93

***FOR Cornetery Only

ED.CAP STAMPED
"SEYMOUR & ASSUC" SET

= IRON PIPE FOUND
- POINT

A: 56" IRON PIN W/ PLASTIC

REFERENCES:

DEEDS AS NOTED

COUNTY TAX MAPS

PREVIOUS SURVEYS

EXISTING MONUMENTS

EXHIBIT "A"

Being a part of the tract of land that is now or formerly in the name of Robert Short as recorded in Deed Book 105 at page 499, Hocking County Recorder's Office, said tract being situated in the northwest quarter of Section 14, T12N, R19W, Perry Township, Hocking County, State of Ohio and being more particularly described as 'follows:

Beginning, for reference, at the northeast corner of the northwest quarter of Section 14;

Thence along the north line of said section, North 86 degrees 34 minutes 32 seconds West a distance of 579.14 feet to a point;

Thence leaving said north line, South 03 degrees 25 minutes 28 seconds West a distance of 10.33 feet to a 5/8" iron pin with a plastic identification cap set for the principal place of beginning of the tract herein described;

Thence South 03 degrees 57 minutes 45 seconds West a distance of 100.00 feet to a 5/8" iron pin with a plastic identification cap set;

Thence North 87 degrees 32 minutes 05 seconds West a distance of 100.00 feet to a 5/8" iron pin with a plastic identification cap set on the grantor's west line;

Thence along said west line, North 03 degrees 57 minutes 45 seconds East a distance of 100.00 feet to an iron pipe found;

Thence leaving said west line, South 87 degrees 32 minutes 05 seconds East a distance of 100.00 feet to the principal place of beginning, containing 0.2295 acre, more or less, and subject to all easements of record.

All 5/8" iron pins with plastic identification caps set are stamped "Seymour & Associates".

The bearings used in the above described tract were derived from a previous survey and are for the determination of angles only.

The above described tract was surveyed by George F. Seymour, Ohio Professional Surveyor No. 6044, June 10, 1993.

*Approved · Mathematically
Hosking County Engineer's office
By 14 Date 5-18-97

** For Cometary Only

DESCIPPION: Situated in the Sloke of Ohio. Country of Hocking, Township of Perry being a part of the West Italf of Section No. 14, 7. 12, R. 19, and bounded as follows:

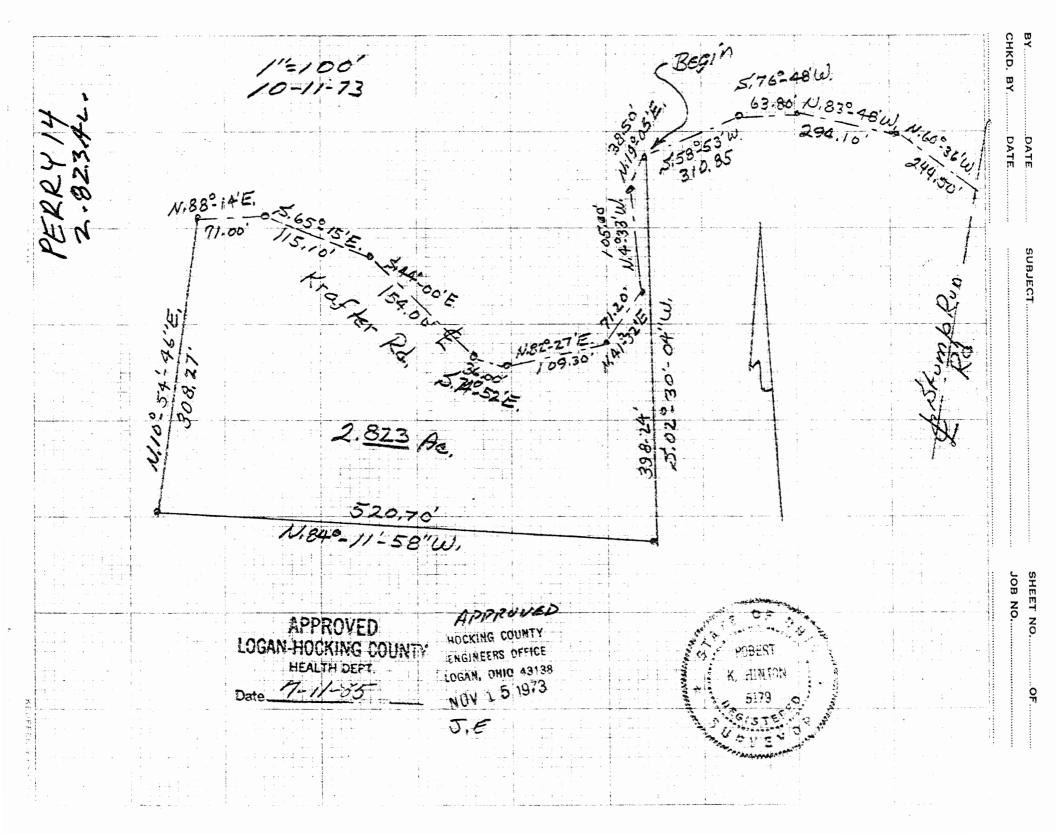
Beginning at a railroad spike in the center line of Stump Run Road, at the Southeast corner of a 10,301 acre tract of land, now owned by Raymond M. Mauller said spike bears, 2.70-31W. 505.35 Ft. From arcillroad spike located where the center line of said skump Trun Road intersects the center line of Krafler Road No. 163, thence continuing with the existing center line of stump Run Road, 3.12-11W, 292.87 Ft. to a railroad spike, thence loaving said road, N. 842-12'-30'W, 1336, 64 ft. to an iron pin (passing an iron finat 11.10 ft.). Thence N. 42-26'E. 292.21 ft. to a iron fence post, thence 5.842-11'-58'E, 132000ft.

Containing 8.9049 acres, more or lers.

Survey for: Wayne Cupler and Hagel Antes

APPROVED
HOCKING COUNTY ENGINEER'S OFFICE
DATE
BY





DESCRIPTION: Situated in the State of Ohro, County, of Hocking, Township of Perry, being a part of the West Half of Section No. 14, T.12, R. 19, and bounded as follows:

Baginning at a nail in the center line of the
Existing Ki-after Road, said nail bears, N.60°36W.
244.50 ft., N.83°-48'W. 194.10 ft. 8.76°-48'W., 63.80

ft., and 8.58°-53'W. 310.85 ft. from a railroad
Spike, located where the center line of said
Krafter Road, intersects the center line of
Stump Bon Road, thence 5.02° 30'-04"W.
398.24 ft. to a post, thence N.84°-11'-58"W.
520.70 ft. to a point in the existing center
line of the Ki-after Road, thance with the
following eight (8) courses along the existing
center line of said Ki-after Road, N.88°-14'E.
71.00 ft., S.65°-15'E, 115.10 ft., S.44°-00'E, 154.00
ft., S.74°-52'E, 36.00 ft., N.82°-27'E, 109.30 ft.,
N.41°-32'E, 71.20 ft., N.4°-33'W. 105.00 ft., N.19°05'E.
38.50 ft. to the beginning.

Containing 2.823 acres, more of less.

Part of the First Tract of Dead Vol. 145,
Pg. 221 - Dallas E. McNichols

APPROVED
LOGAN-HOCKING COUNTY
HEALTH DEPT.
Date 7-11-83



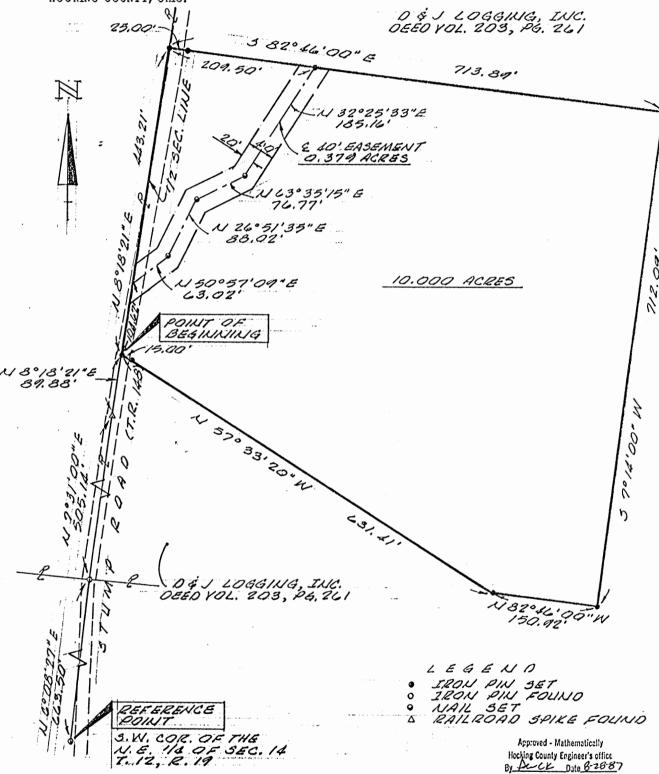
VISTA SURVEYING SERVICES, INC. Professional Land Surveyors

20525 Buena Vista Road Rockbridge, Ohio 43149

Tele. (614) 969-4101

PLAT OF SURVEY

SITUATED IN THE STATE OF OHIO, COUNTY OF HOCKING, TOWNSHIP OF PERRY AND BEING A PART OF A 120.0 ACRE PARCEL OF LAND LOCATED IN THE NORTH HALF OF THE NORTHEAST QUARTER AND THE NORTH HALF OF THE SOUTHWEST QUARTER OF THE NORTHEAST QUARTER OF SECTION JA, TOWNSHIP 12, RANGE 19 AS CONVEYED TO D AND J LOGGING, INC. IN DEED VOLUME 203, PAGE 261, ALL RECORDS OF THE RECORDER'S OFFICE, HOCKING COUNTY, OHIO.



The bearing system for this plat is based on the Raymond M. and Goldie Mueller parcel as recorded in Deed Volume 147, Page 660.

All Iron Pins set are 3/4 inch (inside diameter) iron pipe with plastic identification caps unless otherwise noted.

Segret Segret State Stat

I hereby certify that this plat was prepared from an actual field survey of the premises in Aug. of 1987 and from existing public records and that said plat correctly shows the limits of the parcel to be conveyed.

This certification was made by me on this 240 day of August, 1987.

Jungh. Cassell

Jerry L. Cassell, Registered Surveyor No. 6378

0 50 100 200 86A4E: 14=100' Reduced Copy

DESCRIPTION OF A 10,000 ACRE PARCEL OF LAND

Situated in the State of Ohio, County of Hocking, Township of Perry, and being a part of a 120.0 acre parcel of land located in the north half of the northeast quarter and the north half of the southwest quarter of the northeast quarter of Section 14, Township 12, Range 19, as conveyed to D and J Logging, Inc. (hereinafter referred to as "Grantor") in Deed Volume 203, Page 261, all records of the Recorder's Office, Hocking County, Ohio and being more particularly described as follows:

Commencing for reference at an iron pin found, said iron pin being the southwest corner of the northeast quarter of Section 14, Township 12, Range 19;

Thence N 6° 08' 27" E along the westerly line of the northeast quarter of said section a distance of 663.50 feet to an iron pin found, said iron pin being the Grantor's southwesterly property corner and in the center of Stump Road (Township Road 148);

Thence continuing with the westerly line of said quarter section and the Grantor's westerly property line N 7° 31' 00" E a distance of 505.14 feet to a railroad spike found in the center of Stump Road;

Thence continuing with the westerly line of said quarter section and the Grantor's westerly property line N 8° 18' 21" E a distance of 89.88 feet to an iron pin set, said iron pin being in the westerly side of Stump Road and the true POINT OF BEGINNING for the parcel herein described;

Thence continuing N 8° 18′ 21″ E with the westerly line of said quarter section and the Grantor's westerly property line a distance of 443.21 feet to an iron pin set, said iron pin being near the west side of Stump Road and the northwesterly corner of the parcel herein described;

Thence leaving the westerly line of said quarter section and through the Grantor's lands the following four (4) courses:

- 1) S 82° 46' 00" E a distance of 713.89 feet to an iron pin set (passing an iron pin set at 25.00 feet and an iron pin set at 209.50 feet);
- 2) S 7° 14' 00" W a distance of 712.09 feet to an iron pin set;
- 3 N 82° 46' 00" W a distance of 150.92 feet to an iron pin set;
- 4) N 57° 33' 20" W a distance of 631.41 feet (passing an iron pin set at 616.41 feet) to the point of beginning, containing 10.000 acres, more or less, and subject to all legal easements and rights of way of record.

The bearing system for this description is based on the Raymond M. and Goldie Mueller parcel as recorded in Deed Volume 147, Page 660.

All iron pins set are 3/4 inch diameter iron pipe with plastic identification caps unless stated otherwise.

This description was prepared on August 26, 1987 by Jerry L. Cassell, Registered Surveyor No. 6378 for Vista Surveying Services, Inc. and is based on an actual field survey of the premises and existing public records.

Approved - Mathematically

Hocking County Engineer's office

By Fe CK Date 8.28.87

DESCRIPTION OF AN EASEMENT FOR ENGRESS AND EGRESS

Situated in the State of Ohio, County of Hocking, Township of Perry, and being a part of a 120.0 acre parcel of land located in the north half of the northeast quarter and the north half of the southwest quarter of the northeast quarter of Section 14, Township 12, Range 19, as conveyed to D and J Logging, Inc. (hereinafter refered to as "Grantor") in Deed Volume 203, Page 261, all records of the Recorder's Office, Hocking County, Ohio and being a strip of land forty (40) feet in width, the centerline of which is more particularly described as follows:

Commencing for reference at an iron pin found, said iron pin being the southwest corner of the northeast quarter of Section 14, Township 12, Range 19;

Thence N 6° 08' 27" E along the westerly line of the northeast quarter of said section a distance of 663.50 feet to an iron pin found, said iron pin being the Grantor's southwesterly property corner and in the center of Stump Road (Township Road 148);

Thence continuing with the westerly line of said quarter section and the Grantor's westerly property line N 7° 31' 00" E a distance of 505.14 feet to a railroad spike found in the center of Stump Road;

Thence continuing with the westerly line of said quarter section and the Grantor's westerly property line N 8° 18' 21" E a distance of 194.50 feet to a point, said point being in the westerly side of Stump Road and the true POINT OF BEGINNING for the centerline of the easement herein described;

Thence leaving the westerly line of said quarter section and through the Grantor's lands the following four (4) courses:

- 1) N 50° 57' 09" E a distance of 63.02 feet to a nail set;
- 2) N 26° 51' 35" E a distance of 88.02 feet to a nail set;
- 3) N 63° 35' 15" E a distance of 76.77 feet to a nail set;
- 4) N 32° 25' 33" E a distance of 185.16 feet to an iron pin set, said iron pin being on the northerly line of the previously described 10.000 acre parcel and the point of termination for said easement, containing 0.379 acres, more or less, and subject to all legal easements and rights of way of record.

The bearing system for this description is based on the Raymond M. and Goldie Mueller parcel as recorded in Deed Volume 147, Page 660.

All iron pins set are 3/4 inch diameter iron pipe with plastic identification caps unless stated otherwise.

This description was prepared on August 26, 1987 by Jerry L. Cassell, Registered Surveyor No. 6378 for Vista Surveying Services, Inc. and is based on an actual field survey of the premises and existing public records.

Approved Methomatically

Hecking County Engineer's office

By CK Date 8-23-27

SITUATED IN THE STATE OF OHIO, COUNTY OF HOCKING Sectioning TOWNSHIP OF PERRY AND BEING PART OF A 37.01 ACRE PARCEL OF LAND IN THE S.E. 'IN OF THE S.W. 'IN OF SECTION IN TOWNSHIP 12, RANGE 19 AS CONVEYED TO LEMUEL MCNICHOLS IN D.B. BI, PG. GOZ, ALL RECORDS OF THE RECORDER'S OFFICE, HOCKING COUNTY, OHIO. NICHOLAS & MARY WOLFINGER O.B. 188, PA. 312 I.P. (SET) 5 85° 59' 15'E エベ (さんて) 446.93' ď 2.000 ACRES -I.P. (SET) I.P. (SET) 1185°59'15" W 416.41 N 2º 17'12'E 62.77' LEGEND SROW PIN SET I.P. (SET) 11 20°17'11"W RAILROAD SPIKE SET RAILROAD SPIKE FOUND R.R. SPK (SET) R.E. SPK (FNO) W.P. SPK. (SET) 0.054 AC. LEMUEL MONICHOLE D. B. BI, PG. GOZ 0 117º48'18"W Approved - Mathematically 219.50 Hocking County Engineer's office APPROVED By 11 AWI Date 12-10-85 R.R. SPK. (FND) OGAN-HOCKING COUNT) HEALTH DEPT. SUBDIVISION REGULATIONS WAIVED PENDING HEALTH DEPT. APPROVAL 181.88' DATE 12-10-85 R.R. SPK. (FNO) NAME OF TAXABLE PARTY. 100 200 SCALE: 1" = 100' THE BEARING SYSTEM FOR THIS PLAT IS BASED ON A SURVEY (UNRECORDED) BY JOSEPH C. N 0°40'00'E 374.48 ROMAN, RES. SURVEYOR NO. GAGI FOR NORMAN MEXICHOLS IN JUNE OF 1984 ALL I.P.'S SET ARE 3/4" (I.D.)
IRON PIPE WITH PLASTIC
IDENTIFICATION CAPS. 3 85°59'15'E 2561.02' P.R. SPK. (FNO) I HEREBY CERTIFY THAT THIS PLAT WAS PREPARED FROM AN ACTUAL FIELD SURVEY OF THE PREMISES ON DECEMBER 14, 1984 AND FROM EXISTING PUBLIC RECORDS AND THAT SAID PLAT CORRECTLY SHOWS THE LIMITS OF THE PARCEL 0 F TO BE CONVEYED. **JERRY** THIS CERTIFICATION WAS MADE BY ME ON 0.180121L THIS 24TH DAY OF DECEMBER, 1984. 5.2.3 ŋ Cashell LASSI CASSELL, REG. SURVEYOR NO. 6378

JERRY L.

SURVEYING SERVICES, INC.

PLAT

OF

SUKVEYPERRY 14

DESCRIPTION OF 2.000 ACRE PARCEL OF LAND

Situated in the State of Ohio, County of Hocking, Township of Perry and being part of a 37.01 acre parcel of land in the southeast quarter of the southwest quarter of Section 14, Township 12, Range 19 as conveyed to Lemuel McNichols in Deed Vol. 81, Page 602 (hereinafter refered to as "Grantor"), all records of the Recorder's Office, Hocking County, Ohio and being more particularly described as follows:

Commencing for reference at the southwest corner of Section 14, said corner being the southwest corner of the Betty and Robert W. Wagner 40 acre parcel as described in Deed Vol. 87, Page 239 and Deed Vol. 189, Page 855;

Thence S 85° 59' 15" E along the south line of Section 14 and the south property line of the aforementioned Wagner parcel and the south property line of the Norman McNichols 16.0 acre parcel of land as described in Deed Vol. 99, Page 296 a distance of 2561.02 feet to a railroad spike found in the centerline of Stump Road (T.R. 148), said railroad spike being the southeast corner of the aforementioned Norman McNichols parcel and the southwest corner of the Mildred I. Hartshorn 12 acre parcel as described in Deed Vol. 168, Page 585, Deed Vol. 186, Page 914, and Deed Vol. 188, Page 431;

Thence N 0° 40′ 00″ E with the centerline of Stump Road, the east property line of the aforementioned Norman McNichols parcel and the west property line of the aforementioned Hartshorn parcel a distance of 374.48 feet to a railroad spike found in the centerline of Stump Road;

Thence N 7° 53' 48" W and continuing along the centerline of Stump Road, the easterly property line of the Norman McNichols parcel, the easterly property line of the Grantor's 37.01 acre parcel of land, the westerly property line of the aforementioned Hartshorn parcel, the westerly property line of the Mildred I. Hartshorn 6.41 acre parcel of land as recorded in Deed Vol.188, Page 431 and Deed Vol.126, Page 631 and the westerly property line of the Raymond M. and Goldie J. Mueller 6.84 acre parcel as described in Deed Vol. 126, Page 597 a distance of 511.88 feet to a railroad spike found in the centerline of Stump Road;

Thence N 7° 48' 18" W continuing along the centerline of Stump Road, the westerly property line of the aforementioned Mueller parcel, and through the Grantor's lands a distance of 219.50 feet to a railroad spike set on the centerline of the aforementioned road; Thence N 2° 47' 42" E continuing along the centerline of Stump Road and through the Grantor's lands a distance of 62.77 feet to an iron pin set, said iron pin being the true POINT OF BEGINNING for the parcel herein described;

Thence leaving the centerline of Stump Road and through the Grantor's lands N 85° 59' 15" W a distance of 416.41 feet to an iron pin set, said iron pin being the southwesterly property corner of the parcel herein described;

Thence N 4° 00' 45" E and continuing through the Grantor's lands a distance of 201.82 feet to an iron pin set, said iron pin being on the Grantor's northerly property line and the northwesterly property corner of the parcel herein described;

Thence S 85° 59' 15" E along the Grantor's northerly property line and the southerly property line of the Nicholas and Mary Wolfinger 10.5 acre parcel as described in Deed Vol.188, Page 342 a distance of 446.93 feet to an iron pin set, said iron pin being the northeasterly property corner of the parcel herein described;

Thence S 12° 36' 42" W through the Grantor's lands a distance of 204.11 feet to the point of beginning, containing 2.000 acres, more or less, and subject to all legal easements and rights of way of record.

The bearing system for this description is based on a survey (unrecorded) by Joseph C. Roman, Registered Survyor No. 6461 for Norman McNichols in June of 1984.

All iron pins set are 3/4" (inside diameter) iron pipe with plastic identification caps.

This description was prepared on December 24, 1984 by Jerry L. Cassell, Registered Surveyor No. 6378 and is based on an actual field survey and existing public records.

Approved - Mathematically
Hecking County Engineer's office
By Dete 12-10-85

*SUBDIVISION REGULATIONS WAIVED * See Plat
PENDING HEALTH DEPT. APPROVAL

BY DATE 12-10-85

DESCRIPTION OF EASEMENT FOR INGRESS AND EGRESS

Situated in the State of Ohio, County of Hocking, Township of Perry and being A strip of land 30.00 feet in width through a 37.01 acre parcel of land in the southeast quarter of the southwest quarter of Section 14, Township 12, Range 19 as conveyed to Lemuel McNichols in Deed Vol. 81, Page 602 (hereinafter referred to as "Grantor"), all records of the Recorder's Office, Hocking County, Ohio and being more particularly described as follows:

Commencing for reference at the southwest corner of Section 14, said corner being the southwest corner of the Betty and Robert W. Wagner 40 acre parcel as described in Deed Vol. 87, Page 239 and Deed Vol. 189, Page 855;

Thence S 85° 59' 15" E along the south line of Section 14 and the south property line of the aforementioned Wagner parcel and the south property line of the Norman 296 McNichols 16.0 acre parcel of land as described in Deed Vol. 99, Page 286 a distance of 2561.02 feet to a railroad spike found in the centerline of Stump Road (T.R. 148), said railroad spike being the southeast corner of the aforementioned Norman McNichols parcel and the southwest corner of the Mildred I. Hartshorn 12 acre parcel as described in Deed Vol. 168, Page 585, Deed Vol. 186, Page 914, and Deed Vol. 188, Page 431;

Thence N 0° 40' 00" E with the centerline of Stump Road, the east property line of the aforementioned Norman McNichols parcel and the west property line of the aforementioned Hartshorn parcel a distance of 374.48 feet to a railroad spike found in the centerline of Stump Road;

Thence N 7° 53' 48" W and continuing along the centerline of Stump Road, the easterly property line of the Norman McNichols parcel, the easterly property line of the Grantor's 37.01 acre parcel of land, the westerly property line of the aforementioned Hartshorn parcel, the westerly property line of the Mildred I. Hartshorn 6.41 acre parcel of land as recorded in Deed Vol.188, Page 431 and Deed Vol.126, Page 631 and the westerly property line of the Raymond M. and Goldie J. Mueller 6.84 acre parcel as described in Deed Vol. 126, Page 597 a distance of 511.88 feet to a railroad spike found in the centerline of Stump Road;

Thence N 7° 48' 18" W and continuing along the centerline of Stump Road, the westerly property line of the aforementioned Mueller parcel, and through the Grantor's lands a distance of 219.50 feet to a railroad spike set on the centerline of the aforementioned road, said railroad spike being the true POINT OF BEGINNING for the easement herein described:

Thence leaving the centerline of Stump Road, N 29° 17' 11" W through the Grantor's lands a distance of 75.11 feet to a point on the southerly property line of the parcel to be conveyed, said point being the termination of the herein described easement and bears N 85° 59' 15" W a distance of 40.00 feet from an iron pin set at the southeasterly property corner of the parcel to be conveyed, containing 0.054 acres, more or less, and subject to all legal easements and rights of way of record.

The bearing system for this description is based on a survey (unrecorded) by Joseph C. Roman, Registered Survyor No. 6461 for Norman McNichols in June of 1984.

All iron pins set are 3/4" (inside diameter) iron pipe with plastic identification caps.

This description was prepared on December 24, 1984 by Jerry L. Cassell, Registered Surveyor No. 6378 and is based on an actual field survey and existing public records.

Approved - Mathematically

Hocking County Engineer's office

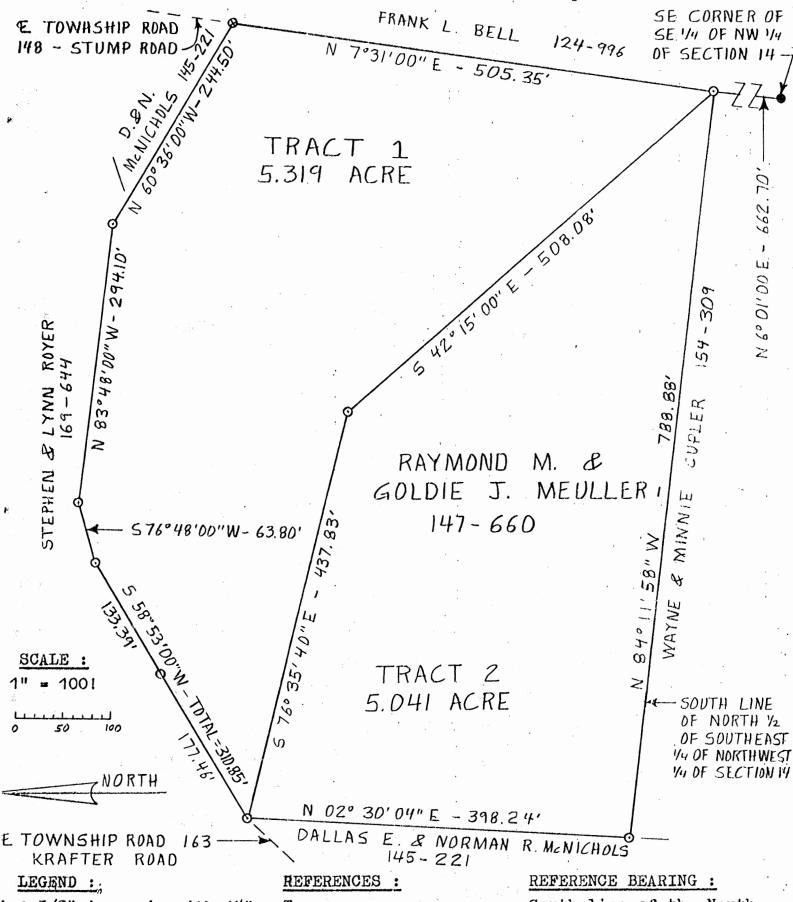
*SUBDIVISION REGULATIONS WAIVED

PENDING HEALTH DEPT. APPROVAL BY FIT DATE 12-10-85

* SEE PLAT

FOR RAYMOND MEULLER

Situated in Perry Township, Hocking County, Ohio; being a part of the North half of the Southeast quarter of the Northwest quarter of Section 14.



⊙ 5/8" iron pin with 1%" plastic I. D. cap set

1%" iron pipe found

railroad spike found

Tax maps Deed descriptions Previous surveys Existing monumentation Existing public roads

South line of the North half of the Southeast quarter of the Northwest quarter of Section 14 as North 84 11 58" West.

LARRY P.

GERSTNER

I hereby certify that an actual survey was made under my supervision of premises shown hereon on the 11th day of April, 1984 and that the preton correct representation of the premises as described by said survey.

Surveyor No. 6344 Registered

Approved - Mathematically Hocking County Engineer's office By A FN Date 4-13-84

Survey by:

EARTH WORKS - Surveying, Engineering, & Constr 119 West Main Street, Logan, Ohio 43138 38

SURVEY DESCRIPTION OF 5.319 ACRE TRACT #1 FOR RAYMOND MEULLER

Situated in Perry Township, Hocking County, Ohio; being a part of the North half the Southeast quarter of the Northwest quarter of Section 14, Township 12, Range 19, and being more particularly described as follows:

Commecing at a 14" iron pipe found at the Southeast corner of the Southeast quarter of the Northwest quarter of said Section 14; thence North $6^{\circ}01'00"$ East a distance of 662.70 feet to a 5/8" iron pin set next to a damaged railroad spike found in the center of Township Road 148, Stump Road, and being the point of Beginning of the tract of land to be described; thence with the center of said Township Road 148 North 7031'00" East a distance of 505.35 feet to a railroad spike found at the intersection of Township Roads 148 and 163; thence leaving said Township Road 148 and continuing with the center of Township Road 163, Krafter Road, the following four bearings and distances North $60^{\circ}36'00"$ West a distance of 244.50 feet to a 5/8" iron pin set; thence North 83°48'00" West a distance of 294.10 feet to a 5/8" iron pin set; thence South 76°48'00" West a distance of 63.80 feet to a 5/8" iron pin set; thence South 58°53'00" West a distance of 310.85 feet to a 5/8" iron pin set and passing a 5/8" iron pin set at a distance of 133.39 feet; thence leaving said Township Road 163 South 76°35'40" East a distance of 437.83 feet to a 5/8" iron pin set; thence South 42°15'00" East a distance of 508.08 feet to the point of beginning containing 5.319 acres more or less, subject to the public easements of said Stump Road and Krafter Road and any private easements

The above 5.319 acre survey is intended to describe part of a 10.301 acre tract of land belonging to Raymond M. and Goldie J. Meuller, deed reference-Volume 147, Page 660, Hocking County Recorder's Office. This survey was based upon information obtained from tax maps, deed descriptions, previous surveys, existing monumentation, and existing public roads. The reference bearing for this survey is the South line of the North half of the Southeast quarter of the Northwest quarter of said Section 14 as North 84°11'58" West. All iron pins set by this survey are capped by a 1½" plastic I.D. cap. The above described property was surveyed by Larry P. Gerstner, Ohio Registered Surveyor No. 6344, on April 11, 1984.

Approved - Mathematically
Hocking County Engineer's office
By Proventing Date 4-13-84



Larry P. Gerstner

Survey by: EARTH WORKS - Surveying, Engineering & Construction 119 West Main Street Logan, Ohio 43138 385-4260

SURVEY DESCRIPTION OF 5.041 ACRE TRACT #2 FOR RAYMOND MEULLER

Situated in Perry Township, Hocking County, Ohio; being a part of the North half of the Southeast quarter of the Northwest quarter of Section 14, Township 12, Range 19; and being more particularly described as follows:

Commencing at a 1½" iron pipe found at the Southeast corner of the Southeast quarter of the Northwest quarter of said Section 14; thence North 6°01'00" East a distance of 662.70 feet to a 5/8" iron pin set next to a damaged railroad spike found in the center of Township Road 148, Stump Road, and being the point of Beginning of the tract of land to be described; thence with the South line of the North half of the Southeast quarter of the Northwest quarter of said Section 14 North 84°11'58" West a distance of 788.88' to a 5/8" iron pin set; thence North 02°30'04" East a distance of 398.24 feet to a 5/8" iron pin set in the center of Township Road 163, Krafter Road; thence South 76°35'40" East a distance of 437.83 feet to a 5/8" iron pin set; thence South 42°15'00" East a distance of 508.08 feet to the point beginning containing 5.041 acres more or less, subject to the public easements of said Stump Road and Krafter Road and any private easements of record.

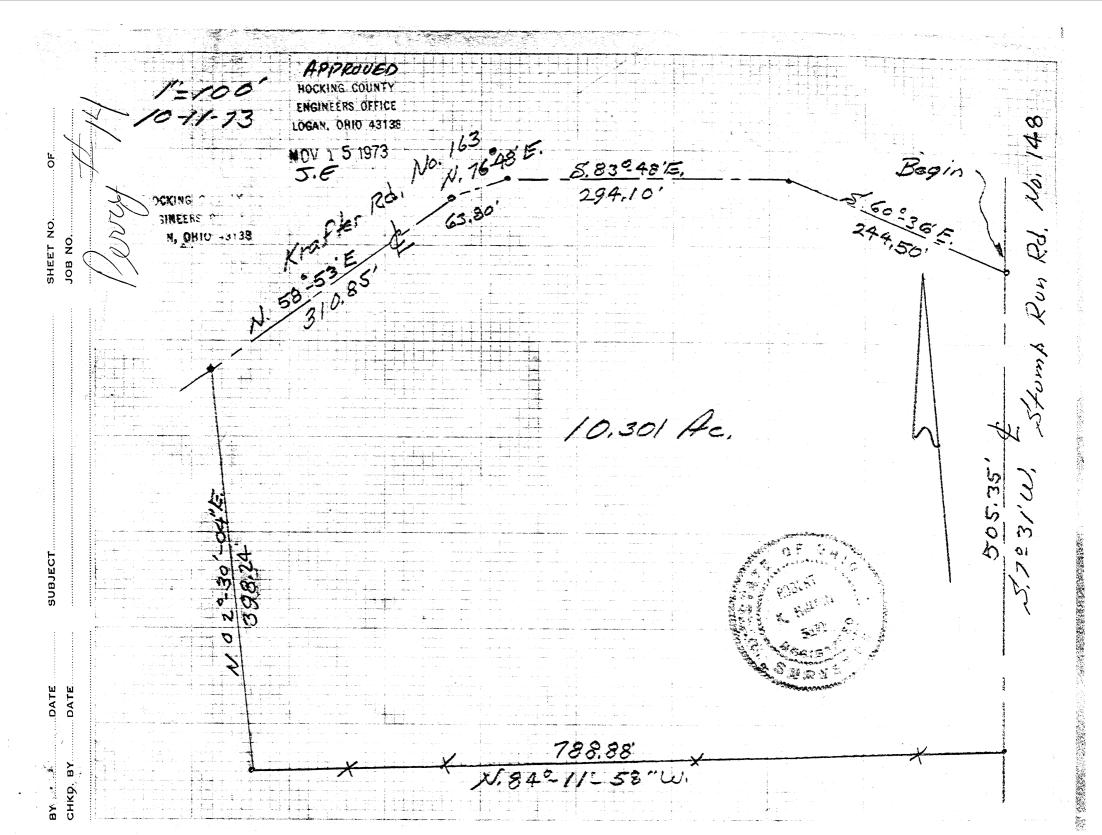
The above 5.041 acre survey is intended to describe part of a 10.301 acre tract of land belonging to Raymond M. and Goldie J. Meuller, deed reference Volume 147, Page 660, Hocking County Recorder's Office. This survey was based upon information obtained from tax maps, deed descriptions, previous surveys, existing monumentation, and existing public roads. The reference bearing for this survey is the South line of the North half of the Southeast quarter of the Northwest quarter of said Section 14 as North 84°11'58" West. All iron pins set by this survey are capped by a 1½" plastic I.D. Cap. The above described property was surveyed by Larry P. Gerstner, Ohio Registered Surveyor No.6344, on April 11, 1984.

Approved - Mathematically
Hocking County Engineer's office

By #FAY




Larry P. Verster



SCRIPTION: Situated in the State of This County of Hocking, Township of Parry, I being a part of the West Holfol Section No. 14, 7.12, 12.19, and bounded as to Hear Beginning at a rail road spike, located where the conter line of Krafter Road intersects the center line of Stump Run Road, thence with the existing center line of Stump Run Road, 5/7231W. 505.35 ft. to a railroad spike, thence N.84-11-50'W. 788.88 Ft. to a fence post, thence N. 022.30'-04"E. 398.24 ft, to a point in the existing conter line of Kraffer Road. thones with the following four (1) courses along the existing confer line oFsaid Kraffer Road, NIS8-53'E. 310.85ft. N.76 9 48'E, 63.80 ff 8.83 9 48'E, 294.10 ft. \$1.60°36'E. 244,50 Pt to the beginning. Containing 10.359 Ac, 10.301 acres 11101 = 01- 1655. Part of the First Tract of Decel Vol. 145 Pg. 221 - Dallas E. Mc Nichols

APPROVED
HOCKING COUNTY ENGINEER'S OFFICE
DATE
PY
RY
RY



12"Butternut Trac 0.777 Ac. 1'= 40' July 6-14 Burvey For 1 Dallas E. Mc Nichols & Norma R. Mc Nichols Grantass Alan D. Cohon & Linda E. Cohon APPROVED Robertk. Hinton Surveyor 5179

вү	DATE	SUBJECT	SHEET NO. OF
CHKD. BY	DATE		JOB NO.

DESCRIPTION: Situated in the State of Ohio, County of Hocking, Township of Party, being a part of the West Half of Bection No. 14, T. 12, R. 19, and bounded as Follows:

Beginning at a railroad spike located where the center line of Krafter Road intersects the center line of Stump Run Road, thence with center line of the said Krafter Road, the following two (2) courses, N.60°36 W. 244.50 Pt. to a nail, there N.83° 48'W. 33.26 Ft. to a nail thence leaving said road, N.420-16-34'E. 134.22 Faito a 14 inch Butternut Tree, thence N.81. 36-33'E 86.07 Ft. to a 12 inch Butternut Tree, thence 1.67°-51'-39"E. 108.48 Ft. to a railroad spike in the center line of Stump Run Road, thomas with the conter of said Stump Run Road, S. 9° 59'W. 172.10 For to the beginning.

Containing 0.777 & Fan acre, more or less.

Being all of the Decond Tract of Land, said to Contain 1.02 acra, recorded in Deed Vol. 145-221, How owned by Dallas E. Mc Nichols and Norma Pel Mc Nichols, Rt. 1 Laurelville, Ohio Grantess: Alan D. Cohon & Linda & Cohon

> Robert K. Hinton Luruayor 5179

Sec. 14 / Perry Twp.

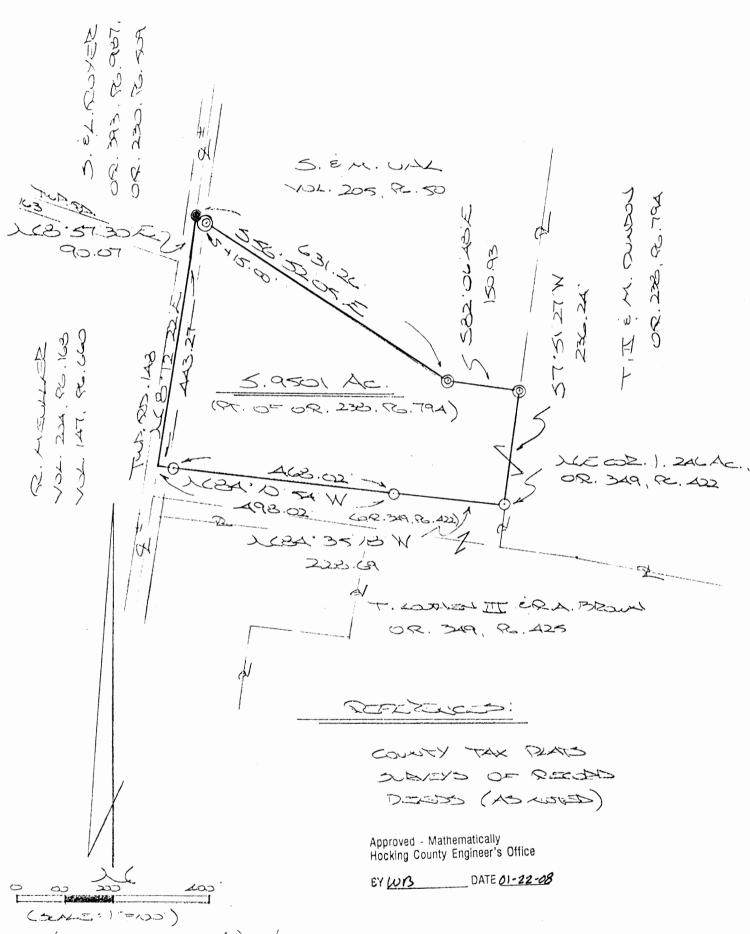
5.9501 Ac.

DEIXC A RAPE OF THE M/2 OF THE 5W/4 OF THE

NE'/4 OF SEC. IA PEDDY TUD. T-12M, Q-19W, MOCKETIG CO., OLITO

LOWER COMB PROPERTY AT PARTY OF THE PARTY LINE OF THE.

14 AS AMUBIC SO. 12'-D'W.



0 = 98 x30 320 PES (3) W/ 1/4.

PLATE IS OF STATES.
"MYS 3-6303"

· Jan John (FD)

(CD) 376 (CD.)

PLAT SOURCE BOOK SERVEY

(1-22.0g)

DESCRIPTION OF SURVEY FOR MR. THOMAS LOUTHEN III

Being a part of tract 2 of Vol. 238, Pg. 794, Hocking Co. Official Records, situated in the N ½ of the SW ¼ of the NE ¼ of Sec. 14, Perry Twp., T-12N, R-19W, Hocking Co., Ohio, and being more particularly described as follows:

Beginning at an iron pin set on the NE corner of the 1.246 Ac. tract described in O.R. Vol. 349, Pg., 422;

Thence with the north boundary of said tract the following two (2) courses:

- 1) N 84 degrees 35' 18" W a distance of 228.69 ft. to an iron pin set;
- 2) N 84 degrees 10' 54" W, passing an iron pin set at 468.02 ft., going a total distance of 498.02 ft. to a point on the west line of the N ½ of the SW ¼ of the NE ¼;

Thence with said west line and within the right-of-way of Twp. Rd. 148 the following two (2) courses:

- 1) N 8 degrees 12' 22" E a distance of 443.27 ft. to a point;
- 2) N 8 degrees 57' 30" E a distance of 90.07 ft. to a 5/8" iron pin found; Thence with the southerly boundary of the 10.000 Ac. tract described in Vol. 205, Pg.50, the following two (2) courses:
 - 1) S 56 degrees 52' 05" E, passing a 3/4" iron pipe found at 15.00 ft., going a total distance of 631.26 ft. to a 3/4" iron pipe found;
- 2) S 82 degrees 06' 48" E a distance of 150.93 ft. to a ¾' iron pipe found; Thence, with a new line, S 7 degrees 51' 27" W a distance of 236.24 ft. to the place of beginning, containing 5.9501 acres, more or less, and being subject to the right-of-way of Twp. Rd. 148 and all valid easements.

Cited bearings are based on the east line of Sec. 14 as running S 8 degrees 12' 50" W. All iron pins described as being set are 5/8" X 30" with a 1 1/4" plastic I.D. cap stamped "M.P.B. S-6803".

The above description is the result of an actual survey made by Michael P. Berry, Ohio Registered Surveyor No. 6803, on December 8, 2003.

Approved - Mathematically Hocking County Engineer's Office

EY WB DATE 01-22-08


Michael P. Berr

46803

MICHAEL BERRY & ASSOCIATES

Professional Land Surveyor
P.O.Box 71 - E.Hunter St. 385-3279 or (Res. 385-2500)
LOGAN , OHIO 43138

BELLAGO A PARET OF THE NW/A OF THE SE/A OF SEC. IA,
SELLAY TUP, T-12N, R-AW, MOCKENG CO., OMED



SEVISED: 6-29-93

DESCRIPTION OF SURVEY FOR ROBERT THURSTON

Being a part of a tract of land last transferred in Vol. 210, Pg. 825, Hocking Co. Deed Records, situated in the NW4 of the SE4 of Sec. 14, Perry Twp., T-12N, R-19W, Hocking Co., Ohio, and being more particularly described as follows:

Beginning at the intersection of the centerline of Twp. Rd. No. 148 with the north line of said NW% of the SE% of Sec. 14, said point being referenced by an iron pipe found on the NW corner of said quarter-quarter section which bears N 89° 00° 00° W a distance of 53.16 ft.;

Thence, with said north line, S 89° 00° 00" E, passing an iron pin set at 38.02 ft., going a total distance of 232.35 ft. to an iron pin set;

Thence, with a new line, S 1° 00 $^{\circ}$ 00 $^{\circ}$ W a distance of 346.05 ft. to an iron pin set on the south line of the tract of which this survey is a part;

Thence, with said south line, N 89° 00 $^{\circ}$ 00 $^{\circ}$ W a distance of 268.06 ft. to a R/R spike set in the center of Twp. Rd. 148;

Thence with the center of said township road the following five (5) courses:

- 1) N 18° 26' 13" E a distance of 62.98 ft. to a point;
- 2) N 18° 26' 13'' E a distance of 75,55 ft, to a point;
- 3) N 9° 59' 23" E a distance of 59,46 ft, to a point;
- 4) N 0° 46' 50" W a distance of 75.02 ft, to a point;
- 5) N 8° 02' 53" W a distance of 81.18 ft. to the place of beginning, containing 1.8414 acres, more or less, and being subject to the right-of-way of Twp. Rd. No. 148 and all valid easements.

Cited bearings are based on a previous survey and are for the determination of angles only.

All iron pins described as being set are $1/2^{\text{II}}$ X 30^{II} with an attached plastic identification cap.

The above description is the result of an actual survey made by Michael P. Berry, Ohio Registered Surveyor No. 6803, on February 19, 1993.

Approved - Mathematically
Hocking County Engineer's office
By M. C.L. Date 6-30-93

Michael P. Berry

DESCRIPTION OF 60.0 FT. WIDE EASEMENT

Being a non-exclusive 60.0 ft. wide easement for the purpose of ingress & egress across part of a tract described in Vol. 210, Pg. 825, said tract being situated in the NW4 of the SE4 of Sec. 14, Perry Twp., T-12N, R-19W, Hocking Co., Ohio. The centerline of said easement is described as follows:

Beginning at a point in the center of Twp. Rd. No. 148, said point being referenced by the southwest corner of the previously described 1.8414 acre tract bears S 18° 26' 13'' W a distance of 31.54 ft.;

Thence with said easement centerline the following two (2) courses:

- 1) N 60° 19' 20" E a distance of 58.78 ft, to a point;
- 2) N 42° 35' 20" E a distance of 313.43 ft. to a point of termination on the east line of said 1.8414 acre tract.

The above description is the result of an actual survey made by Michael P. Berry, Ohio Registered Surveyor No. 6803, on February 19, 1993.

Approved - Attachematical Approved - Attachematical Approved - Attachematical Approved Fig. 12 CK Date 6-30-93

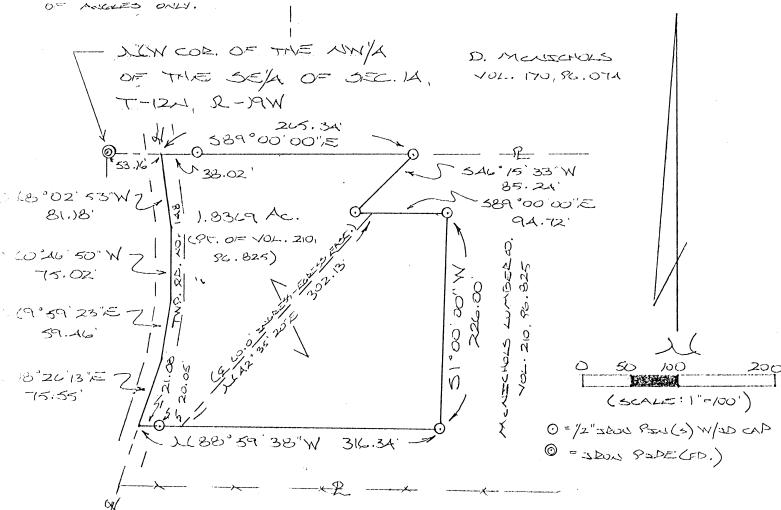
Michael P. Berry

MICHAEL BERRY & ASSOCIATES

Professional Land Surveyor P.O.Box 71 - E.Hunter St. 385-3279 or (Res. 385-2500) LOGAN , OHIO 43138

DEDAGO A PART OF THE NW/A OF THE SEA OF SEC. 14, EDAY TWP., T-12M, R-AW, MOCKENG CO., OMEO

CIVED BENESIKE AND BASED ON A SPENYOUS EVENEY AND ARE FOR THE DEVERYONING OF ANKENES ONLY.



REFERENCE:

COUNTY TAX PLATES SURVEYS OF RECURD DEEDS (AS NOTED)

ATE OF OXIN BERRY

Approved - Mathematically * Hocking County Engineer's office By L-W Date 4-1-93

SUBDIVISION REGULATIONS WAIVED * PENDING HEALTH DEPT. APPROVAL

DATE 4-1-93

SLAT PREPARED FROM SURVEY MADE

FED. 19, 1993, BY:

20 P. 10. 4803

SECULSED REVISED GURVEY 1-90-47-1-8414 Folder This Folder

DESCRIPTION OF SURVEY FOR ROBERT THURSTON

Being a part of a tract of land last transferred in Vol. 210, Pg. 825, Hocking Co. Deed Records, situated in the NW% of the SE% of Sec. 14, Perry Twp., T-12N, R-19W, Hocking Co., Ohio, and being more particularly described as follows:

Beginning at the intersection of the centerline of Twp. Rd. No. 148 with the north line of said NW% of the SE% of Sec. 14, said point being referenced by an iron pipe found on the NW corner of said quarter-quarter section which bears N 89° 00' 00" W a distance of 53.16 ft.;

Thence, with said north line, S 89° 00° 00° E, passing an iron pin set at 38.02 ft., going a total distance of 265.34 ft. to an iron pin set;

Thence, with a new line, S 46° 15° 33° W a distance of 85.24 ft. to an iron pin set;

Thence \$ 89° 00° 00° E a distance of 94.72 ft. to an iron pin set;

Thence S 1° 00' 00" W a distance of 226,00 ft, to an iron pin set;

Thence N 88° '59' 38" W, passing an iron pin set at 295.26 ft., going a total distance of 316.34 ft. to a point in the center of Twp. Rd. No. 148;

Thence with the center of said township road the following four (4) courses:

- 1) N 18° 26 $^{\circ}$ 13" E a distance of 75.55 ft. to a point;
- 2) N 9° 59 23 E a distance of 59.46 ft. to a point;
- 3) N 0° 46 $^{\circ}$ 50 $^{\circ}$ W a distance of 75.02 ft. to a point;
- 4) N 8° 02° 53" W a distance of 81.18 ft. to the place of beginning, containing 1.8369 acres, more or less, and being subject to the right-of-way of Twp. Rd. No. 148 and all valid easements.

Cited bearings are based on a previous survey and are for the determination of angles only.

All iron pins described as being set are $1/2"\ X\ 30"$ with an attached plastic identification cap.

The above description is the result of an actual survey made by Michael P. Berry, Ohio Registered Surveyor No. 6803, on February 19, 1993.

Approved - Mathematically
Hocking County Engineer's office
By Late 4-1-13

Michael P. Berry #6803

SUBDIVISION REGULATIONS WAIVED PENDING HEALTH DEPT. APPROVAL

BY P

DATE 4-1-93

DESCRIPTION OF 60,0 FT, WIDE EASEMENT

Being a non-exclusive 60.0 ft. wide easement for the purpose of ingress & egress across part of a tract described in Vol. 210, Pg. 825, said tract being situated in the NW4 of the SE4 of Sec. 14, Perry Twp., T-12N, R-19W, Hocking Co., Ohio. The centerline of said easement is described as follows:

Beginning at a point on the south line of the previously described 1.8369 acre tract, said point being referenced by the SW corner of said tract which bears N 88° 59' 38" W a distance of 41.13 ft.;

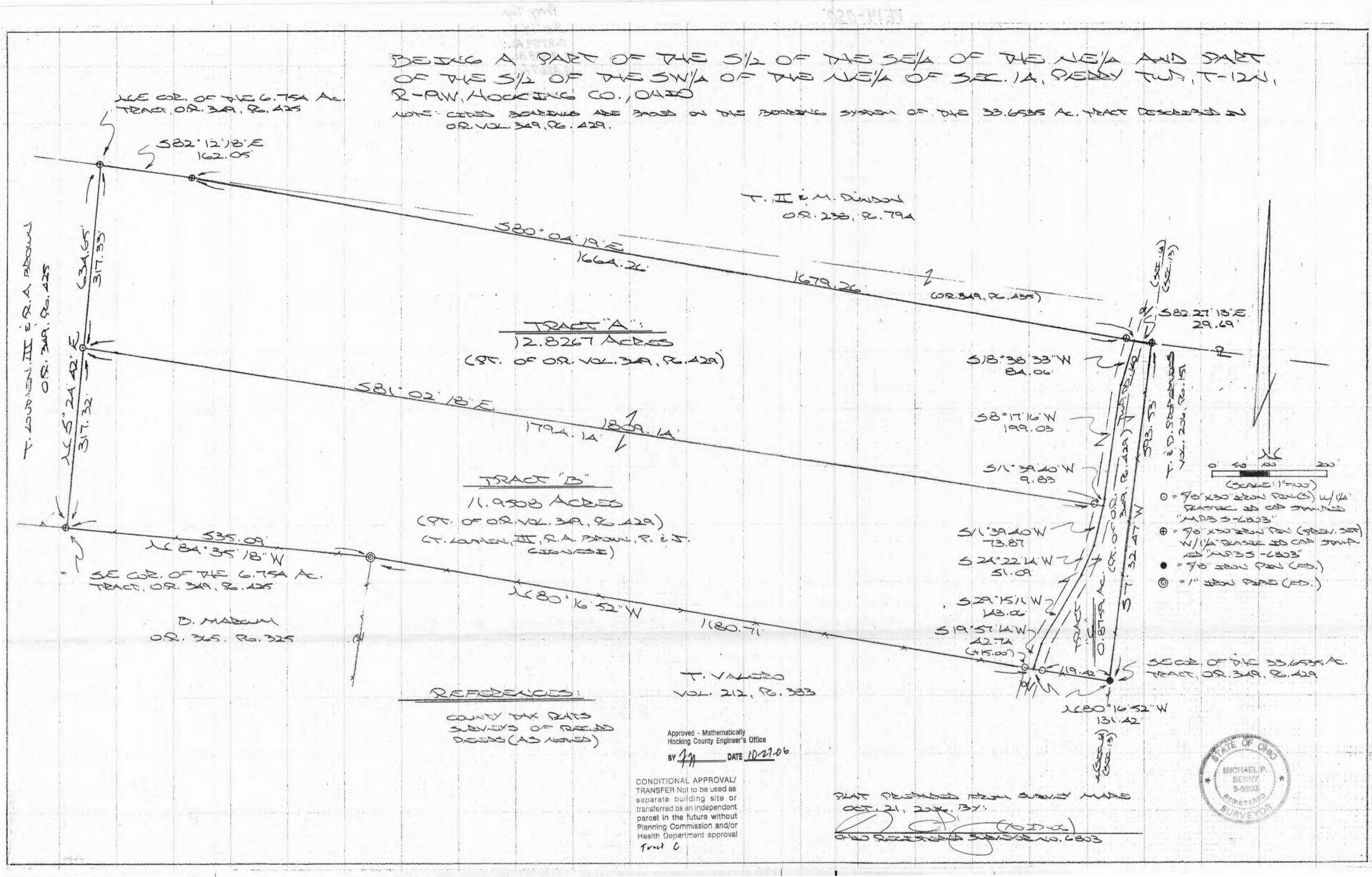
Thence N 42° 35' 20" E a distance of 302.13 ft, to a point of termination on the northerly boundary of said 1.8369 acre tract.

The above description is the result of an actual survey made by Michael P. Berry, Ohio Registered Surveyor No. 6803, on February 19, 1993.

SELJED REVISED GURNOUN

Approved - Mathematically
Hocking County Engineer's office
By Para Date 411.93

Michael P. Berry



DESCRIPTION OF 12.8267 ACRE TRACT

TRACT "A":

Being a part of the 33.6535 Ac. tract described in Vol. 349, Pg. 429, Hocking Co. Official Records, situated in the S ½ of the SE ¼ of the NE ¼ and the S ½ of the SW ¼ of the NE ¼ of Sec. 14, Perry Twp., T-12N, R-19W, Hocking Co., Ohio, and being more particularly described as follows:

Beginning at an iron pin previously set on the NE corner of the 6.754 Ac. tract described in O.R. Vol. 349, Pg. 425;

Thence, with the north line of the previously cited 33.6535 Ac. tract S 82 degrees 12' 18" E a distance of 162.05 ft. to an iron pin previously set on the western-most corner of the 1.246 Ac. tract described in O.R. Vol. 349, Pg. 435;

Thence with the south line of said 1.246 Ac. tract, S 80 degrees 04' 19" E, passing an iron pin previously set at 1664.26 ft., going a total distance of 1679.26 ft. to a point in the center of Twp. road No.140;

Thence with the centerline of said Twp. road the following (3) courses:

- 1) S 18 degrees 38' 33" W a distance of 84.06 ft. to a point;
- 2) S 8 degrees 17' 16" W a distance of 199.03 ft. to a point;
- 3) S 11 degrees 39' 40" W a distance of 9.83 ft. to a point;

Thence, leaving Twp. Rd. 140 and with a new line, N 81 degrees 02' 18" W, passing an iron pin set at 15.00 ft., going a total distance of 1809.14 to an iron pin set on the east line of the previously cited 6.754 Ac. tract;

Thence, with said east line, N 5 degrees 24' 42" E a distance of 317.33 ft. to the place of beginning, containing 12.8267 acres, more or less, and being subject to the right-of-way of Twp. Rd. No. 140 and all valid easements.

Cited bearings are based on the bearing system of 33.6535 Ac. tract described in O.R. Vol. 349, Pg. 429.

All iron pins described as being set or previously set are 5/8" X 30" with a 1 1/4" plastic I.D. cap stamped "M.P.B. S-6803".

The above description is the result of an actual survey made by Michael P. Berry, Ohio Registered Surveyor No. 6803, on October 21, 2006.

Approved - Mathematically Hocking County Engineer's Office

DATE 10 -27-06

Michael P. Berry

(10.27-06)

DESCRIPTION OF 0.8759 ACRE TRACT

TRACT "C":

Being a part of the 33.6535 Ac. tract described in Vol. 349, Pg. 429, Hocking Co. Official Records, situated in the S ½ of the SE ¼ of the NE ¼ of Sec. 14, Perry Twp., T-12N, R-19W, Hocking Co., Ohio, and being more particularly described as follows:

Beginning at a 5/8" iron pin found on the SE corner said 33.6535 Ac. tract;

Thence, with the south line of said tract, N 80 degrees 16' 52" W, passing an iron pin set at 119.42 ft., going a total distance of 131.42 ft. to a point in the center of Twp. Rd. No. 140;

Thence with the centerline of said Twp. road the following six (6) courses:

- 1) N 19 degrees 57' 14" E a distance of 42.74 ft. to a point;
- 2) N 29 degrees 15' 11" E a distance of 143.06 ft. to a point;
- 3) N 24 degrees 22' 14" E a distance of 51.09 ft. to a point;
- 4) N 11 degrees 39' 40" E a distance of 83.70 ft. to a point;
- 5) N 8 degrees 17' 16" E a distance of 199.03 ft. to a point;
- 6) N 18 degrees 38' 33" E a distance of 84.06 ft. to a point on the south line of the 1,246 Ac. tract described in O.R. vol. 349, Pg. 435;

Thence, with said south line, S 82 degrees 27' 13" E a distance of 29.69 ft. to an iron pin previously set on the east line of Sec. 14;

Thence, with said east line, S 7 degrees 32' 47" W a distance of 593.53 ft. to the place of beginning, containing 0.8759 acre, more or less, and being subject to the right-of-way of Twp. Rd. No. 140 and all valid easements.

Cited bearings are based on the bearing system of 33.6535 Ac. tract described in O.R. Vol. 349, Pg. 429.

All iron pins described as being set or previously set are 5/8" X 30" with a 1 1/4" plastic I.D. cap stamped "M.P.B. S-6803".

The above description is the result of an actual survey made by Michael P. Berry, Ohio Registered Surveyor No. 6803, on October 21, 2006.

Approved - Mathematically Hocking County Engineer's Office

BY #

_DATE _10-27-06

Michael P. Berry

#6803

10-20-06

CONDITIONAL APPROVAL/ TRANSFEP Not to be used as separate building site or transferred as an independent parcel in the future without Planning Commission and/or Health Department approval

DESCRIPTION OF 11.9508 ACRE TRACT

TRACT "B":

Being a part of the 33.6535 Ac. tract described in Vol. 349, Pg. 429, Hocking Co. Official Records, situated in the S ½ of the SE ¼ of the NE ¼ and the S ½ of the SW ¼ of the NE ¼ of Sec. 14, Perry Twp., T-12N, R-19W, Hocking Co., Ohio, and being more particularly described as follows:

Beginning at an iron pin previously set on the SE corner of the 6.754 Ac. tract described in O.R. Vol. 349, Pg. 425;

Thence, with the east line of said tract, N 5 degrees 24' 42" E a distance of 317.32 ft. to an iron pin set;

Thence, with a new line, S 81 degrees 02' 18" E, passing an iron pin set at 1794.14 ft., going a total distance of 1809.14 ft. to a point in the center of Twp. Rd. No. 140;

Thence with the centerline of said Twp. road the following four (4) courses:

- 1) S 11 degrees 39' 40" W a distance of 73.87 ft. to a point;
- 2) S 24 degrees 22' 14" W a distance of 51.09 ft. to a point;
- 3) S 29 degrees 15' 11" W a distance of 143.06 ft. to a point;
- 4) S 19 degrees 57' 14" W a distance of 42.74 ft. to a point on the south line of the previously cited 33.6535 Ac. parent tract;

Thence with the south boundary of said tract the following two (2) courses:

- 1) N 80 degrees 16' 52" W, passing an iron pin set at 15.00 ft., going a total distance of 1180.71 ft. to a 1" iron pipe found;
- 2) N 84 degrees 35' 18" W a distance of 535.09 ft. to the place of beginning, containing 11.9508 acres, more or less, and being subject to the right-of-way of Twp. Rd. 140 and all valid easements.

Cited bearings are based on the bearing system of 33.6535 Ac. tract described in O.R. Vol. 349, Pg. 429.

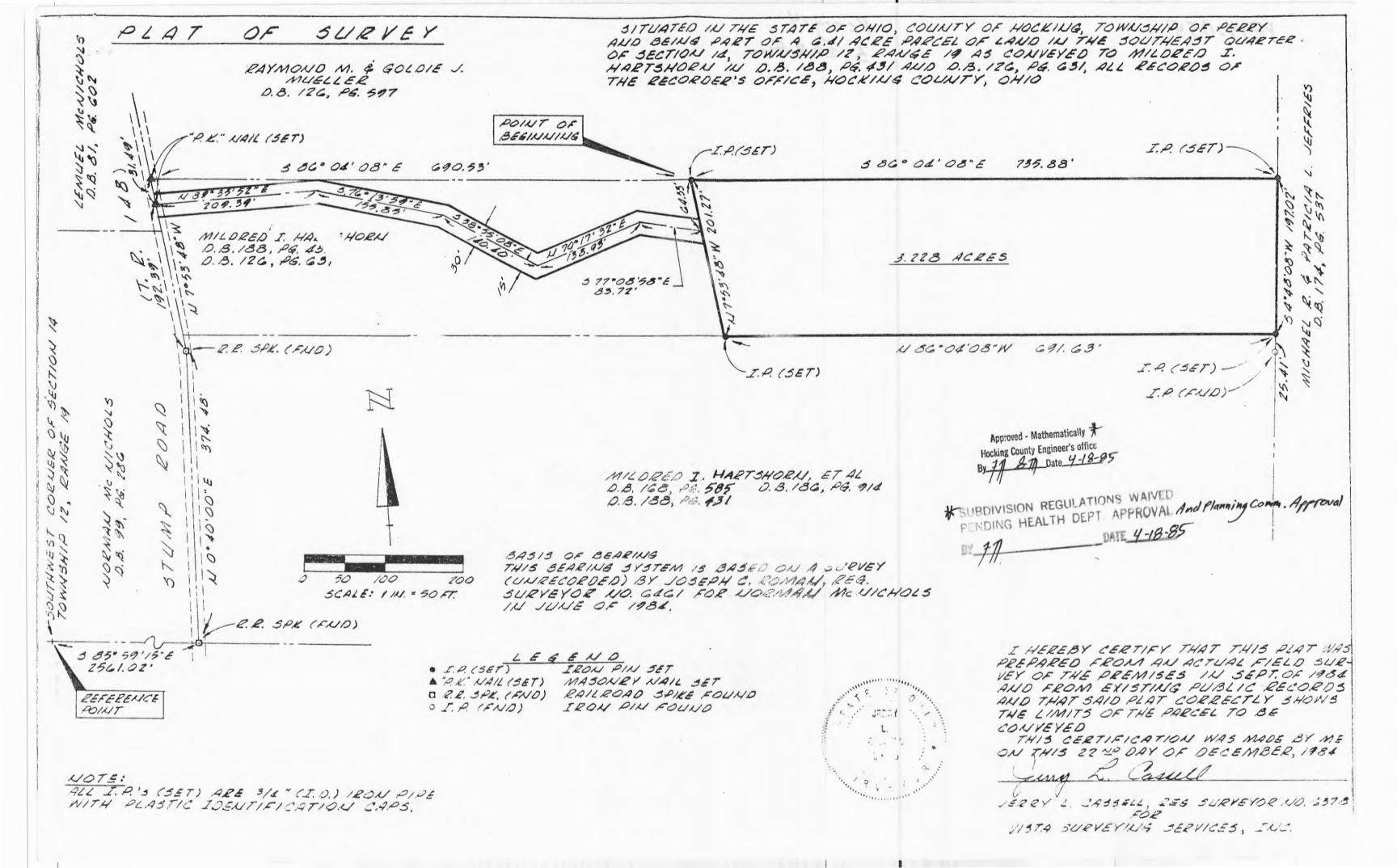
All iron pins described as being set or previously set are 5/8" X 30" with a 1 $\frac{1}{4}$ " plastic I.D. cap stamped "M.P.B. S-6803".

The above description is the result of an actual survey made by Michael P. Berry, Ohio Registered Surveyor No. 6803, on October 21, 2006.

Approved - Mathematically Hocking County Engineer's Office

BY 11 DATE 10-27-06

Michael P. Berry/



PERRY 14 DESCRIPTION OF 3.228 ACRE PARCEL OF LAND 3.228 AC.

Situated in the State of Ohio, County of Hocking, Township of Perry and being part of a 6.41 acre parcel of land in the Southeast quarter of Section 14, Township 12, Range 19 as conveyed to Mildred I. Hartshorn in Deed Vol. 188, Page 431 and Deed Vol. 126, Page 631 (hereinafter referred to as "Grantor"), all records of the Recorder's Office, Hocking County, Ohio and being more particularly described as follows:

Commencing for reference at the southwest corner of Section 14, said corner being the southwest corner of the Betty and Robert W. Wagner 40 acre parcel as described in Deed Vol. 87, Page 239 and Deed Vol. 189, Page 855;

Thence S 85° 59' 15" E along the south line of Section 14 and the south property line of the aforementioned Wagner parcel and the south property line of the Norman McNichols 16.0 acre parcel of land as described in Deed Vol. 99, Page 286 a distance of 2561.02 feet to a railroad spike in the centerline of Stump Road (T.R. 148), said railroad spike being the southeast corner of the aforementioned Norman McNichols parcel and the southwest corner of the Mildred I. Hartshorn 12 acre parcel as described in Deed Vol. 168, Page 585, Deed Vol. 186, Page 914, and Deed Vol. 188, Page 431;

Thence N 0° 40' 00" E with the centerline of Stump Road, the east property line of the aforementioned Norman McNichols parcel and the west property line of the aforementioned Hartshorn parcel a distance of 374.48 feet to a railroad spike in the centerline of Stump Road;

Thence N 7° 53' 48" W and continuing along the centerline of Stump Road, the easterly property line of the Norman McNichols parcel, the easterly property line of the Lemuel McNichols 37.01 acre parcel of land as described in Deed Vol. 81, Page 602, the westerly property line of the aforementioned Hartshorn parcel and passing the Grantor's southwesterly property corner a distance of 223.88 feet to a "P.K." nail set in the centerline of Stump Road, said nail being the Grantor's northwesterly property corner and the southwesterly property corner of the Raymond M. and Goldie J. Mueller 6.84 acre parcel as described in Deed Vol. 126, Page 597 and on the easterly property line of the aforementioned Lemuel McNichols parcel;

Thence S 86° 04' 08" E along the southerly property line of the aforementioned Mueller parcel and the Grantor's northerly property line a distance of 690.53 feet to an iron pin set, said iron pin being the TRUE POINT OF BEGINNING for the parcel herein described;

· 动脉、纤维 医原形 。

hence continuing S 86° 04' 08" E along the southerly property line of the aforementioned Mer parcel and the Grantor's northerly property line a distance of 735.88 feet to an iron pin et, said iron pin being the southeasterly property corner of the aforementioned Mueller parcel, the Grantor's northeasterly property corner, on the westerly property line of the Michael R. and Patricia L. Jeffries 80 acre parcel as described in Deed Vol. 174, Page 537, and the northeasterly property corner of the parcel herein described;

Thence S 4° 48' 08" W along the westerly property line of the aforementioned Jeffries parcel and the Grantor's easterly property line a distance of 197.02 feet to an iron pin set, said iron pin being on the westerly property line of the aforementioned Jeffries parcel, the northeasterly properrty corner of the aforementioned Hartshorn parcel, the Grantor's southeasterly property corner and the southeasterly property corner of the parcel herein described;

Thence N 86° 04' 08" W along the northerly property line of the aforementioned Hartshorn parcel and the Grantor's southerly property line a distance of 691.63 feet to an iron pin set, said iron pin being the southwesterly property corner of the parcel herein described;

Thence N 7° 53' 48" W and through the Grantor's lands a distance of 201.27 feet to the point of beginning, containing 3.228 acres, more or less, and subject to all legal easements and rights of way of record.

The bearing system for this description is based on a survey (unrecorded) by Joseph C. Roman, Registered Surveyor No. 6461 for Norman McNichols in June of 1984.

All iron pins set are 3/4" (inside diameter) iron pipe with plastic identification caps.

This description was prepared on December 22, 1984 by Jerry L. Cassell, Registered Surveyor No. 6378 and is based on an actual field survey and existing public records.

Approved - Mathematically Hocking County Engineer's office By 11 8-71 Date 4-18-85

*****SUBDIVISION REGULATIONS WAIVED

PENDING HEALTH DEPT. APPROVAL AND PLANNING COmm. Approval

DATE 4-18-85

APPROVED LOGAN-HOCKING COUNTY

6-4-85

DESCRIPTION OF EASEMENT FOR INGRESS AND EGRESS

Situated in the State of Ohio, County of Hocking, Township of Perry and being a strip of land 30.00 feet in width through a 6.41 acre parcel of land in the Southeast quarter of Section 14, Township 12, Range 19 as conveyed to Mildred I. Hartshorn in Deed Vol. 188, Page 431 and Deed Vol. 126, Page 631 (hereinafter refered to as "Grantor"), all records of the Recorder's Office, Hocking County, Ohio and being more particularly described as follows:

Commencing for reference at the southwest corner of Section 14, said corner being the southwest corner of the Betty and Robert W. Wagner 40 acre parcel as described in Deed Vol. 87, Page 239 and Deed Vol. 189, Page 855;

Thence S 85° 59' 15" E along the south line of Section 14 and the south property line of the aforementioned Wagner parcel and the south property line of the Norman McNichols 16.0 acre parcel of land as described in Deed Vol. 99, Page 286 a distance of 2561.02 feet to a railroad spike in the centerline of Stump Road (T.R. 148), said railroad spike being the southeast corner of the aforementioned Norman McNichols parcel and the southwest corner of the Mildred I. Hartshorn 12 acre parcel as described in Deed Vol. 168, Page 585, Deed Vol. 186, Page 914, and Deed Vol. 188, Page 431;

Thence N 0° 40' 00" E with the centerline of Stump Road, the east property line of the aforementioned Norman McNichols parcel and the west property line of the aforementioned Hartshorn parcel a distance of 374.48 feet to a railroad spike in the centerline of Stump Road;

Thence N 7° 53' 48" W and continuing along the centerline of Stump Road, the easterly property line of the Norman McNichols parcel, the easterly property line of the Lemuel McNichols 37.01 acre parcel of land as described in Deed Vol. 81, Page 602, the westerly property line of the aforementioned Hartshorn parcel and passing the Grantor's southwesterly property corner a distance of 192.39 feet to a "P.K." nail set in the centerline of Stump Road, said nail being the POINT OF BEGINNING for the centerline of the 30.00 foot easement herein described;

Thence through the Grantor's lands the following five (5) courses along the centerline of the aforementioned 30.00 foot easement:

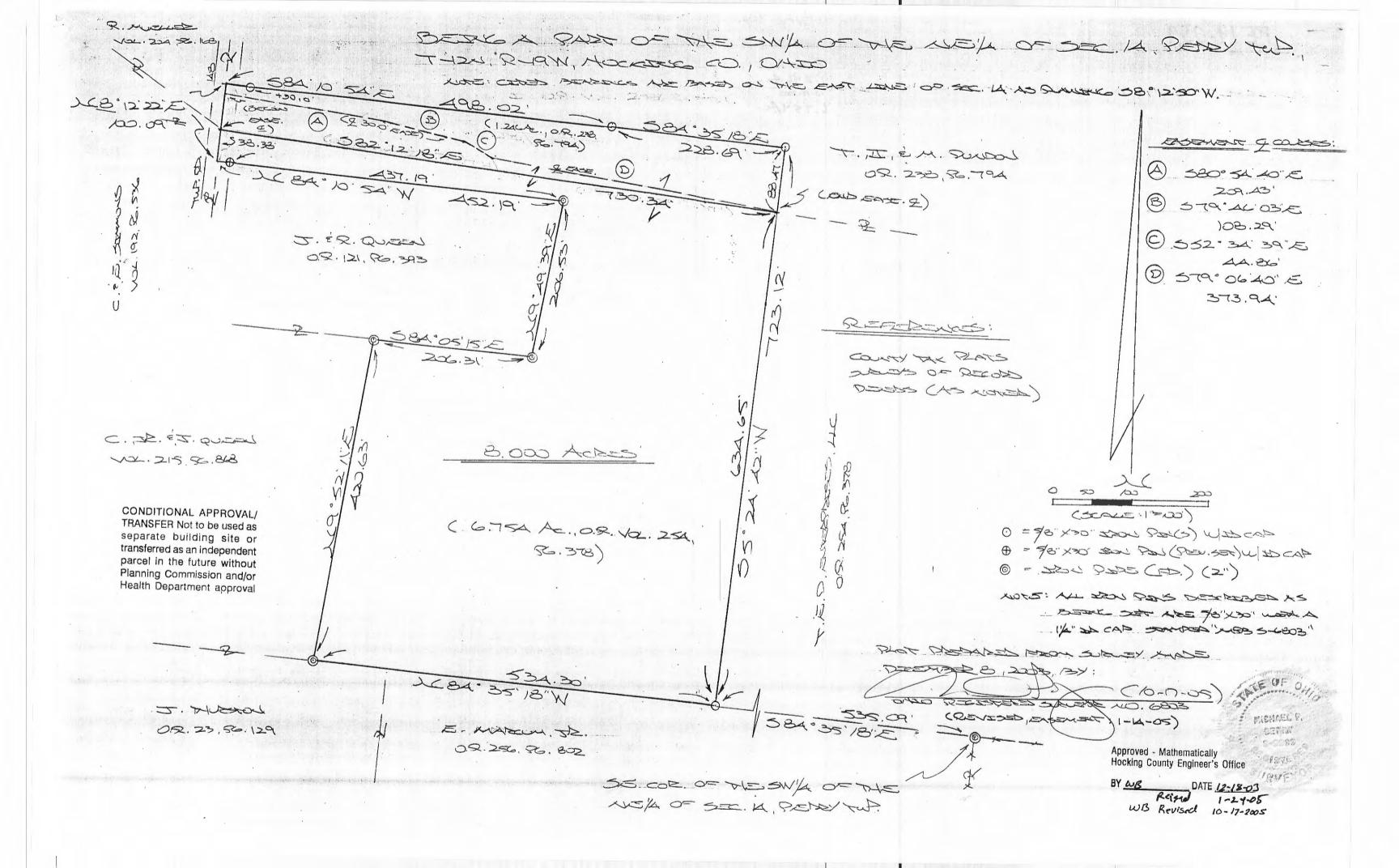
N 89° 35' 52" E a distance of 209.39 feet to a point;

- S 76° 13' 59" E a distance of 155.85 feet to a point;
- S 58° 55' 08" E a distance of 140.40 feet to a point;
- N 70° 17' 32" E a distance of 138.93 feet to a point;

S 77° 08' 58" E a distance of 83.72 feet to a point on the westerly property line of the parcel to be conveyed, said point bears S 7° 53' 48" E a distance of 64.33 feet from an iron pin at the northwesterly corner of the parcel to be conveyed, containing 0.502 acres, more or less, and subject to all legal easements and rights of way of record.

The bearing system for this description is based on a survey (unrecorded) by Joseph C. Roman Registered Surveyor No. 6461 for Norman McNichols in June of 1984.

This description was prepared on December 22, 1984 by Jerry L. Cassell, Registered Surveyor No. 6378 and is based on an actual field survey and existing public records.



DESCRIPTION OF EASEMENT CENTERLINE

Being a non-exclusive 30.0 ft. wide easement for the purpose of ingress and egress across part of tracts described in Vol. 238, Pg. 794, and Vol. 254, Pg. 378, Hocking Co. Official Records, situated in the SW ¼ of the NE ¼ of Sec. 14, Perry Twp., T-12N, R-19W, Hocking Co., Ohio.

The centerline of said easement is described as follows:

Beginning at a point in the centerline of Twp. Rd. No. 148 from which the NW corner of the 2.000 Ac. tract described in O.R. Vol. 121, Pg. 393, bears S 8 degrees 12' 22" W a distance of 90.08 ft.;

Thence with the approximate centerline of a private drive the following four (4) courses:

- 1) S 80 degrees 54' 40" E a distance of 209.43 ft. to a point;
- 2) S 79 degrees 46' 03" E a distance of 108.29 ft. to a point;
- 3) S 52 degrees 34' 39" E a distance of 44.86 ft. to a point;
- 4) S 79 degrees 06' 40" E a distance of 373.94 ft. to a point of termination on the north line of said tract described in O. R. Vol. 254, Pg. 378.

The above description is the result of an actual survey made by Michael P. Berry, Ohio Registered Surveyor No. 6803, on September 23, 2004.

Approved - Mathematically Hocking County Engineer's Office

BY WE DATE 10-27-05

Michael P. Berry

DESCRIPTION OF SURVEY FOR MR. TOM LOUTHEN

Being a part of the tract of land described in Vol. 238, Pg. 794, Hocking Co. Official Records, situated in the SW ¼ of the NE ¼ of Sec. 14, Perry Twp., T-12N, R-19W, Hocking Co., Ohio, and being more particularly described as follows:

Beginning at a point on the west line of said NE ¼, said point being the northwesterly corner of the 36.00 Ac. tract described in O.R. Vol. 254, Pg. 378, said point being referenced by a 2" iron pipe found on the SE corner of said SW ¼ of the NE ¼ which bears S 82 degrees 12' 18" E a distance of 730.34 ft., S 5 degrees 24' 42" W a distance of 634.65 ft., and S 84 degrees 35' 18" E a distance of 535.09 ft.;

Thence, with said west line of the NE ¼ and within the right-of-way of Twp. Rd. 148, N 8 degrees 12' 22" E a distance of 61.71 ft. to a point;

Thence leaving Twp. Rd. 148 and with new lines the following three (3) courses:

- 1) S 84 degrees 10' 54" E, passing an iron pin set at 30.00 ft., going a total distance of 498.02 ft. to an iron pin set;
- 2) S 84 degrees 35' 18" E a distance of 228.69 ft. to an iron pin set;
- 3) S 5 degrees 24' 42" W a distance of 88.47 ft. to a point on the north line of the previously cited 36.00 Ac. tract;

Thence, with said north line, N 82 degrees 12' 18" W a distance of 730.34 ft. to the place of beginning, containing 1.246 acres, more or less, and being subject to the right-of-way of Twp. Rd. 148 and all valid easements.

Cited bearings are based on the east line of Sec. 14 as running S 8 degrees 12' 50" W. All iron pins described as being set or previously set are 5/8" X 30" with a 1 1/4" I.D. cap stamped "M.P.B. S-6803".

The above description is the result of an actual survey made by Michael P. Berry, Ohio Registered Surveyor No. 6803, from October 14 to October 23, 2002.

CONDITIONAL APPROVAL/ TRANSFER Not to be used as separate building site or transferred as an independent parcel in the future without Planning Commission and/or Health Department approval

Approved - Mathematically Hocking County Engineer's Office

8Y WB DATE 10-17-2005

Michael P. Berry

DESCRIPTION OF SURVEY FOR MR. TOM LOUTHEN

Being a part of a tract of land described in Vol. 254, Pg. 378, Hocking Co. Official Records, situated in the SW ¼ of the NE ¼ of Sec. 14, Perry Twp., T-12N, R-19W, Hocking Co., Ohio, and being more particularly described as follows:

Beginning at an iron pin set on the south line of said SW ¼ of the NE ¼ of Sec. 14 from which an iron pipe found on the SE corner of said quarter-quarter bears S 84 degrees 35' 18" E a distance of 535.09 ft.;

Thence, with the south line of said SW ¼ of the NE ¼, N 84 degrees 35' 18" W a distance of 534.30 ft. to a 2" iron pipe found on the SE corner of the 2.00 Ac. tract described in Vol. 215, Pg. 868;

Thence, with the east line of said 2.00 Ac. tract, N 9 degrees 52' 11" E a distance of 420.63 ft. to a 2" iron pipe found;

Thence with the boundary of the 2.00 Ac. tract described in O.R. Vol. 121, Pg. 393 the following three (3) courses:

- 1) S 84 degrees 05' 15" E a distance of 206.31 ft. to a 2" iron pipe found;
- 2) N 9 degrees 49' 39" E a distance of 206.53 ft. to a 2" iron pipe found;
- 3) N 84 degrees 10' 54" W, passing an iron pin previously set at 437.19 ft., going a total distance of 452.19 ft. to a point on the west line of said SW 1/4 of the NE 1/4, and within the right-of-way of Twp. Rd. 148;

Thence with said west line and within the right-of-way of Twp. Rd. 148, N 8 degrees 12' 22" E, a distance of 38.38 ft. to a point;

Thence, with the north line of the tract described in O.R. Vol. 254, Pg. 378, S 82 degrees 12' 18" E a distance of 730.34 ft. to a point;

Thence, with a new line, S 5 degrees 24' 42" W a distance of 634.65 ft. to the place of beginning, containing 6.754 acres, more or less, and being subject to the right-of-way of Twp. Rd. 148 and all valid easements.

Cited bearings are based on the east line of Sec. 14 as running S 8 degrees 12' 50" W. All iron pins described as being set or previously set are 5/8" X 30" with a 1 ¼" I.D. cap stamped "M.P.B. S-6803".

The above description is the result of an actual survey made by Michael P. Berry, Ohio Registered Surveyor No. 6803, from October 14 to October 23, 2002.

CONDITIONAL APPROVAL/ TRANSFER Not to be used as separate building site or transferred as an independent parcel in the future without Planning Commission and/or Health Department approval

Michael P. Berry

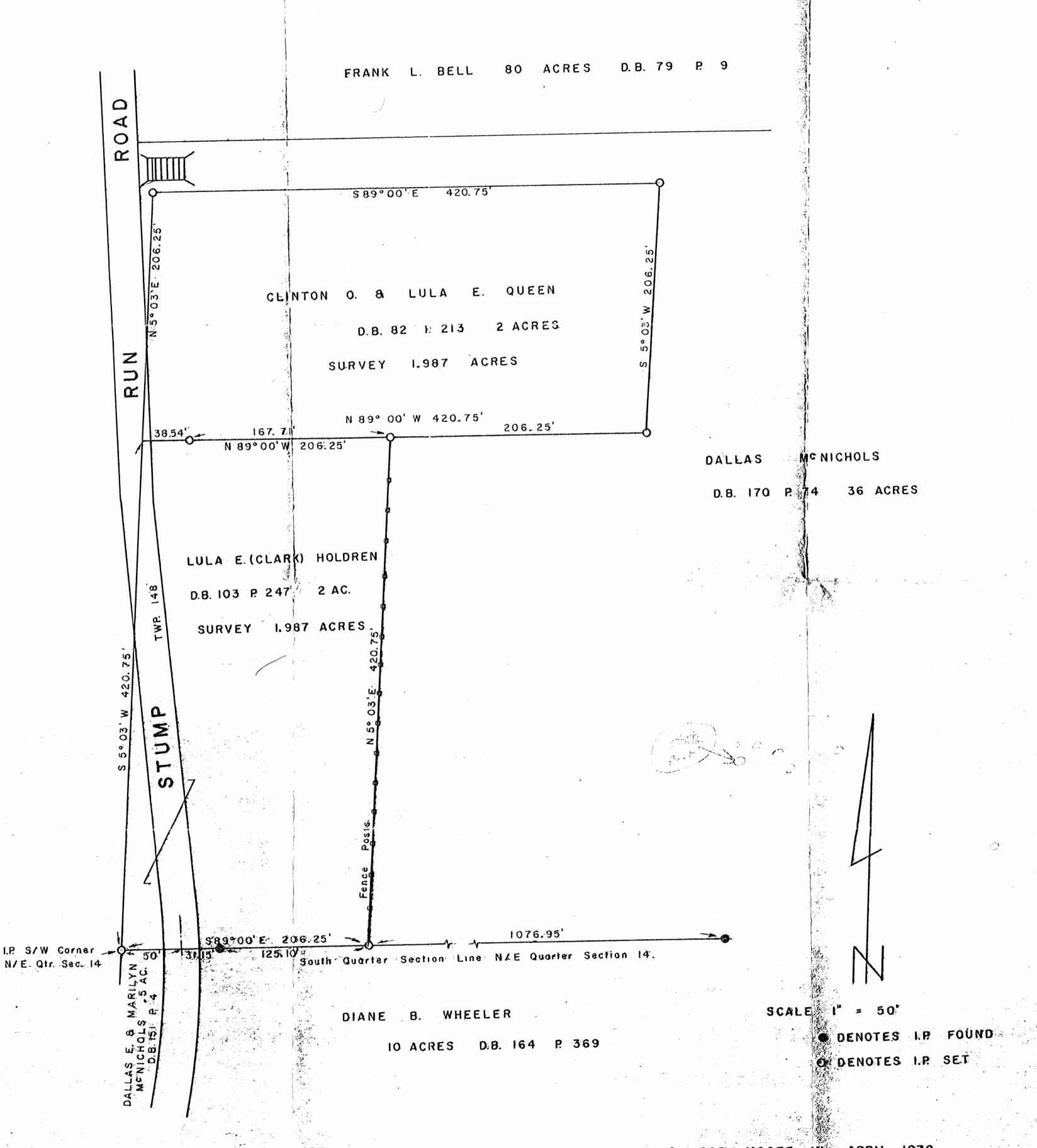
#6803

Approved - Mathematically Hocking County Engineer's Office

DATE 10-17200S

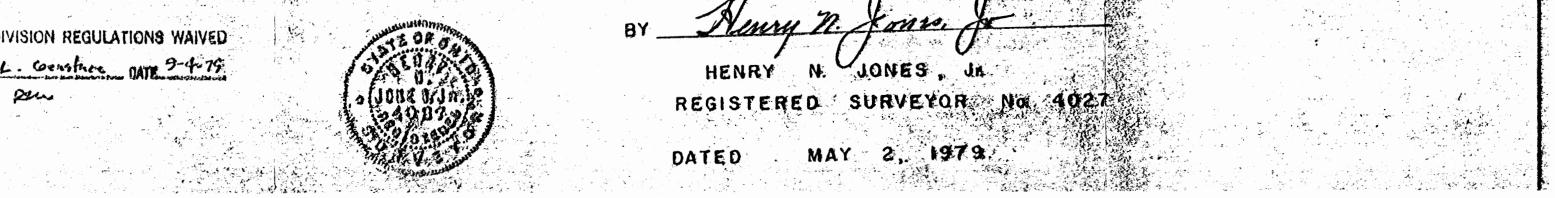
SURVEY OF

CLINTON QUEEN AND LULA E. (CLARK) HOLDREN TO DELINEATE 2 ACRE TRACTS OWNED BY THEM ON STUMP RUN ROAD IN SECTION 14, TWP 12, RANGE 19, PERRY TOWNSHIP, HOCKING COUNTY,



CERTIFY THAT THIS PLAT CONFORMS TO A SURVEY MADE BY ME WE HAVE FOUND THE LINES AND MARKED THEM AS SHOWN HEREON.

SUBDIVISION REGULATIONS WAIVED BY L. Genstie DATE 9-4-79



HENRY N. JONES, JA REGISTERED SURVEYOR No. 4027

DATED MAY 2, 1979

Elmon O. à Lula E. Queen 2 le Track

Being a part of the South west Quarter of the Northeast Quarter of Section 14, Township 12, Range 19, Perry Township, Hocking County, Ohio and being more particularly described as follows 1

Beginning for a point of reference at an iron pin at the Southwest corner of the northeast Quarter of Section 14;

Thence N 5° 03' E with and along the North South half Section line of Section 14 for a distance of 420,75 teet to a point; the true place of beginning of this

Thence from this true place of beginning South 89°00' East for a distance of 420.75 feet to an iron pin, passing an won pin on line at 38.54 test and another Iron pin on Ime at 206.25 feet,

Thence North 5° 03' East for a distance of 206.25

teet to an iron pins

Thence North 89°00' West for a distance of 420.75 teet to an iron pin in the aforesaid half Section line;

Thence South 5° 03' W with and along the trait Section line for a distance of 206.25 feet to the True place of beginning of this description containing 10987 acres of land, more or less, subject to any easements of record.

This description prepared by Henry N. Jones Sr., Req. Surveyor from a survey of the property made in April 1979.

Approved-Mathematically SUBDIVISION REGULATIONS WAIVED Hocking County Engineer's Office

By Date 9-4-79

By: Acc

bula E. (Clark) Holdren ZAc. Track

Being a part of the South West Quarter of the Northeast Quarter of Section 14, Township 12, Range 19, Perry Township, Hocking County, Ohio and being more particular described as follows:

Beginning at an iron pin at the southwest corner of the

northeast Quarter of Section 14;

Thence 5.89° 00' E with and along the south line of the N/E Quarter of Section 14 and the north line of a certain Diane B. Wheeler 10 Ac. Tract (D.B. 164 p 369) for a distance of 206, 25 feet, (passing the center line of Stump Run Road at 50 feet, and an iron pin on line at 81.15 feet) to an Iron pin,

Thence N 5° 03' E for a distance of 420.75 feet to

an Iron pin;

Thence N 89° 00'W for a distance of 204, 25 feet to a point in Stump Run Road, this last said point being also: on the half Section line, passing an iron pin at 167.71 feet;

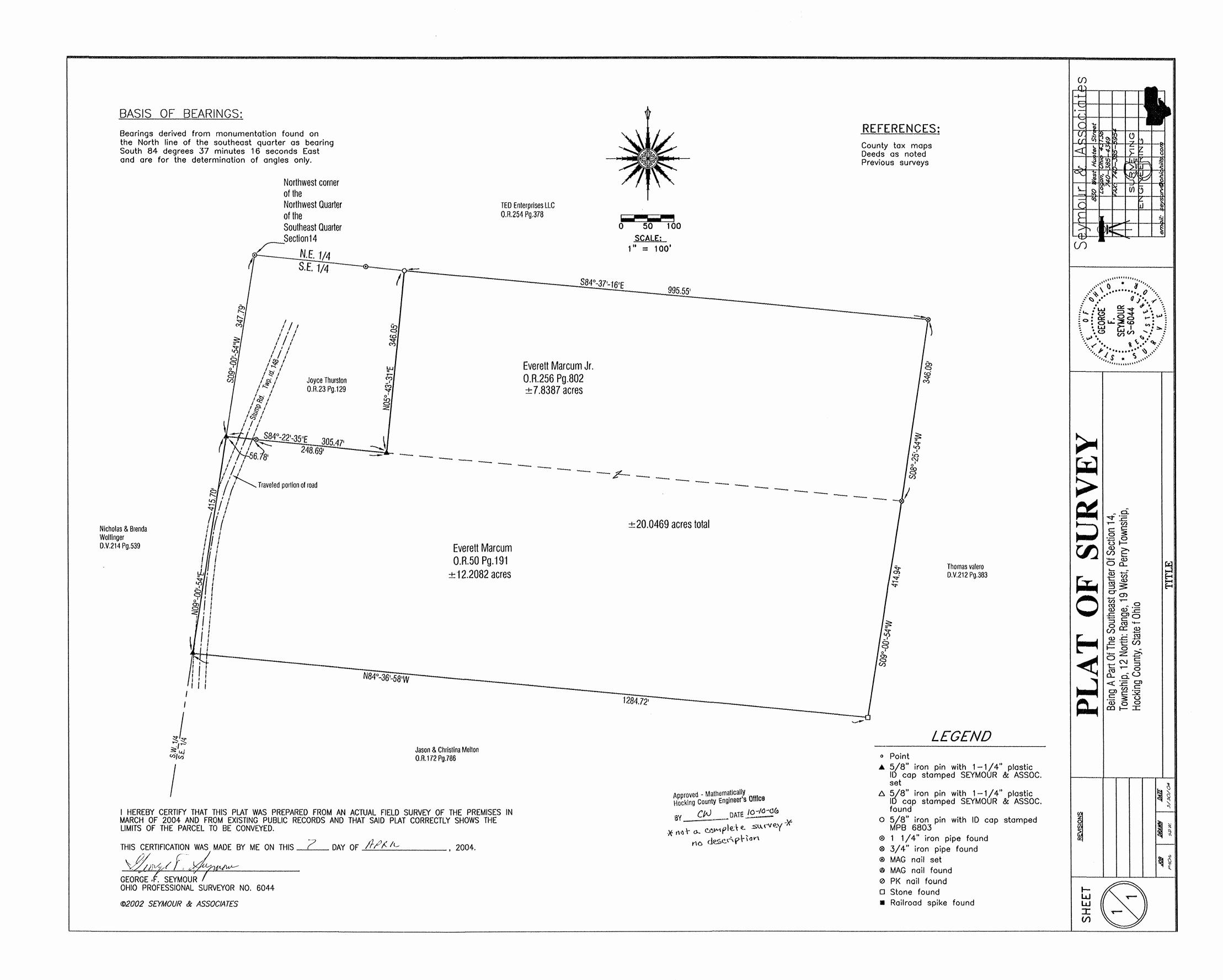
Thence 5 5°03' W with and along the traff Section line for a distance of 420.75 feet to the place of beginning Containing 1.987 feets, more or less, of land subject to any easesments of record.

This description prepared by Henry N. Jones, Ja from a survey of the property made in April 1979, Reg Surveyor

Approved - Mathematically
Hocking County Engineer's Office
By Acc Date 5-4-77

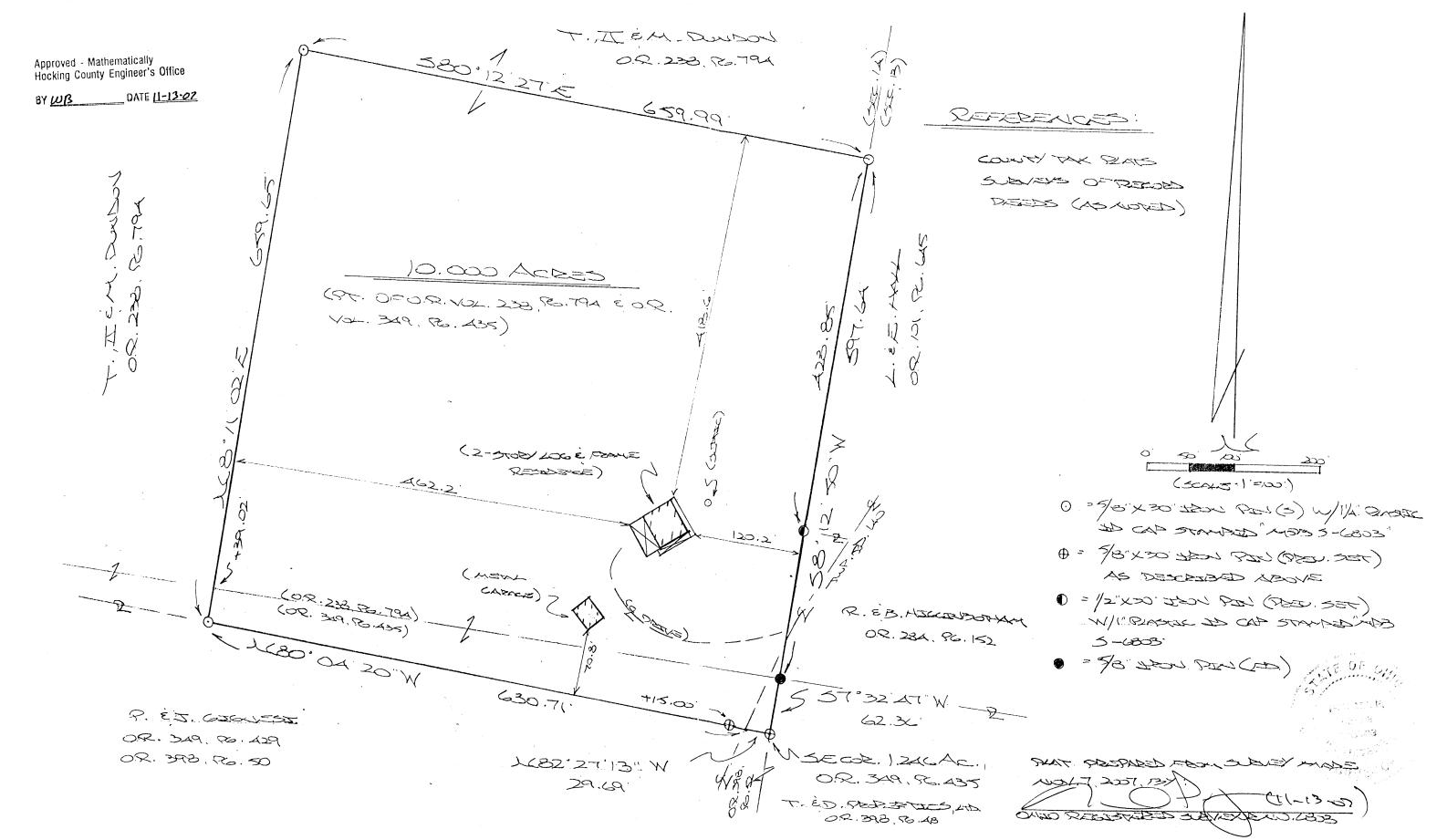
SUBDIVIBION REGULATIONS WAIVED

BY Den DATE 5-4-79
Fou: C. Gesestion DATE



BETIL A PART OF THE SEA OF THE NEW OF SE. IA, PEDM TWA., T-12N, R-19W, HOCKENG CO., ONLDO.

NOTE: CARD BARRIES ARE BARRO ON THE BARRIES DISSION OF THE 1.2AC AC, TRACT DESCRIPTION IN OR. NO.



Perry Twp. Sec. 14 10,000 Ac.

DESCRIPTION OF SURVEY FOR MR. & MRS. THOMAS DUNDON

11-13-07

Being a part of tracts described in Vol. 238, Pg. 794, and Vol. 349, Pg. 435, Hocking Co. Official Records, situated in the SE ¼ of the NE ¼ of Sec. 14, Perry Twp., T-12N, R-19W, Hocking Co., Ohio, and being more particularly described as follows:

Beginning at a 5/8" iron pin previously set on the SE corner of the 1.246 Ac. tract described in O.R. Vol. 349, Pg. 435;

Thence with the northerly boundary of tracts described in O.R. 398, Pg. 52 and O.R. 398, Pg. 50, the following two (2) courses:

- 1) N 82 degrees 27' 13" W a distance of 29.69 ft. to a point in the centerline of Twp. Rd. 140;
- 2) N 80 degrees 04' 20" W, passing a 5/8" iron pin set at 15.00 ft., going a total of 630.71 ft. to a 5/8" iron pin set;

Thence with new lines the following two (2) courses:

- 1) N 8 degrees 11' 02" E, passing a point on the north line of the previously cited 1.246 Ac. tract at 39.02 ft., going a total distance of 659.65 ft. to a 5/8" iron pin set;
- 2) S 80 degrees 12' 27" E a distance of 659.99 ft. to a 5/8" iron pin set on the east line of Sec. 14;

Thence, with said east line, S 8 degrees 12' 50" W, passing a ½" iron pin previously set at 428.85 ft., going a total distance of 597.64 ft. to a 5/8" iron pin found;

Thence S 7 degrees 32' 47" W a distance of 62.36 ft. to the place of beginning, containing 10.000 acres, more or less, and being subject to the right-of-way of Twp. Rd. 140 and all valid easements.

Cited bearings are based on the bearing system of the 1.246 Ac. tract described in O.R. Vol. 349, Pg. 435.

All 5/8" iron pins described as being set or previously set are 30" with a 1 1/4" plastic I.D. cap stamped "M.P.B. S-6803".

All ½" iron pins described as being previously set are 30" with a 1" plastic I.D. cap stamped "M.P.B. S-6803".

The above description is the result of an actual survey made by Michael P. Berry, Ohio Registered Surveyor No. 6803, on November 7, 2007.

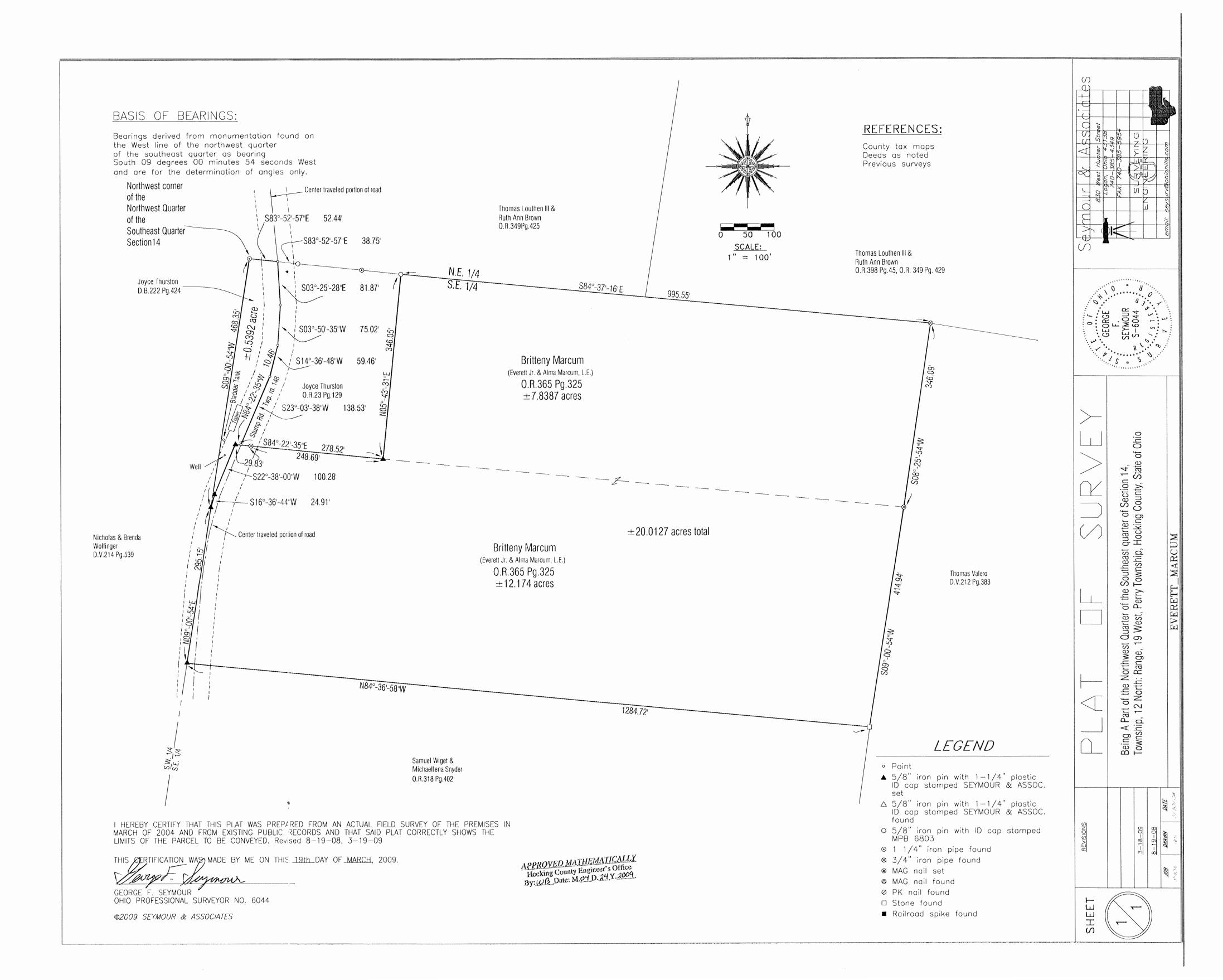
Approved - Mathematically Hocking County Engineer's Office

BY WB DATE 11-13-07

Michael P. Berry

PLAT SHOWING FISHER-LIKE FUCKOARMINIT ACKOSS PART OF THE 6.754 AC. TRACT DECRETAED IN OR VOL. 349, PG, A25, PART OF THE SWILL OF THE NEX OF DEC. 14, PENSY TUP, T-124, R-PW, HOCKEY CO., OHTO LLW COZ. 1. ZAC Ac. + SACT, OR. VOL. 349, PG. A22 Land, Mis IT. T O.R. 238, PG. 794 384° 10 54 E J 30.00 brode was low s Therond saw show B. Oas Ac. Charl CHEMED MARE LENCE CONSTRUCTED BY TORON & CAMPAI QUEM) CO.R. N.Y. 349, Po. 4251 7(84. 10. 24. M (cox=: 1'=00') 0 = 90 × 20 2000 Por (5) W/4" 452.19. PLOSTER ID OR STANDED MAS 5-6803" JUSSEN ERHOUSE QUEST (.CD) = 2" +200 PLD= (D).) 0.8.121, 8.393 B = 12" LOUST FENCE POST(FD) APPROVED MARHEMATICALLY Hocking County Engineer's Office = 93" 2001 PIN (PD.) By: M. Date: M. S. D. 8 YO. 7 DAT BOADED FROM SELECT MANS

EUSD. OUN SON SENETATION OF DE



Seymour & Associate 830 W. Hunter St. Logan, Ohio 43138

EXHIBIT "A" 20.0127 ACRE TRACT

Being the tract of land that is now or formerly in the name of Britteny Marcum, as recorded in Official Record 365 at page 325, Hocking County Recorder's Office, said tract being a part of the Northwest quarter of the Southeast quarter of Section 14, T12N, R19W, Perry Township, Hocking County, State of Ohio, and being more particularly described as follows:

Beginning at a 5/8" iron pin set on the west line of the northwest quarter of the southeast quarter from which a 1-1/4" iron pipe found on the northwest corner of the northwest quarter of the southeast quarter bears North 09 degrees 00 minutes 54 seconds East a distance of 468.35 feet;

Thence leaving said west line and along the west side of Township Road #148 (Stump Road) North 16 degrees 36 minutes 44 seconds East a distance of 24.91 feet to a 5/8" iron pin set;

Thence continuing along the west side of the road North 22 degrees 38 minutes East a distance of 100.28 feet to a 5/8" iron pin set;

Thence leaving the west edge of said road South 84 degrees 22 minutes 35 seconds East, passing through a 3/4" o.d. pipe found at 29.83 feet, going a total distance of 278.52 feet to a 5/8" iron pin set;

Thence North 05 degrees 43 minutes 31 seconds East a distance of 346.05 feet to a 5/8" iron pin with a 1-1/4" plastic identification cap stamped ""MPB 6803" found;

Thence South 84 degrees 37 minutes 16 seconds East a distance of 995.55 feet to a ³/₄" iron pipe found;

Thence South 08 degrees 25 minutes 54 seconds West a distance of 346.09 feet to a 3/4" iron pipe found;

Thence South 09 degrees 00 minutes 54 seconds West a distance of 414.94 feet to a stone found;

Thence North 84 degrees 36 minutes 58 seconds West a distance of 1284.72 feet to a 5/8" iron pin set on the west side of Stump Road on the west line of the northwest quarter of the southeast quarter;

Thence along said west line North 09 degrees 00 minutes 54 seconds East a distance of 295.15 feet to the point of beginning, containing 20.0127 acres, more or less subject to the right of way of Stump Run Road and all easements of record to this tract.

All iron pins set are 5/8" X 30" iron pins with 1 1/4" plastic identification caps stamped "Seymour & Associates".

The bearings used in this tract were based on the West line of the Northwest quarter of the Southeast Quarter of Section 14 as bearing South 09 degrees 00 minutes 54 seconds West and are for the determination of angles only.

This description was prepared from a survey by George F. Seymour, Ohio Professional Surveyor No. 6044, in March of 2004 and March of 2009.

APPROVED MATHEMATICALLY
Hocking County Engineer's Office
By: WB Date: M.O.4.D.24.Y.2009

George F. Seymour, P.S. 6044

SEYMOUR S-6044

Date

Seymour & Associates 830 W. Hunter St. Logan, Ohio 43138

EXHIBIT "A" 0.5392 ACRE TRACT

Being the tract of land that is now or formerly in the name of Joyce Thurston, as recorded in Deed Book 222 at page 424, Hocking County Recorder's Office, said tract being a part of the Northwest quarter of the Southeast quarter of Section 14, T12N, R19W, Perry Township, Hocking County, State of Ohio, and being more particularly described as follows:

Beginning at a 1-1/4" iron pipe found on the northwest corner of the northwest quarter of the southeast quarter of Section 14;

Thence along the north line of the grantor South 83 degrees 52 minutes 57 seconds East a distance of 52.44 feet to a point in the center of Township Road #148 (Stump Road) from which a 5/8" iron pin with a 1-1/4" plastic identification cap stamped ""MPB 6803" found bears South 83 degrees 52 minutes 57 seconds East a distance of 38.75 feet;

Thence leaving said north line and along the center of Stump Road the following four courses:

- 1. South 03 degrees 25 minutes 28 seconds East a distance of 81.87 feet to a point,
- 2. South 03 degrees 50 minutes 35 seconds West a distance of 75.02 feet to a point,
- 3. South 14 degrees 36 minutes 48 seconds West a distance of 59.46 feet to a point, and
- 4. South 23 degrees 03 minutes 38 seconds West a distance of 138.53 feet to a point from which a 3/4" o.d. iron pipe found bears South 84 degrees 22 minutes 35 seconds East a distance of 19.37 feet;

Thence leaving the center of said road North 84 degrees 22 minutes 35 seconds West a distance of 10.46 feet to a 5/8" iron pin set on the west side of said road;

Thence along the west side of said road, South 22 degrees 38 minutes West a distance of 100.28 feet to a 5/8" iron pin set;

Thence continuing along said west side South 16 degrees 36 minutes 44 seconds West a distance of 24.91 feet to a 5/8" iron pin set on the west line of the northwest quarter of the southeast quarter;

Thence leaving said road and along the west line of the northwest quarter of the southeast quarter North 09 degrees 00 minutes 54 seconds East a distance of 468.35 feet to the point of beginning, containing 0.5392 acre, more or less, subject to the right of way of Stump Road and all easements to this tract of record.

All iron pins set are 5/8" X 30" iron pins with 1 1/4" plastic identification caps stamped "Seymour & Associates".

The bearings used in this tract were based on the West line of the Northwest quarter of the Southeast Quarter of Section 14 as bearing South 09 degrees 00 minutes 54 seconds West and are for the determination of angles only.

This description was prepared from a survey by George F. Seymour, Ohio Professional Surveyor No. 6044, in March of 2004 and March of 2009.

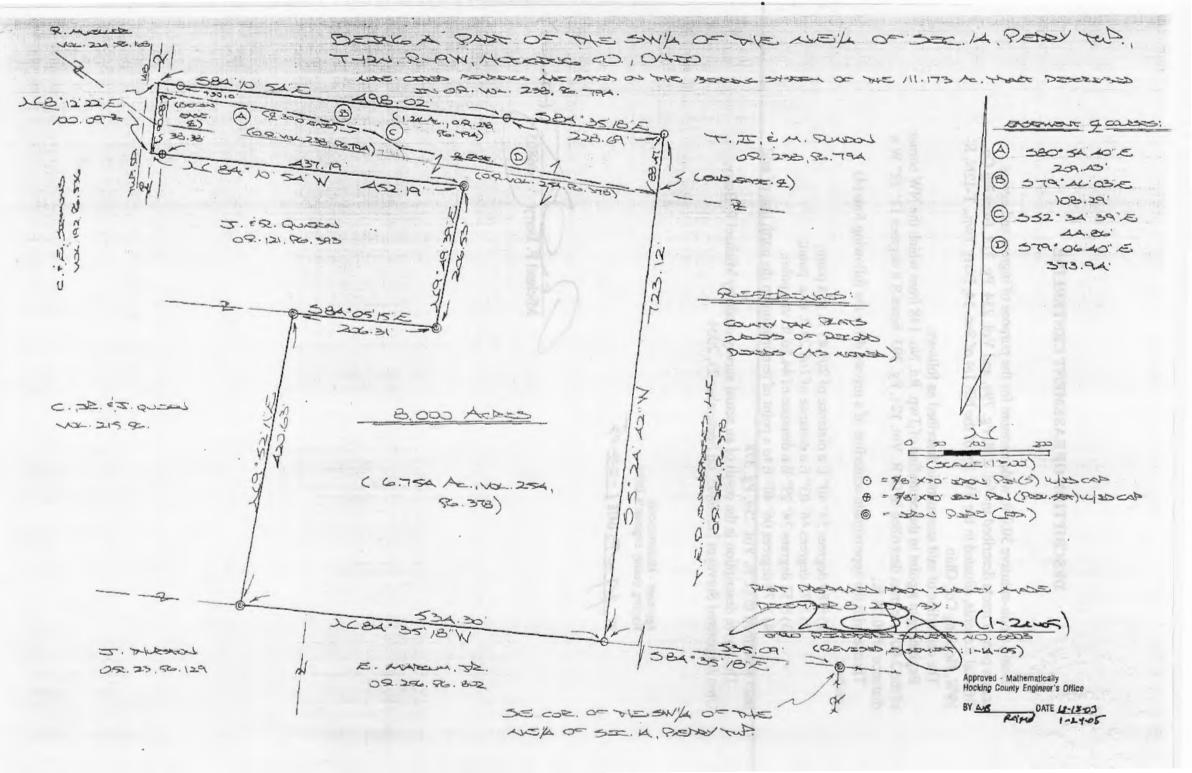
George F. Seymour, P. S. 6044

GEORGE F. SEYMOUR S-6044

4-22-09 Date

Date

APPROVED MATHEMATICALLY
Hocking County Engineer's Office
By: WB Date: M OH D. 24 Y. 2009.



DESCRIPTION OF EASEMENT CENTERLINE

Being a non-exlusive 30.0 ft. wide easment for the purpose of ingress and egress across part of tracts described in Vol. 238, Pg. 794, and Vol. 254, Pg. 378, Hocking Co. Official Records, situated in the SW 1/4 of the NE 1/4 of Sec. 14, Perry Twp., T-12N, R-19W, Hocking Co., Ohio.

The centerline of said easement is described as follows:

Beginning at a point in the centerline of Twp. Rd. No. 148 from which the NW corner of the 2.000 Ac tract described in O. R. Vol. 121, Pg. 393, bears S 8 degrees 12' 22" W a distance of 90.08 ft.;

Thence with the approximate centerline of a private drive the following four (4) courses:

- 1) S 80 degrees 54' 40" E a distance of 209.43 ft. to a point;
- 2) S 79 degrees 46' 03" E a distance of 108.29 ft. to a point;
- 3) S 52 degrees 34' 39" E a distance of 44.86 ft. to a point;
- 4) S 79 degrees 06' 40" E to a point of termination on the north line of said tract described in O. R. Vol. 254, Pg. 378.

The above description is the result of an actual survey made by Michael P. Berry, Ohio Registered Surveyor No. 6803, on September 23, 2004.

Approved - Mathematically Hocking County Engineer's Office

BY 27 WB DATE (-24-05

Michael P. Berry

DESCRIPTION OF SURVEY FOR MR. THOMAS DUNDON

Being a part of tracts of land described in Vol. 238, Pg. 794 and Vol. 254, Pg. 378, Hocking Co. Official Records, situated in the SW 1/4 of the NE 1/4 of Sec. 14, Perry Twp., T-12N, R-19W, Hocking Co, Ohio, and being more particularly described as follows:

Beginning at an iron pin set on the south line of said SW 1/4 of the NE 1/4 of Sec. 14 from which an iron pipe found on the SE corner of said quarter-quarter section bears S 84 degrees 35' 18" E a distance of 535.09 ft.;

Thence, with the south line of said SW 1/4 of the NE 1/4, N 84 degrees 35' 18" W a distance of 534.30 ft. to an iron pipe found on the SE corner of the 2.00 Ac. tract described in Vol. 215, Pg. 868;

Thence, with the east line of said 2.00 Ac. tract, N 9 degrees 52' 11" E a distance of 420.63 ft. to an iron pipe found;

Thence with the boundary of the 2.00 Ac. tract described in O. R. Vol. 121, Pg. 393 the following three (3) courses:

1) S 84 degrees 05' 15" E a distance of 206.31 ft. to an iron pipe found;

2) N 9 degrees 49, 39" E a distance of 206.53 ft. to an iron pipe found;

3) N 84 degrees 10' 54" W, passing an iron pin previously set at 437.19 ft., going a total distance of 452.19 ft. to a point on the west line of said SW 1/4 of the NE 1/4, and within the west right-of-way of Twp. Rd. 148;

Thence with said west line and within the right-of-way of Twp. Rd. 148, N 8 degrees 12' 22" E, passing the NW corner of said O. R. Vol. 254, Pg. 378, at 38.38 ft., going a total distance of 100.09 ft. to a point;

Thence, with a new line, S 84 degrees 10' 54' E, passing an iron pin set at 30.00 ft., going a total distance of 498.02 ft. to an iron pin set;

Thence with new lines the following two (2) courses:

1) S 84 degrees 35' 18" E a distance of 228.69 ft. to an iron pin set;

2) S 5 degrees 24' 42" W, passing a point on the south line of O. R. Vol. 238, Pg. 794, at 88.47 ft., going a total distance of 723.12 ft. to the place of beginning, containing 1.246 acres out of O. R. Vol. 254, Pg. 378, and 6.754 acres out of O. R. Vol. 254, Pg. 378, making a total of 8.000 acres, more or less, and being subject to the right-of-way of Twp. Rd. 148 and all valid easements.

Cited bearings are based on the bearing system of the 111.173 Ac. tract described in O. R. Vol. 238, Pg. 794.

All iron pins described as being set or previously set are 5/8" X 30" with an attached plastic identification cap.

The above description is the result of an actual survey made by Michael P. Berry, Ohio Registered Surveyor No. 6803, on December 8, 2003

Michael P. Berry

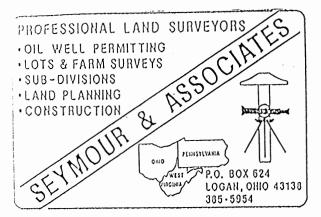
Approved - Mathematically Hocking County Engineer's Office

BY WB DATE 12-18-03

(12-13-03)

#6803

DALLAS MCNICHOLS I.P. BEARS S38°4620"W 755 170-74 29.84 FROM CORNER) N.E. CORNER OF 583° - 30' - 50" 6 BEING A PART OF THE SOUTHEAST QUARTER 1313. 63' 1190,644 OF SECTION 14, T-12-N; R-19-W PERRY TOWNSHIP N. W. CORNER OF EAST 12 of S.E. Ky DIANE B. WHEELER HOCKING COUNTY, OXIO N64- 29'-16"E 164-369 N 83°- 23-34 6 N38-01-29"E 80.34 NATIONAL BANK OF NORTH CAROLINA 208-697 NG-52'-05'E N50.27' 49"W CHARLES FOUT PAMELA SCHOBELOCK TRACT # Z 199-79 18.6036 ACRES N 13-41-37 E SCALE 1-200 168,20 N7º- 27'- 51"E ROBERT & PATRICIA 186,69 PETRY 154.342 N 52"- 37'- 27" W 118.64 REFERENCES LEDGEND N36 .32-34 W O: 1/8" IRON PIN WITD CAP SET DEEDS AS NOTED 328,23 PREVIOUS SURVEYS OF RECORD TRACT #1 . IRON PIN FOUND COUNTY TAX MAPS 62.9058 ACRES LEMUEL MCNICHOLS 0 = 1/2" IRON PIPE FOUND EXISTING MONUMENTATION N 69:35:08"W A = % IRON PIN W/I.D. CAP FOUND 81-602 NOTE: NA1-07-05'W A = NAIL SET BEARINGS TAKEN FROM A PREUIOUS · = POINT SURVEY AND ARE FOR THE DETERMINATION N 31-19-54"H OF ANGLES ONLY 129.85 RICHARD & MILDRED PURDY N20°-55'-43"W 210-52 RAYMOND 4 GOLDIE MUELLER Approved - Mathematically 126-597 N 19"- 19-29 W locking County Engineer's office Louises: 4-25-69 MICHAEL & ROSA GIERHART 195-633 I HEREBY CERTIFY THAT AN ACTUAL SURVEY WAS MADE UNDER MY DIRECT SUPERYISION MILDRED HARTSHORN, et al OF THE PREMISES SHOWN HEREON ON THE 1/ DAY OF APRIL 1984 AND THAT THE PLAT IS A CURRECT 168-585 186-914 REPRESENTATION OF THE PREMISES AS DETERMIND BY SAID SURVEY I FURTHER CERTIFY THAT THERE ARE NO ENCHROACH MENTS EITHER WAY ACROSS ANY G EAST YL OF S.E. YY BOUNDARY LINE EXCERT AS SHOWN HEREON SECTION 13 1304.65 SECTION 14 SECTION ZA LINE N 86°-15'-58" W SECTION SECTION 23 S.E. COR OF SECTION 14 ONIO PROFESSIONAL SURVEYOR NO. 6044 T-12-N; R-19-W PERRY TWA EMMET & MILDRED REED 3.45.0000 DOMALO & BERNICE MARSHALL 180- 508 205.655



DESCRIPTION OF SURVEY FOR RICHARD PURDY TRACT NO. 1

Being a part of the tract of land in the name of Richard and Mildred Purdy as recorded in Deed Book 210 at page 52, Hocking County Recorder's Office, said tract being situated in the east half of the southeast quarter of Section 14, T12N, R19W, Perry Township, Hocking County, State of Ohio, and more particularly described as follows:

car

Beginning at a 5/8" iron pin with a plastic identification found on the southeast corner of Section 14, T12N, R19W;

Thence with the south line of Section 14, North 86° 15' 58" West a distance of 1304.65 feet to a 5/8" iron pin with a plastic identification cap found on the southwest corner of the east half of the southeast quarter of said section;

Thence leaving the south line of Section 14 and with the west line of the east half of the southeast quarter, North 4° 55' 39" East a distance of 396.08 feet to an iron pin found;

Thence continuing with said west line, North 3° 57' 06" East, passing through an iron pin found at 199.07 feet, going a total distance of 1994.04 feet to a 1/2" iron pipe found;

Thence continuing with said west line, North 5° 06' 58" East a distance of 346.11 feet to a 1/2" iron pipe found on the northwest corner of the east half of the southeast quarter;

Thence with the north line of said southeast quarter, South 83° 30' 50" East a distance of 1190.644 feet to a point in the center of Township Road No. 140 from which a 5/8" iron pin with a plastic identification cap set bears South 38° 46' 20" West a distance of 29.84 feet;

Thence leaving said north line and with the center of said road, South 10° 40' 19" East a distance of 66.42 feet to a nailser;

Thence leaving the center of said road South 61° 02' 49" West a distance of 191.51 feet to a 5/8" iron pin with a plastic identification cap set;

Thence South 64° 29' 16" West a distance of 188.75 feet to a 5/8" iron pin with a plastic identification cap set;

Thence South 83° 23' 34" West a distance of 149.76 feet to a 5/8" iron pin with a plastic identification cap set;

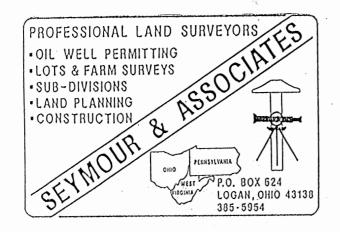
Thence South 38° 01' 29" West a distance of 80.34 feet to a 5/8" iron pin with a plastic identification cap set;

Thence South 6° 52' 05" West a distance of 313.92 feet to a 5/8" iron pin with a plastic identification cap set;

Thence South 5° 22' 49" East a distance of 116.30 feet to a 5/8" iron pin with a plastic identification cap set;

[continued]

page 1



DESCRIPTION OF SURVEY FOR RICHARD PURDY TRACT NO. 1

[continued from page 1]

Thence South 13° 41' 37" West a distance of 168.20 feet to a 5/8" iron pin with a plastic identification cap set;

Thence South 7° 27' 51" West a distance of 186.64 feet to a 5/8" iron pin with a plastic identificATION CAP SET:

Thence South 52° 37' 27" East a distance of 118.64 feet to a 5/8" iron pin with a plastic identification cap set;

Thence South 36° 32' 34" East a distance of 328.23 feet to a 5/8" iron pin with a plastic identification cap set;

Thence South 69° 35' 08" East a distance of 87.23 feet to a 5/8" iron pin with a plastic identification cap set;

Thence South 41° 07' 05" East a distance of 141.45 feet to a 5/8" iron pin with a plastic identification cap set;

Thence South 31° 19' 54" East a distance of 129.85 feet to a 5/8" iron pin with a plastic identification cap set;

Thence South 20° 55' 43" East a distance of 101.95 feet to a 5/8" iron pin with a plastic identification cap set;

Thence South 19° 19' 29" East a distance of 88.18 feet to a 5/8" iron pin with a plastic identification cap found on the east line of Section 14;

Thence with said east line, South 4° 37' 42" West a distance of 824.00 feet to the place of beginning, containing 62.9058 acres, more or less, subject to all easements of record.

The bearings used in the above described tract were derived from a previous survey and are for the determination of angles only.

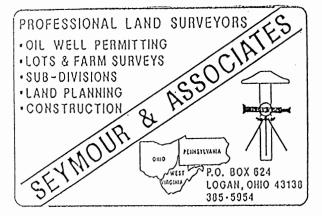
The above described tract was surveyed by George F. Seymour, Ohio Registered

Surveyor No. 6044, April 11, 1989.

Approved - Mathematically Hecking County Engineer's office

By Pr FM Date 4-19-82

*Revised 4-25-89



DESCRIPTION OF SURVEY FOR RICHARD PURDY TRACT NO. 2

Being a part of the tract of land in the name of Richard and Mildred Purdy as recorded in Deed Book 210 at page 52, Hocking County Recorder's Office, said tract being situated in the east half of the southeast quarter of Section 14, T12N, R19W, Perry Township, Hocking County, State of Ohio, and more particularlt described as follows:

Beginning at a 5/8" iron pin with a plastic identification cap found on the east line of Section 14, from which a 5/8" iron pin with a plastic identification cap found on the southeast corner of said section bears South 4° 37' 42" West a distance of 824.00 feet;

Thence leaving said section line, North 19° 19' 29" West a distance of 88.18 feet to a 5/8" iron pin with a plastic identification cap set;

Thence North 20° 55' 43" West a distance of 101.95 feet to a 5/8" iron pin with a plastic identification cap set;

Thence North 31° 19' 54" West a distance of 129.85 feet to a 5/8" iron pin with a plastic identification cap set;

Thence North 41° 07' 05" West a distance of 141.45 feet to a 5/8" iron pin with a plastic identification cap set;

Thence North 69° 35' 08" West a distance of 87.23 feet to a 5/8" iron pin with a plastic identification cap set;

Thence North 36° 32' 34" West a distance of 328.23 feet to a 5/8" iron pin with a plastic identification cap set;

Thence North 52° 37' 27" West a distance of 118.64 feet to a 5/8" iron pin with a plastic identification cap set;

Thence North 7° 27' 51" East a distance of 186.64 feet to a 5/8" iron pin with a plastic identification cap set;

Thence North 13° 41' 37" East a distance of 168.20 feet to a 5/8" iron pin with a plastic identification cap set;

Thence North 5° 22' 49" West a distance of 116.30 feet to a 5/8" iron pin with a plastic identification cap set;

Thence North 6° 52' 05" East a distance of 313.92 feet to a 5/8" iron pin with a plastic identification cap set;

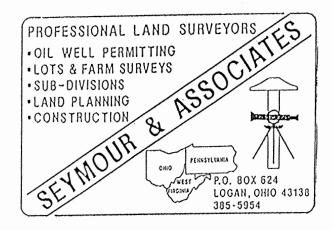
Thence North 38° 01' 29" East a distance of 80.34 feet to a 5/8" iron pin with a plastic identification cap set;

Thence North 83° 23' 34" East a distance of 149.76 feet to a 5/8" iron pin with a plastic identification cap set;

Thence North 64° 29' 16" East a distance of 188.75 feet to a 5/8" iron pin with a plastic identification cap set;

Thence North 61° 02' 49" East a distance of 191.51 feet to a nail in the center of Townahip Road 140;

Thence with the center of said road, North 10° 40' 19" West a distance of 66.42 feet to a point on the north line of the southeast quarter from which a 5/8" iron pin with a plastic identification cap set bears South 38° 46' 20" West a distance of 29.84 feet;



DESCRIPTION OF SURVEY FOR RICHARD PURDY TRACT NO. 2

[continued from page 1]

Thence leaving the center of said road and with the north line of said southeast quarter, South 83° 30' 50" East a distance of 122.986 feet to an iron pin found on the northeast quarter of said southeast quarter;

Thence with the east line of Section 14, South 3° 35' 56" West a distance of 561.36 feet to an iron pin found;

Thence continuing with said east line, South 4° 37' 42" West a distance of 1287.85 feet to the place of beginning, containing 18.6036 acres, more or less, subject to the right of way of Township Road No. 140 and all easements of record.

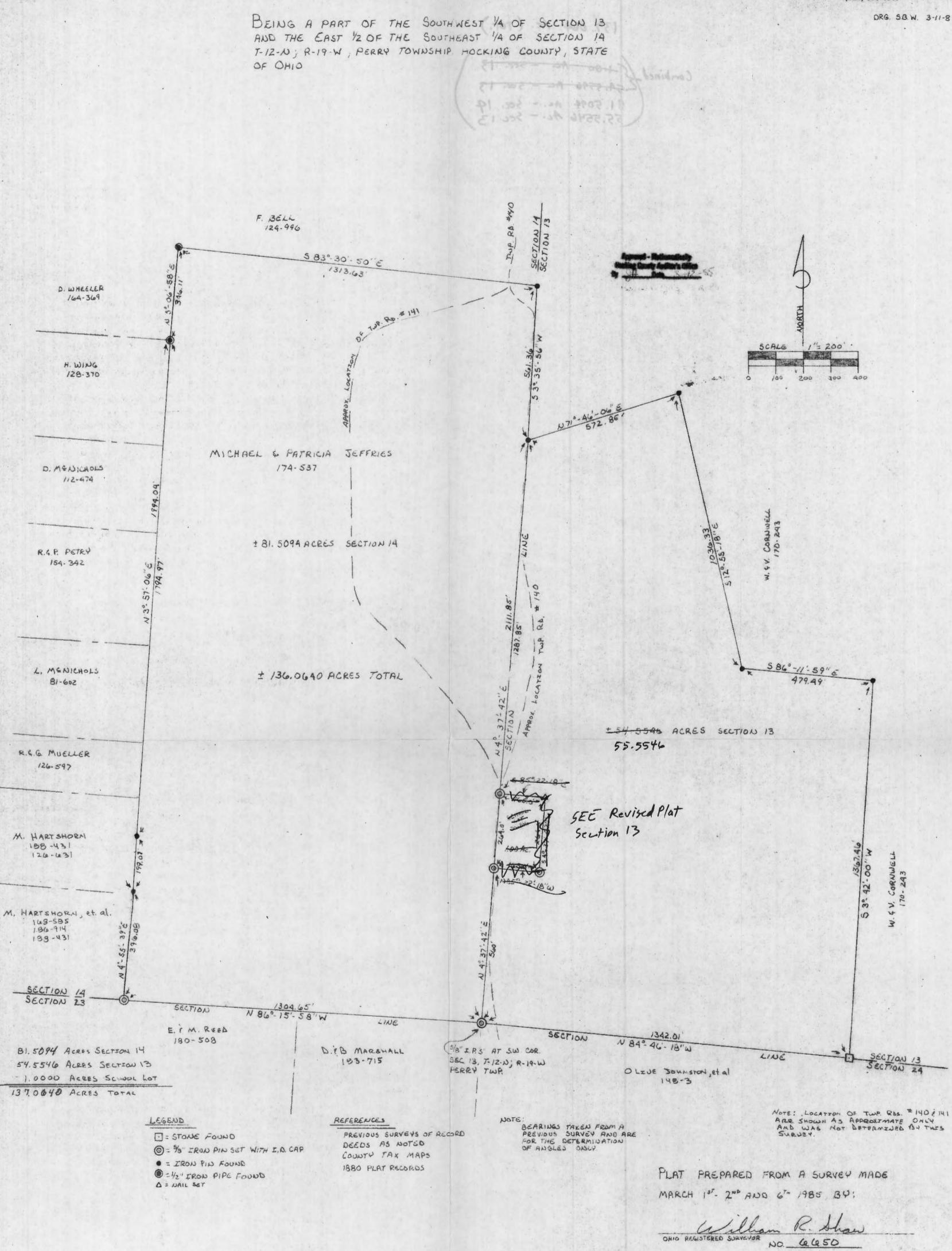
The bearings used in the above described tract were derived from a previous survey and are for the determination of angles only.

The above described tract was surveyed by George F. Seymour, Ohio Registered Surveyor No. 6044, April 11, 1989.

Approved - Mathematically Hocking County Edgineer's office

Revised 4-25-89

DRG. SB.W. 3-11-85



Revised 3-2-89

REUTSED 3-15-95 WPS.

Description of Survey for Richard Purdy

TRACT #1

Being a part of the tract of land last transferred to Michael R. and Patricia L. Jeffries as recorded in Deed Book 174 at page 537, Hocking County Recorder's Office, said tract being a part of the southwest quarter of Section 13, T12N, R19W, Perry Township, Hocking County, State of Ohio, and being more particularly described as follows:

Beginning at a 5/8" iron pin with I.D. cap set at the southwest corner of Section 13, T12N, R19W;

Thence with the Section line, North 4 37' 42" East, passing 5/8" iron pins with I.D. caps set at 560.00 feet and 824.00 feet, going a total distance of 2111.85 feet to an iron pin found;

Thence leaving the section line, North 71 46' 06" East a distance of 572.85 feet to an iron pin found;

Thence South 12°55' 18" East a distance of 1036.33 feet to an iron pin found on the north line of the southwest quarter of the southwest quarter of said section;

Thence South 86° 11' 59" East a distance of 479.49 feet to an iron pin found at the northeast corner of said quarter quarter section;

Thence South 3 42' 00" West a distance of 1367.46 feet to a stone found at the southeast corner of said quarter quarter section;

Thence with the south line of said section, North 84° 46' 18" West a distance of 1342.01 feet to the place of beginning, containing 55.5546 acres, more or less, subject to the right of way of Township Road No. 140 and all easements of record.

The bearings used were derived from a previous survey and are to be used for the determination of angles only.

The above description was prepared from a survey made on March 1st, 2nd, and 6th, 1985, by William R. Shaw, Ohio Professional Surveyor No. 6650.

Approved - Mathematically
Hocking County Auditor's Office
By Ha Date 3-Z-89

William Than

William R. Shaw & Associates, Inc.

Consult	ling	Engineers	ε	Surveyors	
---------	------	-----------	---------------	-----------	--

WILLIAM R. SHAW, P.E., P.S.

PHONE 614 - 385-4349 63 WEST MAIN ST. LOGAN, OHIO 43138

Description of Survey for Richard Purdy

Being the tract of land last transferred to Michael R. and Patricia L. Jeffries as recorded in Deed Book 174 at page 537, Hocking County Recorder's Office, said tract being a part of the southwest quarter of Section 13, and the east half of the southeast quarter of Section 14, T12N, R19W, Perry Township, Hocking County, State of Chio, and being more particularly described as follows:

Beginning at a 5/8" iron pin with I.D. cap set in a stump at the southeast corner of Section 14, T12N, R19W;

Thence with the south line of said section, North 86° 15' 58" West a distance of 1304.65 feet to a 5/8" iron pin with I.D. cap set at the southwest corner of the east half of the southeast quarter of said section;

Thence leaving the south line of section 14, and with the west line of the east half of said southeast quarter, North 4° 55' 39" East a distance of 396.08 feet to an iron pin found;

Thence North 3° 57' 06" East, passing an iron pin found at 199.07 feet, going a total distance of 1994.04 feet to a 1/2" iron pipe found;

Thence North 5° 06' 58" East a distance of 346.11 feet to a 1/2" iron pipe found at the northwest corner of the east half of the southeast quarter of said section:

Thence South 83° 30' 50" East a distance of 1313.63 feet to an iron pin found on the section line at the northeast corner of the southeast quarter of said section:

Thence with the east line of said section, South 3° 35' 56" West a distance of 561.36 feet to an iron pin found in the centerline of Township Road No. 140;

Thence leaving the section line, North 71° 46' 06" East a distance of 572.85 feet to an iron pin found;

Thence South 12° 55' 18" East a distance of 1036.33 feet to an iron pin found;

Thence South 86° 11' 59" East a distance of 479.49 feet to an iron pin found at the northeast corner of the southwest quarter of the southwest quarter of Section 13;

Thence South 3° 42' 00" West a distance of 1367.46 feet to a stone found at the southeast corner of said quarter quarter on the south line of Section 13;

Thence with the south line of said section, North 84° 46' 18" West a distance of 1342.01 feet to the place of beginning, containing 137.0640 acres, more or less.

Excepting a 1.00 acre tract known as the school lot #7 and an additional school lot conveyed by Martin B. Notestone to the Board of Education of Perry Township in Deed Book 30 at page 206 and described as follows:

(continued)

William R. Shaw & Associates, Inc.

Consulting	Engineers	Er	Surveyors	
Consuming	Littliteers	0	Durveyors	

WILLIAM R. SHAW, P.E., P.S.

PHONE 614 · 385 · 4349 63 WEST MAIN ST. LOGAN, OHIO 43138

Description of Survey for Richard Purdy (continued)

Beginning at a 5/8" iron pin with I.D. cap set on the west line of Section 13, Ti2N, R19W, in the centerline of Township Road #140, from which the southwest corner of said section bears South 40 37' 42" West a distance of 560.00 feet;

Thence continuing with the west line of said section and Township Road #140, North 40 37' 42" East a distance of 264.00 feet to a 5/8" iron pin with I.D. cap set;

Thence leaving the section line, South 85° 22' 18" East a distance of 165.00 feet to a nail set;

Thence South 4° 37' 42' West a distance of 264.00 feet to a 5/8" iron pin with I.D. cap set;

Thence North 85° 22' 18" West a distance of 165.00 feet to the place of beginning, containing 1.00 acres, more or less.

The above description, after the 1.00 acre exception, contains 81.5094 acres, more or less, in Section 14, and 54.5546 acres, more or less, in Section 13, making a total of 136.0640 acres, more or less, subject to the right of ways of Township Roads #140 and #141 and all easements of record.

The bearings used in the above description were derived from a previous survey and are for the determination of angles only.

The above description was prepared from a survey made on March 1 thru 6, 1985, by William R. Shaw, Chio Registered Surveyor No. 6650.

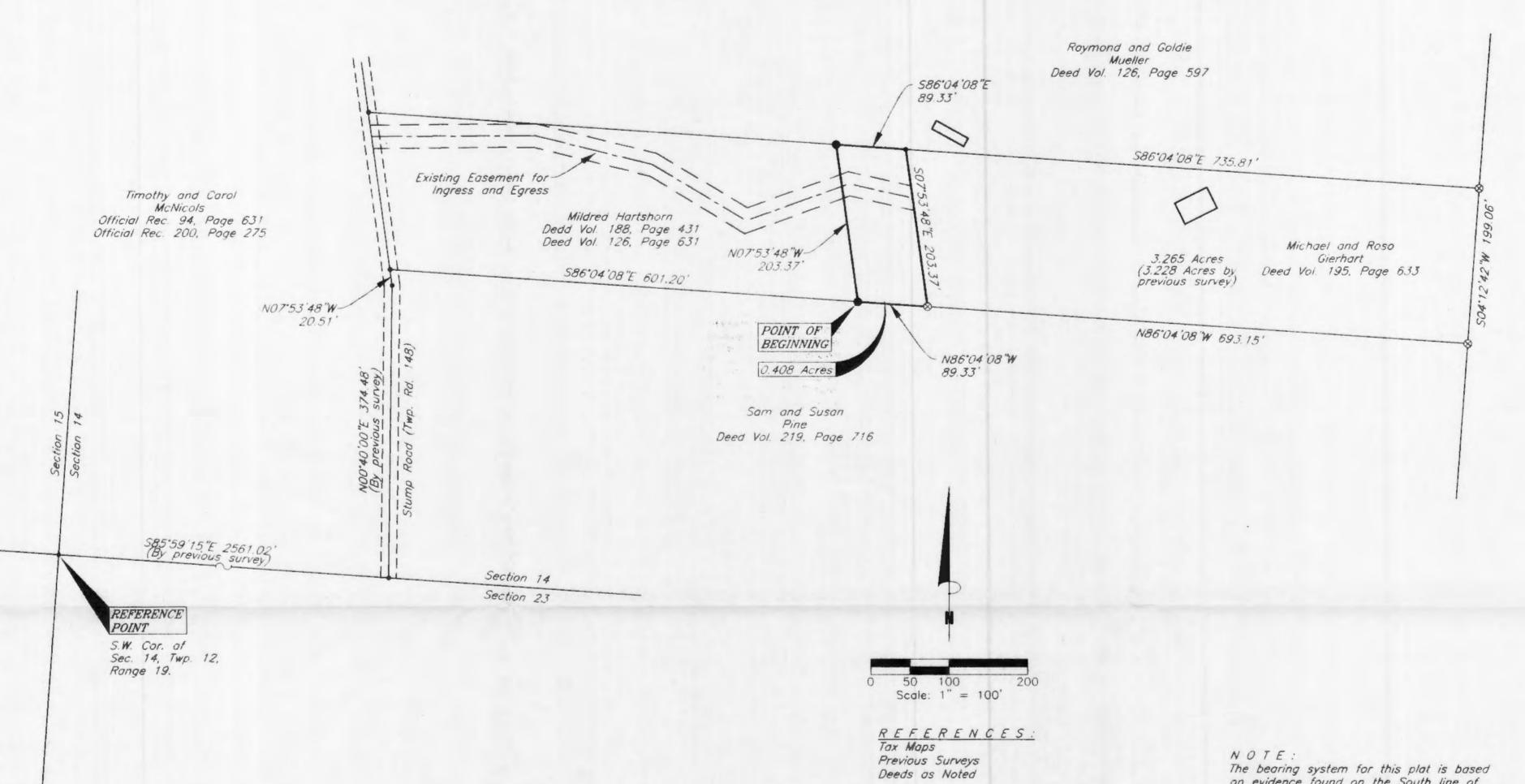
Wilham R. Shaw

SEE Revised Desc Attached

Approved - Mathematically
Hocking County Auditor's Office
By 30 Date 3-18-85

PLAT OF SURVEY

Situated in the State of Ohio, County of Hocking, Township of Perry and being a part of a parcel of land conveyed to Mildred Hartshorn in Deed Volume 188, Page 431 and Deed Volume 126, Page 631 and located in Section 14, Township 12, Range 19



CONDITIONAL APPROVAL!

LEGEND

- 5/8" iron pin set 30" in length with plastic ID cap inscribed "CASSELL S-6378"
- 3/4" iron pipe found with plastic ID cap inscribed "VISTA S-6378"
- Point

480H.

TRANSFER Not to be used as separate building site or transferred as an independent parcel in the future without Planning Commission and/or Health Department approval

Approved - Mathematically Hocking County Engineer's Office

BY FN CW DATE 12-05-02 Need Health Dept. Apr. on Remarde


I hereby certify that this plat was prepared from on actual field survey of the premises in Nov of 2007 and from existing public records and that said plat correctly shows the limits of the parcel to be conveyed.

This certification was made by me on this 05 th day of Dec , 2007.

L. Cassell Ohio Professional Surveyor No. 6378



on evidence found on the South line of Section 14 and bears S 85 * 59' 15" E and is for the determination of angles only.





PROFFESIONAL LAND SURVEYING

20525 Buena Vista Rd. Rockbridge, OH 43149 (740) 969-0024



DESCRIPTION OF A 0.408 ACRE PARCEL

Situated in the State of Ohio, County of Hocking, Township of Perry and being a part of a parcel of land conveyed to Mildred Hartshorn (hereinafter referred to as "Grantor") in Deed Volume 188, Page 431 and Deed Volume 126, Page 631 and located in Section 14, Township 12, Range 19 and being more particularly described as follows:

Commencing for reference at the Southwest corner of Section 14, Township 12, Range 19 as referred to in the description of a parcel of land conveyed to Michael and Rosa Gierhart in Deed Volume 195, Page 633;

Thence S 85° 59' 15" E along the South line of Section 14 a distance of 2561.02 feet (said bearing and distance referred to in the aforementioned Gierhart parcel) to a point, said point being in the center of Stump Road (Township Road 148;

Thence N 00° 40′ 00" E along the center of Stump Road a distance of 374.48 feet to a point (said bearing and distance referred to in the aforementioned Gierhart parcel;

Thence N 07° 53' 48" W continuing along the center of Stump Road a distance of 20.51 feet to a point, said point being the Grantor's Southwesterly property corner and the Northwesterly property corner of a parcel of land conveyed to Sam and Susan Pine in Deed Volume 219, Page 716;

Thence S 86° 04' 08" E along the Grantor's Southerly property line and the Northerly property line of the aforementioned Pine parcel a distance of 601.20 feet to an iron pin set and the **TRUE POINT OF BEGINNING** for the parcel herein described;

Thence N 07° 53' 48" W through the Grantor's lands a distance of 203.37 feet to an iron pin set, said iron pin being on the Grantor's Northerly property line and the Southerly property line of a parcel of land conveyed to Raymond and Goldie Mueller in Deed Volume 126, Page 597;

Thence S 86° 04' 08" E along the Grantor's Northerly property line and the Southerly property line of the aforementioned Mueller parcel a distance of 89.33 feet to a point, said point being the Grantor's Northeasterly property corner and the Northwesterly property corner of a parcel of land conveyed to Michael and Rosa Gierhart in Deed Volume 195, Page 633;

Thence S 07° 53' 48" E along the Grantor's Easterly property line and the Westerly property line of the aforementioned Gierhart parcel a distance of 203.37 feet to a ¾ inch iron pipe found with a plastic identification cap inscribed "VISTA S-6378", said iron pin being the Grantor's Southeasterly property corner, the Southwesterly property corner of the aforementioned Gierhart parcel and on the Northerly property line of the aforementioned Pine parcel;

Thence N 86° 04' 08" W along the Grantor's Southerly property line and the Northerly property line of the aforementioned Pine parcel a distance of 89.33 feet to the point of beginning, containing 0.408 Acres, more or less and subject to all legal easements and rights of way of record.

All iron pins set are 5/8-inch iron pins 30" in length with plastic identification caps inscribed "CASSELL S-6378."

The bearing system for this description is based on the South line of Section 14, Township 12, Range 19 and bears S 85° 59' 15" E and is for the determination of angles only.

This description was prepared on Nov. 27, 2002 by Jerry L. Cassell, Ohio Professional Surveyor No. 6378 and is based on an actual field survey of the premises in April of 2001 and existing public records.

JERRY L CASSELL S-6378

Jerry L. Cassell, P.S.

CONDITIONAL APPROVAL/ TRANSFER Not to be used as separate building site or transferred as an independent parcel in the future without Planning Commission and/or Health Department approval

Approved - Mathematically Hocking County Engineer's Office

Needs Health Pest Agroval
on Remainder

BETHE A PAR OF THE NEW OF SEE IN PEDEN TWA, T-12W, R-AW, ACKERS CO. OMEO J. ET KEEN 08. VOL. 31, 82,25C (SELU) A. E.F. GOOVERT VUL. 198, 86.43 R. SHORT 1281.35 105-499 24.82 R. E.G. 1305.52 MELLE 116 - 344 ALE COR SEE. IA. PEDON TUP. 111.173 Acres (O.R. VOL. 238, PE. 794) 713.89 688.89 recious & Itemest weened S. EM. UAL VOL. 205, 82:50 (come ! " - 200") O = TO XOO DOON TOXX) W(ED CAD \$ = 1/2 x00 I soul soul (soul ver) AND CELIN (12) 3-2 (100) · - and Paul (40.) 582°0648 E 0 - RR == (-D.) 150.93 I - muc mounter (100) Approved - Mathematically Hocking County Engineer's Office BY PN CW DATE 10-29-GE JC85.15 18. M 2599.91 D. Hace and brown REFERENCES: 00.76,95,292 D. MICHERIAS VOL. IND. PE. TA COUNTY YAK PLANS after an express DE00 (A0 1000) THE DESIGNATION STATE STATES TOUR TOUR 40 Oct. 23, 2002, 754;

DESCRIPTION OF SURVEY FOR MR. & MRS. THOMAS DUNDON

Being the tract of land described in Vol. 238, Pg. 794, Hocking Co. Official Records, situated in the NE 1/4 of Sec. 14, Perry Twp., T-12N, R-49W, Hocking Co., Ohio, and being more particularly described as follows:

Beginning at a stone monument found on the NE corner of said Sec. 14;

Thence, with the east line of said section, S 8 degrees 12' 50" W, passing an iron pin previously set at 1879.05 ft., going a total distance of 2047.90 ft. to an iron pin found, said pin being within the right-of-way of Twp. Rd. No. 140;

Thence, with the north line of the S 1/2 the SE 1/4 of the NE 1/4 and the S 1/2 the SW 1/4 of the NE 1/4, N 82 degrees 12' 18" W, passing and iron pin set at 2569.91 ft., going a total distance of 2599.91 ft. to an iron pin found on the west line of said NE 1/4;

Thence, with said west line and within the right-of-way of Twp. Rd. No. 148 the following two (2) courses:

- 1) N 8 degrees 12' 22" E a distance of 504.98 ft. to a R/R spike found;
- 2) N 8 degrees 57' 30" E a distance of 90.07 ft. to an iron pin found;

Thence, leaving said west line and with the boundaries of the 10.000 acre tract described in Vol. 205, Pg. 50, the following four (4) courses:

- 1) S 56 degrees 52' 05" E a distance of 631.26 ft. to an iron pipe found;
- 2) S 82 degrees 06' 48" E a distance of 150.93 ft. to an iron pipe found;
- 3) N 7 degrees 54' 34" E a distance of 712.04 ft. to an iron pipe found;
- 4) N 83 degrees 05' 26" W, passing an iron pin set at 688.89 ft., going a total distance of 713.89 ft. to a damaged iron pipe found on the west line of the NE 1/4;

Thence, with said west line and within the right-of-way of Twp. Rd. No. 148, N 8 degrees 35' 33" E a distance of 983.89 ft. to a point;

Thence, leaving said west line and with the north line of Sec. 14 the following two (2) courses:

- 1) S 82 degrees 46' 26" E, passing and iron pin found at 24.82 ft., going a total distance of 1281.35 ft. to a stone monument found;
- 2) S 82 degrees 47' 22" E a distance of 1305.52 ft. to the place of beginning, containing 111.173 acres, more or less, and being subject to the rights-of-way of Twp. Rd. No. 140, Twp. Rd. 148 and all valid easements.

Cited bearings are based on the east line of Sec. 14 as running S 8 degrees 12' 50" W. All iron pins described as being set are 5/8" X 30" with and attached plastic identification cap.

All iron pins described as being previously set are ½" X 30" with an attached plastic identification cap.

The above description is the result of an actual survey made by Michael P. Berry, Ohio Registered Surveyor No. 6803, from October 14 to October 23, 2002.

Approved - Mathematically Hocking County Engineer's Office

BY EN CW DATE 10-29-62

Michael P. Berry

#6803

SETUL A PART OF THE NEW OF THE NWY OF SEC. A PENRY TWP., T-12N, R-AW,

NOTE: CITED BEARING AS SHED ON THE BEARING STEW OF THE MITS AL. TRACT DESIGNATION IN OR. YOL. 238, FC. 794. R. EV. SLET REPERSIONS: VOL. 119, PE. 570 COUNTY THE PLATS 3 EVEYS OF RECORD (2" 2001 PARE(E) BEARS NIZO, OF 10"W DESTON CAS RECED 4 15.00 Ft. Dean Cot.) (55E.11) (SE.4) 283.35 K.E 677.24 LIN COR OF THE NEW (382.11) OF THE NWY OF SE. (SEC. K) M, T-124, 5-19W L. GEV35. JE. 250.37.398.20 * The state of the R. EG. MENLER VOL. 116, Ro. 344 APPROVED MATHEMATICALLY 583.45,00.5 Hocking County Engineer's Office By: M. Date: M.OLD. 17.Y. 13 648.59. 30.000 Aclas (PT. 0= VOL. 169, PG. CAA 58°35'33'W (SCALE: 1=200) EO.R. VOL. 39A, PG. 22A) 587.80 0 = 40 X30 DON PIN(S) W/1/4" PLASTIC ID CAP STAND "MD35-6803" (=) 27 TEN PITE (=) DAMAGED !" IRN DEDE (ID.) 58°5131"W J(85,11,24,1)) VOL. 205, PL.50 126.93 46.00 1306.76 SED EDAM VENDE MOST CERTED TANS 13,20,12,137 上くろう ひりくりか -(1-17-13) VOL. 169, PG. 6AA 0.2.394, 8.224 ECSD. CLEXENAR CLESTEDER COTHO

DESCRIPTION OF SURVEY FOR MRS. LYNN ROYER

Being a part of a tract of land described in Vol. 394, Pg. 224, Hocking Co. Official Records, situated in the NE ¼ of the NW ¼ of Sec. 14 Perry Twp., T-12N, R-19W, Hocking Co., Ohio, and being more particularly described as follows:

Beginning at an iron pin set on the NW corner of said NE ¼ of the NW ¼, said pin being referenced by a ½" iron pipe found which bears N 29 degrees 05' 10" W a distance of 15.08 ft.;

Thence, with the north line of said NE ¼ of the NW ¼, S 83 degrees 35' 56" E a distance of 677.24 ft. to a ½" iron pipe found;

Thence leaving said north line and with the west and south lines of tracts described in O.R. Vol. 398, Pg. 936 and Vol. 116, Pg. 344 the following two (2) courses:

- 1) S 7 degrees 41' 52" W, a distance of 394.62 ft. to a 1/2" iron pipe found;
- 2) S 83 degrees 45' 02" E a distance of 648.59 ft. to an iron pin set on the east line of the NW ¼ of Sec. 14;

Thence with said east line and within the right-of-way of Twp. Rd. No. 148 (Stump Rd.) the following two (2) courses:

- 1) S 8 degrees 35' 33" W a distance of 587.80 ft. to a damaged 1" iron pipe found;
- 2) S 8 degrees 57' 31" W a distance of 186.93 ft. to a point;

Thence, with a new line, N 85 degrees 11' 54" W, passing an iron pin set at 6.04 ft., going a total distance of 1306.76 ft. to an iron pin set on the west line of the NE ¼ of the NW ¼;

Thence, with said west line, N 7 degrees 21' 41" E a distance of 1203.57 ft. to the place of beginning, containing 30.000 acres, more or less, and being subject to the right-of-way of Twp. Rd. 148 and all valid easements.

Cited bearings are based on the bearing system of the 111.173 Ac. tract described in O.R. Vol. 238, Pg. 794.

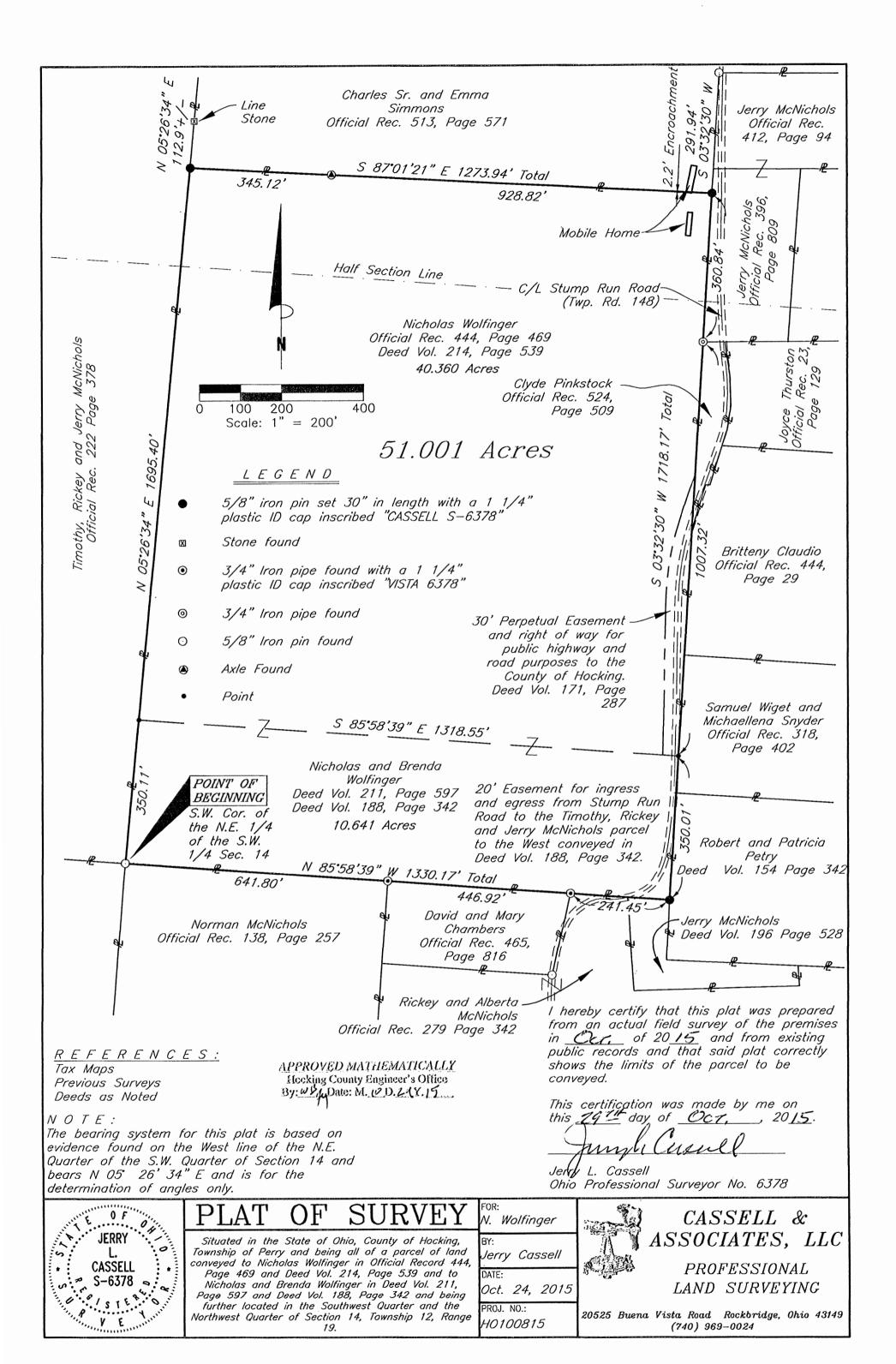
All iron pins described as being set are 5/8" X 30" with a 1 1/4" plastic I.D. cap stamped "M.P.B. S-6803".

The above description is the result of an actual survey made by Michael P. Berry, Ohio Registered Surveyor NO. 6803, on Dec. 13, 2012.

Michael P. Berry

_

#6803



DESCRIPTION OF A 51.001 ACRE PARCEL

Situated in the State of Ohio, County of Hocking, Township of Perry and being all of a 40.60 Acre parcel of land conveyed to Nicholas Wolfinger in Official Record 444, Page 469 and Deed Volume 214, Page 539 and all of a 10.50 Acre parcel of land conveyed to Nicholas and Brenda Wolfinger in Deed Volume 211, Page 597 and Deed Volume 188, Page 342 (all of the above being hereinafter referred to as "Grantor") and being further located in the Southwest Quarter and the Northwest Quarter of Section 14, Township 12, Range 19.

BEGINNING at a 5/8 inch iron pin found at the Southwest corner of the Northeast Quarter of the Southwest Quarter of Section 14, Township 12, Range 19, said pin being the Grantor's Southwesterly property corner, the Southeasterly property corner of a parcel of land conveyed to Timothy, Rickey and Jerry McNichols in Official Record 222, Page 378 and the Northwesterly property corner of a parcel of land conveyed to Norman McNichols in Official Record 138, Page 257;

Thence N 05° 26' 34" E along the Grantor's Westerly property line and the Easterly property line of the aforementioned Timothy, Rickey and Jerry McNichols parcel a distance of 1695.40 feet to an iron pin set (passing a point at 350.11 feet, said point being the Northwesterly corner of the Nicholas and Brenda Wolfinger parcel and the Southwesterly corner of the Nicholas Wolfinger parcel), said iron pin being the Grantor's Northwesterly property corner and the Southwesterly property corner of a parcel of land conveyed to Charles, Sr. and Emma Simmons in Official Record 513, Page 571;

Thence S 87° 01' 21" E along the Grantor's Northerly property and the Southerly property line of the aforementioned Simmons parcel a distance of 1273.94 feet to an iron pin set (passing an axle found at 345.12 feet), said iron pin being the Grantor's Northeasterly property corner, the Southeasterly property corner of the aforementioned Simmons parcel and on the Westerly property line of a parcel of land conveyed to Jerry McNichols in Official Record 396, Page 809;

Thence S 03° 32' 30" W along the Grantor's Easterly property line, the Westerly property line of the aforementioned Jerry McNichols in Official Record 396, Page 809, the Westerly property line of a parcel of land conveyed to Clyde Pinkstock in Official Record 524, Page 509, the Westerly property line of a parcel of land conveyed to Britteny Claudio in Official Record 444, Page 29, the Westerly property line of a parcel of land conveyed to Samuel Wiget and Michaellena Snyder in Official Record 318, Page 402 and the Westerly property line of a parcel of land conveyed to Robert and Patricia Petry in Deed Volume 154, Page 342 a distance of 1718.17 feet to an iron pin set (passing a ¾ inch iron pipe found at 360.84 feet and a point at 1368.16', said point being the Southeasterly corner of the Nicholas Wolfinger parcel and the Northeasterly corner of the Nicholas and Brenda Wolfinger parcel), said iron pin being the Grantor's Southeasterly property corner and the Northeasterly property corner of a parcel of land conveyed to Jerry McNichols in Deed Volume 196, Page 528;

Thence N 85° 58' 39" W along the Grantor's Southerly property line, the Northerly property line of the aforementioned McNichols parcel, the Northerly property line of a parcel of land conveyed to Rickey and Alberta McNichols in Official Record 279, Page 342, the Northerly property line of a parcel of land conveyed to David and Mary Chambers in Official Record 465, Page 816 and the Northerly property line of the aforementioned Norman McNichols parcel a distance of 1330.17 feet (passing a ¾ inch iron pipe found with a 1 ¼ inch plastic identification cap inscribed "VISTA 6378" at 241.45 feet and a ¾ inch iron pipe found with a 1 ¼ inch plastic identification cap inscribed "VISTA 6378" at 688.37 feet) to the point of beginning, containing 51.001 acres (40.360 Acres in the Nicholas Wolfinger parcel and 10.641 Acres in the Nicholas and Brenda Wolfinger parcel), more or less, and subject to all legal easements and rights of way of record.

All iron pins set are 5/8-inch iron pins 30 inches in length with 1 1/4 inch plastic identification caps inscribed "CASSELL S-6378."

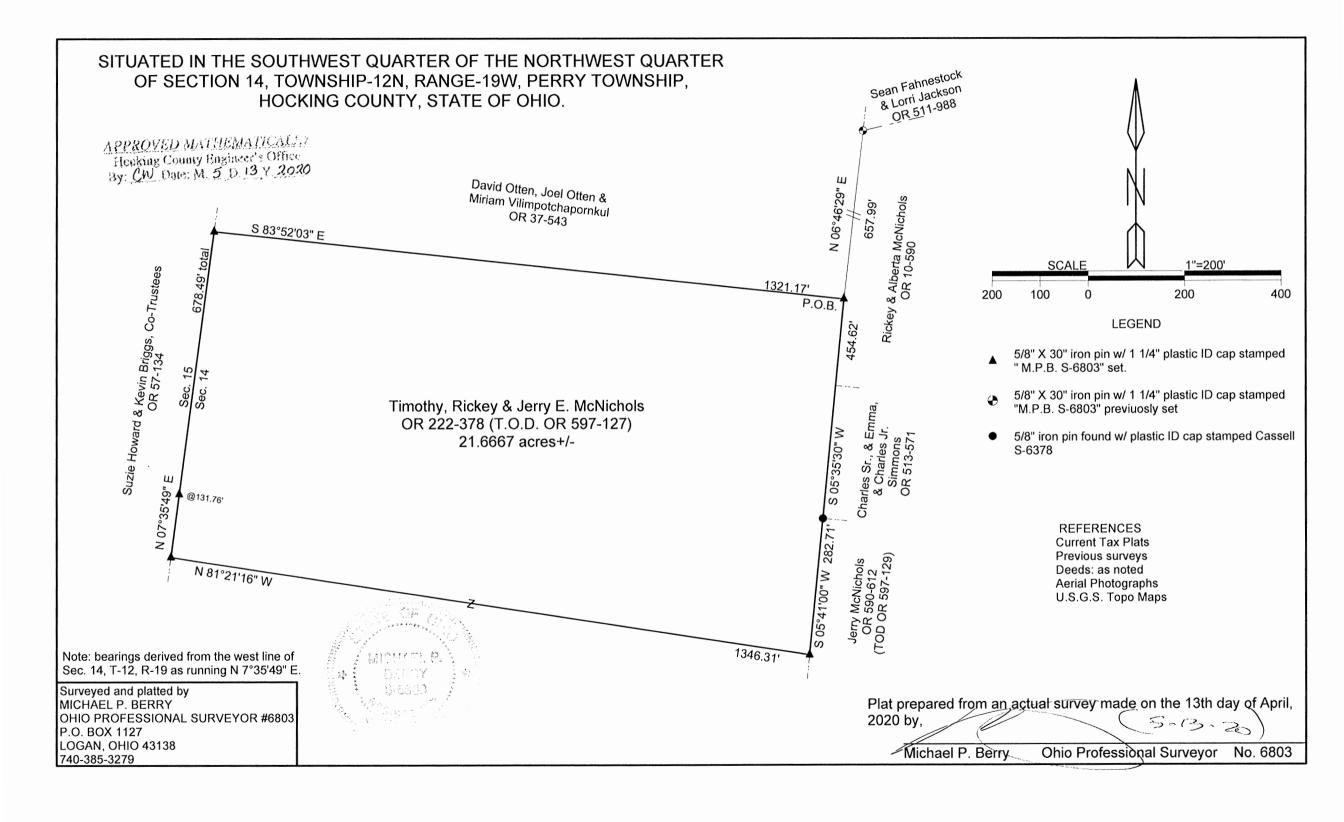
The bearing system for this description is based on the West line of the Northeast Quarter of the Southwest Quarter Section 14, Township 12, Range 19 and bears N 05° 26' 34" E and is for the determination of angles only.

This description was prepared on October 24, 2015 by Jerry L. Cassell, Ohio Professional Surveyor No. 6378 and is based on an actual field survey of the premises in October of 2015 and existing public records.

JERRY L CASSELL S-6378

Jerry L. Cassell. P.S.

APPROYED MATHEMATICALLY
Hocking County Engineer's Office
By: BD Date: M. 10D. 2 TY. 15



DESCRIPTION OF SURVEY FOR MR. RICK MCNICHOLS

Being a part of the 25 Ac. Tract 2 in O.R. Vol. 222, Pg. 378, situated in the SW ¼ of the NW ¼ of Sec. 14, Perry Twp., T-12N, R-19W, Hocking County, Ohio, and being more particularly described as follows:

Beginning at an iron pin set on the NE corner of said 25 Ac. tract from which an iron pin previously set on the SW corner of the 30.000 Ac. tract described in O.R. Vol. 511, Pg. 988, bears N 6 degrees 46' 29" E a distance of 657.99 ft.;

Thence with the east line of said SW ¼ of the NW ¼ the following two (2) courses:

- 1) S 5 degrees 35' 30" W a distance of 454.62 ft. to a Cassell iron pin found with 1 1/4" plastic I.D. cap stamped "Cassell S-6378";
- 2) S 5 degrees 41' 00" W a distance of 282.71 ft. to an iron pin set;

Thence, with a new line, N 81 degrees 21' 16" W a distance of 1346.31 ft. to an iron pin set on the west line of Sec. 14;

Thence, with said west line, N 7 degrees 35' 49" E, passing an iron pin set at 131.76 ft., going a total distance of 678.49 ft. to an iron pin set on the SW corner of the 15 Ac. tract described in O.R. Vol. 37, Pg. 543;

Thence, with the south line of said 15 Ac. tract, S 83 degrees 52' 03" E a distance of 1321.17 ft. to the place of beginning, containing 21.6667 acres, more or less, and being subject to all valid easements.

All iron pins described as being set or previously set are 5/8" X 30" with a 1 $\frac{1}{4}$ " plastic I.D. cap stamped "M.P.B. S-6803".

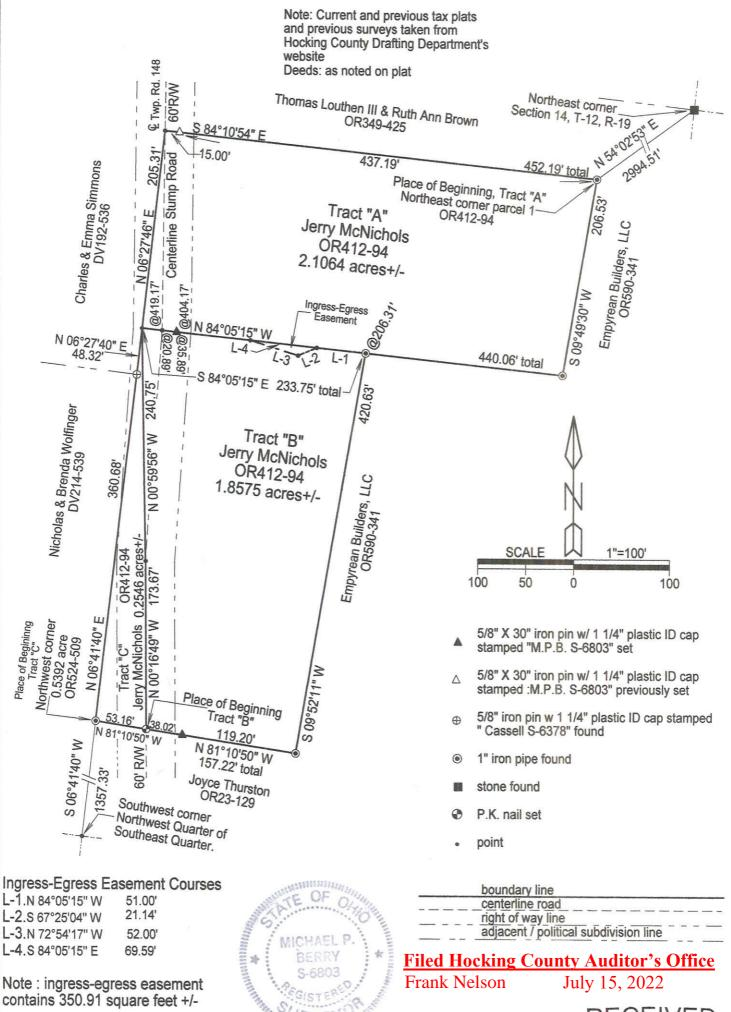
Cited bearings are based on the west line of Sec. 14 as running N 7 degrees 35' 49" E. The above description is the result of actual survey made by Michael P. Berry, Ohio Registered Surveyor No. 6803, on April 13, 2020.

APPROVED MAL COMATICALLY
Hocking County Engineer's Office
By: CW Date: M. 5 D. 13 Y 2020

Michael P. Berry

#6803

SITUATED IN THE SOUTHWEST QUARTER OF THE NORTHEAST QUARTER AND THE NORTHWEST QUARTER OF THE SOUTHEAST QUARTER OF SECTION 14, PERRY TOWNSHIP, T-12N, R19W, HOCKING COUNTY STATE OF OHIO.



Note: Cited bearings are based on the bearing system of the 8.000 acre tract described in O.R. Vol. 590, Pg. 341.

Surveyed and platted by MICHAEL P. BERRY OHIO PROFESSIONAL SURVEYOR #6803 P.O. BOX 1127 LOGAN, OHIO 43138 740-385-3279

Date: MOID. COY. 2022

RECEIVED

JUL 0 5 2022

HOCKING COUNTY ENGINEERS OFFICE

Plat prepared from an actual survey made on the 19th day of April, 2022 by,

Michael P. Berry

Onio Professional Surveyor No. 6803

DESCRIPTION OF SURVEY FOR JERRY MCNICHOLS

TRACT "A":

Being the tract last transferred as Parcel 1 in Vol. 412, Pg. 94, Hocking County Official Records, situated in the SW 1/4 of the NE 1/4 of Section 14, Perry Twp., T-12N, R-19W, Hocking County, Ohio, and being more particularly described as follows:

Beginning at a 1" iron pipe found on the NE corner of Parcel 1 of said O.R. Vol. 412, Pg. 94, said pipe being referenced by a stone monument found on the NE corner of said Section 14 which bears N 54 degrees 02' 53" E a distance of 2994.51 ft.;

Thence with the east and south lines of said tract the following two (2) courses:

1) S 9 degrees 49' 30" W a distance of 206.53 ft. to a 1" iron pipe found;

2) N 84 degrees 05' 15" W, passing a 1" iron pipe found at 206.31 ft., passing an iron pin set at 404.17 ft., and passing a point in the centerline of Twp. Rd. 148 at 419.17 ft., going a total distance of 440.06 ft. to a point on the west line of said SW 1/4 of the NE 1/4;

Thence, with said west line and within the right-of-way of Twp. Rd. 148, N 6 degrees 27' 46" E a distance of 205.31 ft. to a point on the NW corner of the tract herein described;

Thence leaving Twp. Rd. 148 and with part of the boundary of the 8.000 acre tract described in O.R. Vol. 599, Pg. 341, S 84 degrees 10' 54" E, passing an iron pin previously set at 15.00 ft., going a total distance of 452.19 ft. to the Place of Beginning, containing 2.1064 acres, more or less, and being subject to the right-of-way of 60 ft. wide Twp. Rd. 148 and all valid easements.

Cited bearings are based on the bearing system of the 8.000 acre tract described in O.R. 590, Pg. 341;

All iron pins described as being set or previously set are 5/8" X 30" with a 1 1/4" plastic I.D. cap stamped "M.P.B. S-6803".

The above description is the result of an actual survey made by Michael P. Berry, Ohio Registered Surveyor No. 6803, on April 19, 2022.

Michael P. Berry

APPROVED MATHEMATICALLY
Hooking County Engineer's Office
By: Date: MOLD 00 Y, 2022

#6803

RECEIVED

JUL 0 5 2022

HOCKING COUNTY ENGINEERS OFFICE

MICHAEL P.
BERRY
S-6803
GISTER
SUPPLE 108

Filed Hocking County Auditor's Office
Frank Nelson July 15, 2022

DESCRIPTION OF SURVEY FOR JERRY MCNICHOLS

TRACT "B":

Being a part of the tract of land described as Parcel 2 of Vol. 412, Pg. 94, Hocking County Official Records, situated in the SW 1/4 of the NE 1/4 and the NW 1/4 of the SE 1/4 of Section 14, Perry Twp., T-12N, R-19W, Hocking County, Ohio, and being more particularly described as follows:

Beginning for reference, at a 1" iron pipe found on the northwest corner of the 0.5392 acre tract described in O.R. Vol. 524, Pg. 509, said pipe being referenced by the SW corner of said NW 1/4 of the SE 1/4 which bears S 6 degrees 41' 40" W a distance of 1357.33 ft.;

Thence, with the north line of said 0.5392 acre tract, N 81 degrees 10" 50" W a distance of 53.16 ft. to a P.K. nail set in the center of 60 ft. wide Twp. Rd. 148 (Stump Run Rd.), said nail being the Principal Place of Beginning for the tract herein described;

Thence, with the centerline of said Twp. Road 148, N 0 degrees 16' 49" W a distance of 173.67 ft. to a point;

Thence, with a new line and within the right-of-way of said Twp. road, N 0 degrees 59' 56" W a distance of 240.75 ft. to a point on the SW corner of Parcel 1 of O.R. Vol. 412, Pg. 94;

Thence, with the south line of parcel 1, S 84 degrees 05' 15" E, passing a point in the centerline of Twp. Rd. 148 at 20.89 ft. and passing an iron pin set at 35.89 ft., going a total distance of 233.75 ft. to a 1" iron pipe found on the NE corner of the tract of which this survey is a part;

Thence with the east and south lines said Parcel 2 the following two (2) courses:

1) S 9 degrees 52' 11" W a distance of 420.63 ft. to a 1" iron pipe found;

2) N 81 degrees 10' 50" W, passing an iron pin set at 119.20 ft., going a total distance of 157.22 ft. to the Principal Place of Beginning, containing 1.8575 acres, more or less, and being subject to the right-of-way of 60 ft. wide Twp. Rd. 148 and all valid easements.

Cited bearings are based on the bearing system of the 8.000 acre tract described in O.R. 590, Pg. 341;

All iron pins described as being set or previously set are 5/8" X 30" with a 1 1/4" plastic I.D. cap stamped "M.P.B. S-6803".

The above description is the result of an actual survey made by Michael P. Berry, Ohio Registered Surveyor No. 6803, on April 19, 2022.

MICHAEL P.

BERRY

S-6803

SGISTER

SURVEY

STREET

ST

Michael P. Berry

RECEIVED

JUL 0 5 2022

APPROVED MATHEMATICALLY
Hecking County Engineer's Office
By: Dob Date: MO DOG Y. 2022

HOCKING COUNTY ENGINEERS OFFICE

Filed Hocking County Auditor's Office

Frank Nelson

July 15, 2022

DESCRIPTION OF SURVEY FOR JERRY MCNICHOLS

TRACT "C":

Being a part of the tract of land described as Parcel 2 of Vol. 412, Pg. 94, Hocking County Official Records, situated in the SW 1/4 of the NE 1/4 and the NW 1/4 of the SE 1/4 of Section 14, Perry Twp., T-12N, R-19W, Hocking County, Ohio, and being more particularly described as follows:

Beginning at a 1" iron pipe found on the NW corner of the 0.5392 acre tract described in O.R. Vol. 524, Pg. 509, said pipe being referenced by the SW corner of said NW 1/4 of the SE 1/4 which bears S 6 degrees 41' 40" W a distance of 1357.33 ft.;

Thence, with the 40.360 acre tract described in O.R. Vol. 590, Pg. 612, N 6 degrees 41' 40" E a distance of 360.68 ft. to a 5/8" Cassell pin found with 1 1/4" plastic I.D cap stamped "Cassell S-6378".

Thence, with the west line of said SW 1/4 of the NE 1/4, N 6 degrees 27' 40" E a distance of 48.32 ft. to a point on the NW corner of the tract of which this survey is a part, said point being referenced by an iron pin set which bears S 84 degrees 05' 15" E a distance of 35.89 ft.;

Thence, with a new line and within the right-of-way of 60 ft. wide Twp. Rd. 148, S 0 degrees 59' 56" E a distance of 240.75 ft. to a point in the centerline of said Twp. Rd. 148;

Thence, with the centerline of said Twp. road, S 0 degrees 16' 49" E a distance of 173.67 ft. to a P.K. nail set on the south line of said Parcel 2;

Thence, with said south line, N 81 degrees 10' 50" W a distance of 53.16 ft. to the Place of Beginning, containing 0.2546 acre, more or less, and being subject to the right-of-way of 60 ft. wide Twp. Rd. 148 and all valid easements.

Cited bearings are based on the bearing system of the 8.000 acre tract described in O.R. Vol. 590, Pg. 341.

All iron pins described as being set are 5/8" X 30" with 1 1/4" plastic I.D. cap stamped "M.P.B. S-6803".

The above description is the result of an actual survey made by Michael P. Berry, Ohio Registered Surveyor No. 6803, on April 19, 2022.

Michael P. Berry

#6803

RECEIVED

JUL 0 5 2022

Hoking County Engineer's Office ENGINEERS OFFICE

Filed Hocking County Auditor's Office

Frank Nelson

July 15, 2022

DESCRIPTION OF INGRESS & EGRESS EASEMENT

Being a 350.91 square foot easement for ingress and egress across part of Parcel 2 of the tracts conveyed in Vol. 412, Pg. 90, Hocking County Official Records, situated in the SW 1/4 of the NE 1/4 of Section 14, Perry Twp., T-12N, R-19W, Hocking County, Ohio. The boundaries of said easement are described as follows:

Beginning at a point on the north line of said Parcel 2 from which a 1" iron pipe found on the NE corner of said tract bears S 84 degrees 05' 15" E a distance of 51.00 ft.;

Thence with said easement boundaries the following three (3) courses:

1) S 67 degrees 25' 04" W a distance of 21.14 ft. to a point;

2) N 72 degrees 54' 17" W a distance of 52.00 ft. to a point on the north line of parcel 2;

3) With said north line, S 84 degrees 05' 15" E a distance of 69.59 ft. to the Place of Beginning, containing 350.91 square feet, more or less.

Cited bearings are based on the bearing system of the 8.000 acre tract described in O.R. Vol. 590, Pg. 341.

The above description is the result of an actual survey made by Michael P. Berry, Ohio Registered Surveyor No. 6803, on April 19, 2022.

Michael P. Berry

#6803

RECEIVED

JUL 0 5 2022

HOCKING COUNTY ENGINEERS OFFICE

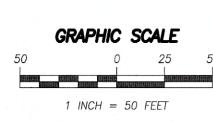
APPROVED MATHEMATICALLY
Hocking County Engineer's Office
By Date: MO 1D.064.2021

Filed Hocking County Auditor's Office

Frank Nelson

July 15, 2022





BASIS OF BEARING

BEARINGS ARE BASED ON THE CENTERLINE OF STUMP RUN ROAD, TOWNSHIP ROAD 148, OBSERVED AS NORTH 9°53'26" WEST FROM MONUMENTS FOUND, PER THE OHIO STATE PLANE COORDINATES SYSTEM, SOUTH ZONE (3402), NAD83 (2011), 2010.0 EPOCH, AS DERIVED FROM GNSS OBSERVATIONS PER THE O.D.O.T. RTN (REAL-TIME-NETWORK).

SURVEY REFERENCES

- "PLAT OF SURVEY FOR MICGAEL GIERHART" PERFORMED BY JERRY L. CASSELL, P.S. 6378 ON BEHALF OF JERRY L. CASSELL & ASSOCIATES JOB NO. H0111702, DATED NOVEMBER 27, 2002.
- "PLAT OF SURVEY" PERFORMED BY JERRY L. CASSELL, P.S. 6378, DATED December, 1984.
- "MAP OF SURVEY RICHARD & MILDRED PURDY"
- HOCKING COUNTY DEED RECORDS

- HOCKING COUNTY TAX MAPS

- PERFORMED BY GEORGE F. SEYMOUR, P.S.

LEGEND

OVERHEAD UTILITY WIRES

- REBAR FOUND AS NOTED 5/8" DIAMETER X 30" LONG
 REBAR WITH "McSTEEN CA
- 02236" ID CAP SET PIPE FOUND AS NOTED
- ഗ് UTILITY POLE
- R/W RIGHT-OF-WAY
 - CALC. CALCULATED DISTANCE OR ANGLE OBS. OBSERVED DISTANCE OR ANGLE
 - REC. RECORD DISTANCE OR ANGLE
 - FD. FOUND
 - MON. MONUMENT H.C.M.R HOCKING COUNTY MAP RECORDS
 - H.C.D.R HOCKING COUNTY DEED RECORDS

SIGNIFICANT OBSERVATIONS

OVERHEAD UTILITY WIRES CROSS OVER THE SURVEYED PROPERTY.

GRAVEL DRIVE EXTENDS OVER THE SOUTHERLY LINE OF SURVEYED PROPERTY BY APPROX 2.9 FEET.

OVERHEAD UTILITY WIRES AND POWER POWER EXTEND OVER THE SOUTHERLY LINE OF THE SURVEYED PROPERTY BY APPROX 3.2 FEET. CONCRETE PAD EXTENDS OVER THE SOUTHERLY LINE OF SURVEYED PROPERTY BY APPROX 2.9 FEET.

GRAVEL AREA EXTENDS OVER THE SOUTHERLY LINE OF SURVEYED PROPERTY BY APPROX 12.8 FEET.

FRAME SHED EXTENDS OVER THE SOUTHERLY LINE OF THE SURVEYED PROPERTY BY APPROX 3.8 FEET.

FRAME SHED EXTENDS OVER THE SOUTHERLY LINE OF THE SURVEYED PROPERTY BY APPROX 26.0 FEET.

LOT SPLIT

KNOWN AS BEING PART OF ORIGINAL PERRY TOWNSHIP SECTION 14, RANGE 19 WEST, TOWNSHIP 12 NORTH OF THE CONGRESS LANDS EAST OF SCIOTO RIVER, NOW SITUATED IN THE

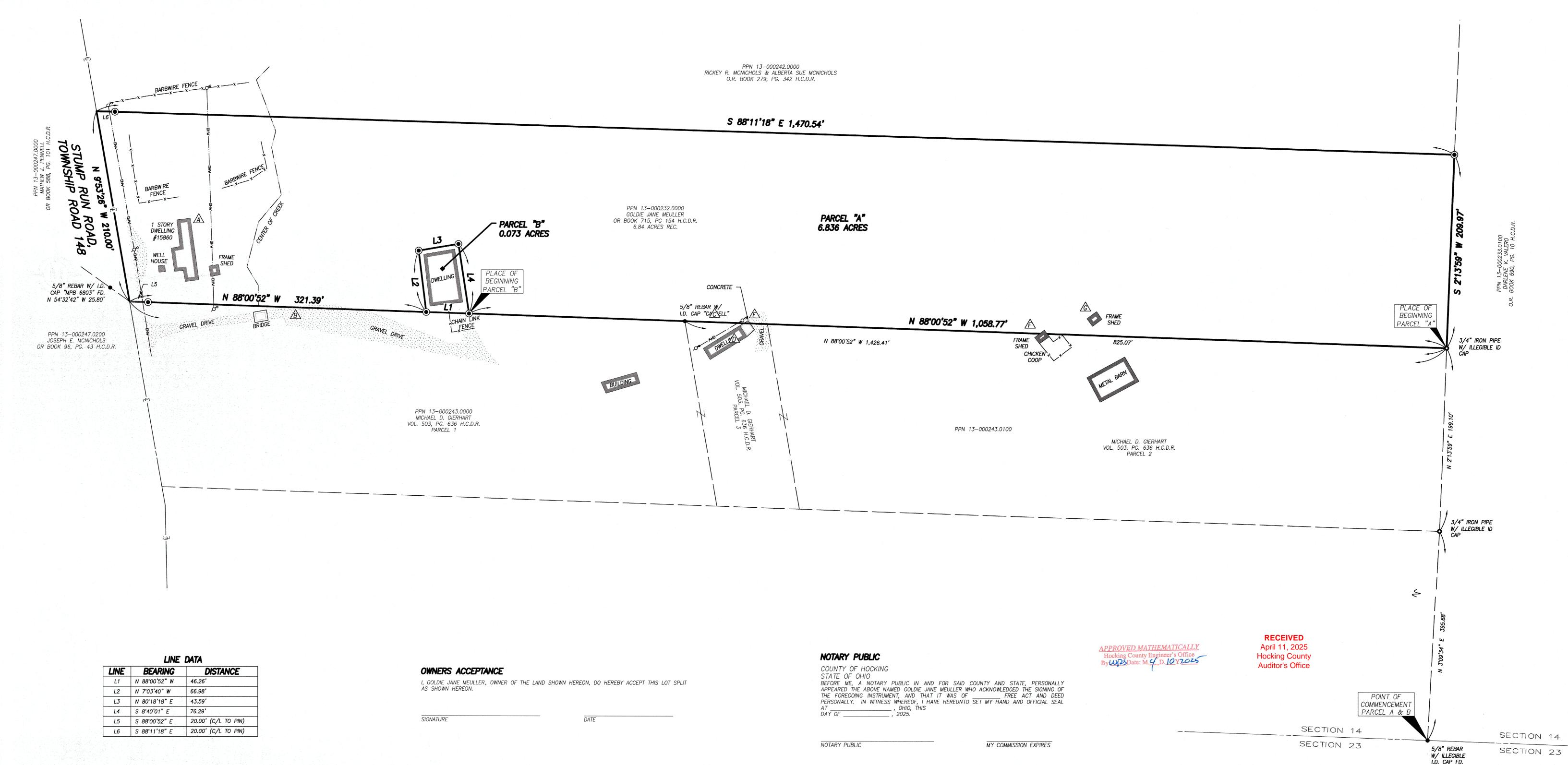
> TOWNSHIP OF PERRY COUNTY OF HOCKING - STATE OF OHIO

> > 1415 East 286th Street Wickliffe, OH 44092

Phone: 440.585.9800 www.mcsteen.com

THIS SURVEY IS A BOUNDARY SURVEY PREPARED IN ACCORDANCE WITH CHAPTER 4733-37, OHIO ADMINISTRATIVE CODE. DISTANCES ARE GIVEN IN US SURVEY FEET AND DECIMAL PARTS THEREOF. ALL IRON PINS SHOWN AS SET ARE 30" LONG 5/8" REBAR WITH AN IDENTIFICATION CAP STAMPED "MCSTEEN CA 02236".

> RONALD W. HINTON REG. PROF. SURV. No. 7917 Job No.: 25-026 Field Date: MARCH 14, 2025 Survey Date: MARCH 20, 2025 Drawn By: TEE & AJB RONALD W. HINTON S-7917





LEGAL DESCRIPTION
Parcel "A"
15860 Stump Run Road
Perry Township, Ohio

Situated in the Township of Perry, County of Hocking, State of Ohio, being part of Original Perry Township Section 14, Range 19 West, Township 12 North of the Congress Lands East of the Scioto River, and being part of a parcel of land known as Hocking County Auditor's Parcel No. 13-000232.000 now or formerly owned by Goldie Jane Meuller as recorded in O.R. Book 715, Page 154 of Hocking County Deed Records, and being more completely described as follows:

Commencing at a 5/8-inch rebar with an illegible ID cap on the south line of said Section 14 and being at the southwesterly corner of a parcel of land known as Hocking County Auditor's Parcel No. 13-000233.0100 now or formerly owned by Darlene K. Valero as recorded in O.R. Book 690, Page 10 of Hocking County Deed Records; thence North 3° 09' 34" East, along a westerly line of said Valero parcel, 395.68 feet to a 3/4-inch Iron Pipe with illegible ID cap found at an angle point; thence North 2° 13' 59" East, along a westerly line of said Valero parcel, 199.10 feet to a 3/4-inch Iron Pipe with illegible ID cap found at the northeasterly corner of of a parcel of land known as Hocking County Auditor's Parcel No. 13-000243.0100 now or formerly owned by Michael D. Gierhart as recorded in Deed Volume 503, Page 636, Parcel 2 and 3 of Hocking County Deed Records, and being the PLACE OF BEGINNING for the parcel herein described;

Course No. 1: thence **North 88° 00' 52" West**, along the northerly line of said Gierhart land, and the northerly line of a parcel of land known as Hocking County Auditor's Parcel No. 13-000243.0000 now or formerly owned by Michael D. Gierhart as recorded in Deed Volume 503, Page 636, Parcel 1 of Hocking County Deed Records, passing a 5/8-inch rebar with ID cap "Cassell" at 825.07 feet, a total distance of **1,058.77 feet**, to an iron pin set;

Course No. 2: thence North 8° 40' 01" West, along a new division line, 76.29 feet, to an iron pin set;

Course No. 3: thence South 80° 18' 18" West, along a new division line, 43.59 feet, to an iron pin set;

Course No. 4: thence South 7° 03' 40" East, along a new division line, 66.98 feet, to an iron pin set on the northerly line of Michael D. Gierhart Parcel 1;



LEGAL DESCRIPTION
Parcel "A"
15860 Stump Run Road
Perry Township, Ohio

Course No. 5: thence North 88° 00' 52" West, along the northerly line of said Gierhart Parcel 1, passing an iron pin set at 301.39 feet, a total distance of 321.39 feet to the centerline of Stump Run Road, Township Road 148, (witnessed by a 5/8-inch rebar with ID cap "MPB 6803" found North 54° 32' 42" West, 25.80 feet);

Course No. 6: thence **North 9° 53' 26" West**, along the centerline of Stump Run Road, **210.00 feet**, to the southwesterly corner of a parcel of land known as Hocking County Auditor's Parcel No. 13-000242.0000 now or formerly owned by Rickey R. Mcnichols and Alberta Sue Mcnichols as recorded in O.R. Book 279, Page 342 of Hocking County Deed Records;

Course No. 7: thence South 88° 11' 18" East, along the southerly line of said Mcnichols, passing an iron pin set at 20.00 feet, a total distance of 1,470.54 feet, to an iron pin set on a westerly line of the aforementioned Valero parcel;

Course No. 8: thence **South 2° 13' 59" West**, along the westerly line of said Valero parcel, **209.97 feet**, to the **PLACE OF BEGINNING**, containing *6.836 acres*, more or less, but subject to all highways, covenants, and easements of legal record as surveyed in March 2025 by Ronald W. Hinton, Registered Professional Land Surveyor No. 7917 on behalf of *McSteen Land Surveyors* under Project No. 25-026

Bearings are based on centerline of Stump Run Road, observed as North 9° 53' 26" West, between monuments found, per the Ohio State Plane Coordinates System, North Zone (3401), NAD83 (2011), 2010.0 Epoch, as derived from GNSS Observations via the ODOT CORS/VRS Real Time Network. Distances are given in U.S. Survey feet and decimal parts thereof. All iron pins shown as set are 30" long 5/8" rebar with an identification cap stamped "McSTEEN CA 02236".

Ronald W. Hinton

Registered Professional Land Surveyor No. 7917

RECEIVED
April 14, 2025
Hocking County
Auditor's Office

Hocking County Engineer's Office By WILS Date: M. 4 D. 10 Y 2025 RONALD W. HINTO S-7917



Parcel "B" 15860 Stump Run Road Perry Township, Ohio

Situated in the Township of Perry, County of Hocking, State of Ohio, being part of Original Perry Township Section 14, Range 19 West, Township 12 North of the Congress Lands East of the Scioto River, and being part of a parcel of land known as Hocking County Auditor's Parcel No. 13-000232.000 now or formerly owned by Goldie Jane Meuller as recorded in O.R. Book 715, Page 154 of Hocking County Deed Records, and being more completely described as follows:

Commencing at a 5/8-inch rebar with an illegible ID cap on the south line of said Section 14 and being at the southwesterly corner of a parcel of land known as Hocking County Auditor's Parcel No. 13-000233.0100 now or formerly owned by Darlene K. Valero as recorded in O.R. Book 690, Page 10 of Hocking County Deed Records; thence North 3° 09' 34" East, along a westerly line of said Valero parcel, 395.68 feet to a 3/4-inch Iron Pipe with illegible ID cap found at an angle point; thence North 2° 13' 59" East, along a westerly line of said Valero parcel, 199.10 feet to a 3/4-inch Iron Pipe with illegible ID cap found at the northeasterly corner of of a parcel of land known as Hocking County Auditor's Parcel No. 13-000243.0100 now or formerly owned by Michael D. Gierhart as recorded in Deed Volume 503, Page 636, Parcel 2 and 3 of Hocking County Deed Records; thence North 88° 00' 52" West, along the northerly line of said Gierhart land, and the northerly line of a parcel of land known as Hocking County Auditor's Parcel No. 13-000243.0000 now or formerly owned by Michael D. Gierhart as recorded in Deed Volume 503, Page 636, Parcel 1 of Hocking County Deed Records, passing a 5/8-inch rebar with ID cap "Cassell" at 825.07 feet, a total distance of 1,058.77 feet, to an iron pin set and being the **PLACE OF BEGINNING** for the parcel herein described;

Course No. 1: thence **North 88° 00' 52" West,** along the northerly line of said Gierhart Parcel 1, 46.26 feet, to an iron pin set;

Course No. 2: thence North 7° 03' 40" West, along a new division line, 66.98 feet, to an iron pin set;

Course No. 3: thence North 80° 18' 18" East, along a new division line, 43.59 feet, to an iron pin set:

Course No. 4: thence **South 8° 40' 01" East**, along a new division line, **76.29 feet**, to the **PLACE OF BEGINNING**, containing **0.073 acres**, more or less, but subject to all highways, covenants, and easements of legal record as surveyed in March 2025 by Ronald W. Hinton, Registered Professional Land Surveyor No. 7917 on behalf of **McSteen Land Surveyors** under Project No. 25-026



LEGAL DESCRIPTION
Parcel "B"
15860 Stump Run Road
Perry Township, Ohio

Bearings are based on centerline of Stump Run Road, observed as North 9° 53′ 26″ West, between monuments found, per the Ohio State Plane Coordinates System, North Zone (3401), NAD83 (2011), 2010.0 Epoch, as derived from GNSS Observations via the ODOT CORS/VRS Real Time Network. Distances are given in U.S. Survey feet and decimal parts thereof. All iron pins shown as set are 30″ long 5/8″ rebar with an identification cap stamped "McSTEEN CA 02236".

S PRO

RONALD W. HINTO

S-7917

Ronald W. Hinton

Registered Professional Land Surveyor No. 7917

RECEIVED

April 14, 2025 Hocking County Auditor's Office Hocking County Engineer's Office By: WBDate: M. 4 D. WY2024