PLAT SHOWING G OF 20.0 FT. WIDE GAS SERVICE LIKE EASEMENT ACROSS PART OF THE SW/A OF THE SE/A OF SEC. 17, LAUREL TUP, T-12N, R-18W, HOCKING CO. CYTO NOTE CETTED BEARTHOS ARE DASED ON THE SOUTH LINE OF SEC. 17 AS RUMBING MER 50 OUT. COLUMBIA GAS WELL 1066 MOGG (EXD EASE, 9) 入(A'05'08'E 36.98 X62 29 15 W 168.17 (OP) SULLED LC67.36 37 W 588:49 36 W 241.76 COEGIN EASE. 399.92 上) (SUZZYSCE LIVE (4 20.0' GAS SERVICE LIKE EADE.) TO REGULATOR) X 78 48 23 WA LC85 25 AT W A7 48 105.23 R. JOYCE, TRUSTEE OR. 292, PG. 438 (SCALE: 1'=100') SE COR. SEC. 17, 0 = 98 x 30 JESU PILI (PREV. SET) W/1/4" PLASTIC LAUREL TUP. ID OUR STAMPED "MPB 3-6803 1378.19 [= STONE MOUNTENT (ED.) (55.17) (55c,20) 20,00°E APPROVED MATHEMATICALLY Hocking County Engineer's Office By: WB Date: M.O.7 D. 17 Y. 2009 PLAT PREPARED FROM SURVEY MADE JULY 15, 2009 OFFO RECTSTERED SURVEXIX

DESCRIPTION OF EASEMENT CENTERLINE

Being a 20.0 ft. wide gas service line easement across part of the tracts described in Vol. 292, Pg. 438, Hocking Co. Official Records, situated in the SW ¼ of the SE ¼ of Sec. 17, Laurel Twp., T-12N, R-18W, Hocking Co., Ohio.

The centerline of said easement is described as follows:

Beginning, for reference, at an iron pin previously set on the south line of Sec. 17, said pin being referenced by a stone monument found on the SE corner of said Sec. 17 which bears N 89 degrees 50' 01" E a distance of 1378.19 ft.;

Thence N 0 degrees 24' 40" W a distance of 431.70 ft. to a point, said point being the principal place of beginning for the easement centerline described herein;

Thence with said centerline the following six (6) courses:

- 1) S 88 degrees 49' 36" W a distance of 399.92 ft. to a point;
- 2) N 85 degrees 25' 47" W a distance of 105.23 ft. to a point;
- 3) N 78 degrees 48' 23" W a distance of 47.48 ft. to a point;
- 4) N 67 degrees 36' 37" W a distance of 241.76 ft. to a point;
- 5) N 62 degrees 29' 15" W a distance of 168.17 ft. to a point;
- 6) N 4 degrees 05' 08" E a distance of 36.98 ft. to a point of termination at Columbia Gas well No. 11066.

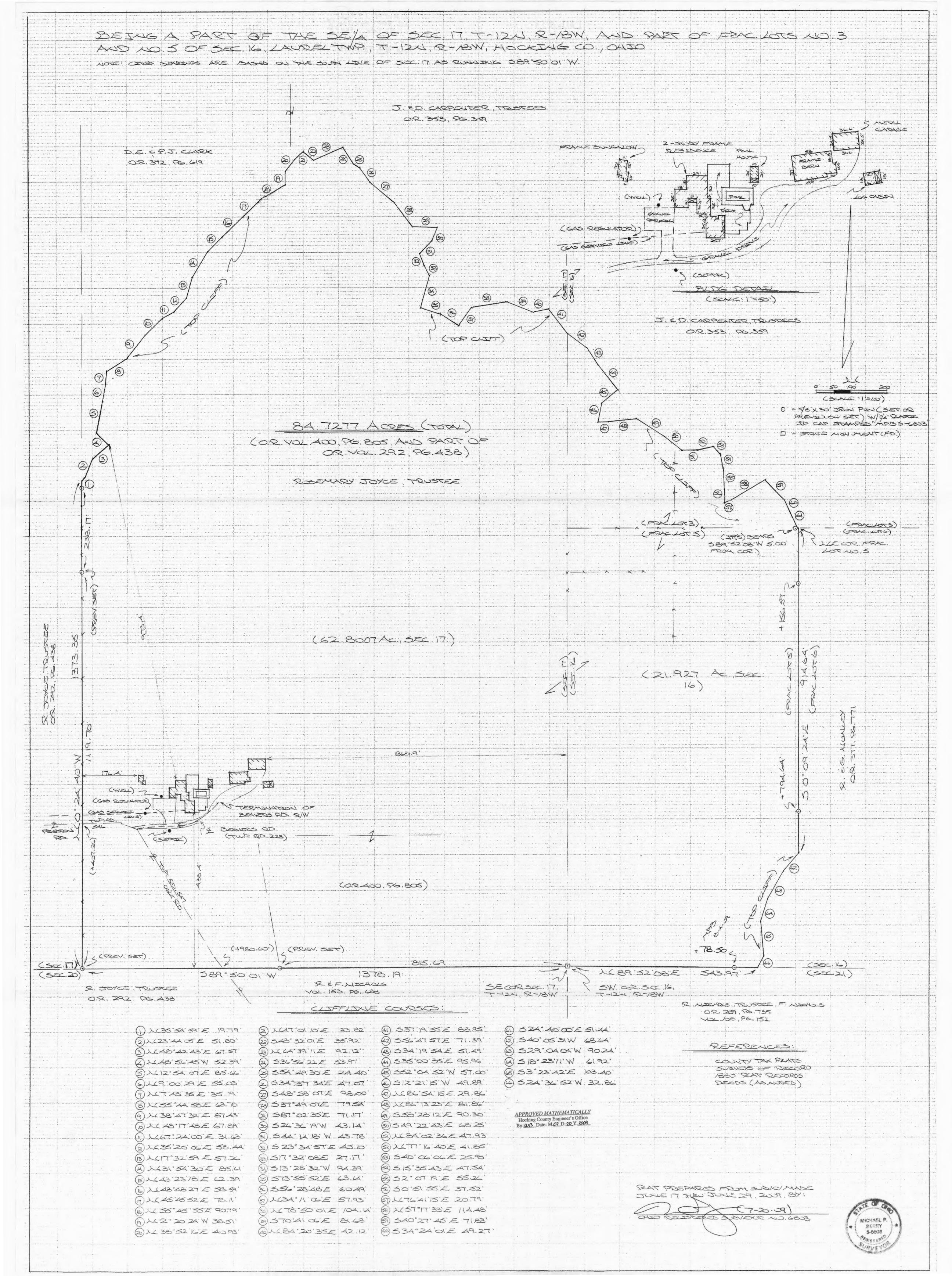
Cited bearings are based on the south line of Sec. 17 as running N 89 degrees 50' 01" E. All iron pins described as being previously set are 5/8" X 30" with a 1 1/4" plastic I.D. cap stamped "M.P.B. S-6803".

The above description is the result of an actual survey made by Michael P. Berry, Ohio Registered Surveyor No. 6803, on July 15, 2009.

APPROVED MATHEMATICALLY
Hocking County Engineer's Office
By: WB Date: M of D.17 Y 2009

Michael P. Berry

(#6803



DESCRIPTION OF SURVEY FOR MR. & MRS. JOHN JOYCE

Being the tract described in Vol. 400, Pg. 805, Hocking Co. Official Records, and part of the tracts described in Vol. 292, Pg. 438, Hocking Co. Official Records, situated in the SE 1/4 of Sec. 17, T-12N, R-18W, and in part of Frac. Lots No. 3 and No. 5 (Frac. Lot No. 5 also described as the W ½ of the SW ¼ of the SW ¼) of Sec. 16, Laurel Twp., T-12N, R-18W, Hocking Co., Ohio, and being more particularly described as follows:

Beginning at a stone monument found on the SE corner of Sec. 17;

Thence, with the south line of said section, S 89 degrees 50' 01" W, passing an iron pin previously set on the SW corner of said O.R. vol. 400, Pg. 805, at 815.69 ft., and passing a point in the centerline of Twp. Rd. 547 (Ogle Rd.) at 980.60 ft., going a total distance of 1378.19 ft. to an iron pin previously set;

Thence, leaving the south line of Sec. 17 and with a new line, N 0 degrees 24' 40" W, passing a point in the center of Twp. Rd. 546 (Preston Rd.) at 407.26 ft., passing an iron pin previously set at 1119.70 ft., and passing an iron pin set at 1357.87 ft., going a total distance of 1373.35 ft. to a point at the top of a rock cliff;

Thence with the meanderings of said rock cliff the following sixty-one (61) courses:

```
1) N 35 degrees 54' 59" E a distance of 19.79 ft. to a point;
```

- 2) N 23 degrees 44' 05" E a distance of 51.80 ft. to a point;
- 3) N 48 degrees 42' 43" E a distance of 67.57 ft. to a point;
- 4) N 48 degrees 56' 45" W a distance of 52.39 ft. to a point;
- 5) N 12 degrees 54' 07" E a distance of 85.66 ft. to a point;
- 6) N 9 degrees 00' 29" E a distance of 55.03 ft. to a point;
- 7) N 7 degrees 48' 35" E a distance of 35.19 ft. to a point;
- 8) N 55 degrees 44' 58" E a distance of 63.70 ft. to a point;
- 9) N 38 degrees 47' 32" E a distance of 87.43 ft. to a point;
- 10) N 48 degrees 17' 48" E a distance of 67.89 ft. to a point;
- 11) N 67 degrees 24' 00" E a distance of 31.63 ft. to a point;
- 12) N 35 degrees 20' 06" E a distance of 58.44 ft. to a point;
- 13) N 17 degrees 32' 59" E a distance of 57.26 ft. to a point;
- 14) N 31 degrees 54' 30" E a distance of 85.61 ft. to a point;
- 15) N 43 degrees 23' 18" E a distance of 62.39 ft. to a point; 16) N 48 degrees 48' 27" E a distance of 58.59 ft. to a point;
- 17) N 45 degrees 45' 52" E a distance of 78.11 ft. to a point;
- 18) N 55 degrees 45' 55" E a distance of 90.79 ft. to a point; 19) N 2 degrees 20' 24" W a distance of 38.51 ft. to a point;
- 20) N 38 degrees 52' 16" E a distance of 40.93 ft. to a point;
- 21) N 47 degrees 01' 10" E a distance of 33.82 ft. to a point;
- 22) S 48 degrees 32' 01" E a distance of 35.92 ft. to a point;
- 23) N 64 degrees 39' 11" E a distance of 92.12 ft. to a point;
- 24) S 36 degrees 56' 22" E a distance of 53.97 ft. to a point;
- 25) S 54 degrees 49' 30" E a distance of 24.40 ft. to a point;
- 26) S 34 degrees 57' 34" E a distance of 47.07 ft. to a point;
- 27) S 48 degrees 58' 07" E a distance of 98.00 ft. to a point;
- 28) S 37 degrees 49" 07" E a distance of 79.54 ft. to a point;
- 29) S 87 degrees 02' 35" E a distance of 71.17 ft. to a point;
- 30) S 26 degrees 36' 19" W a distance of 43.14 ft. to a point;
- 31) S 44 degrees 14' 18" W a distance of 43.78 ft. to a point;
- 32) S 23 degrees 34' 57" E a distance of 45.10 ft. to a point;
- 33) S 17 degrees 32' 08" E a distance of 27.17 ft. to a point;
- 34)S 13 degrees 28' 32" W a distance of 94.39 ft. to a point;
- 35)S 73 degrees 55' 52" E a distance of 63.14 ft. to a point;
- 36)S 56 degrees 28' 48" E a distance of 60.49 ft. to a point;
- 37)N 34 degrees 11' 06" E a distance of 57.93 ft. to a point;

```
38)N 78 degrees 50' 01" E a distance of 104.14 ft. to a point;
39)S 70 degrees 41' 06" E a distance of 81.68 ft. to a point;
40)N 84 degrees 20' 35" E a distance of 42.12 ft. to a point;
41)S 37 degrees 19' 55" E a distance of 88.95 ft. to a point on the west line of Sec16;
42)S 56 degrees 47' 57" E a distance of 71.39 ft. to a point;
43)S 34 degrees 19' 54" E a distance of 51.49 ft. to a point;
44)S 35 degrees 00' 35" E a distance of 95.96 ft. to a point;
45)S 52 degrees 04' 52" W a distance of 57.00 ft. to a point;
46)S 12 degrees 21' 15" W a distance of 49.89 ft. to a point;
47)N 86 degrees 54' 15" E a distance of 29.86 ft. to a point;
48)N 86 degrees 13' 23" E a distance of 81.86 ft. to a point;
49)S 58 degrees 28' 12" E a distance of 90.30 ft. to a point;
50)S 49 degrees 22' 43" E a distance of 68.25 ft. to a point;
51)N 84 degrees 02' 36" E a distance of 47.93 ft. to a point;
52)N 77 degrees 16' 40" E a distance of 41.85 ft. to a point;
53)S 40 degrees 06' 06" E a distance of 25.90 ft. to a point;
54)S 15 degrees 35' 43" E a distance of 47.54 ft. to a point;
55)S 2 degrees 07' 19" E a distance of 55.26 ft. to a point;
56)S 0 degrees 51' 55" E a distance of 37.52 ft. to a point;
57)N 76 degrees 41' 15" E a distance of 20.79 ft. to a point;
58)N 57 degrees 17' 33" E a distance of 114.48 ft. to a point;
59)S 40 degrees 27' 45" E a distance of 71.83 ft. to a point;
60)S 34 degrees 24' 01" E a distance of 49.27 ft. to a point;
61)S 24 degrees 40' 00" E a distance of 51.44 ft. to a point on the NE corner of Frac.
Lot No. 5, said point being referenced by an iron pin set which bears S 89 degrees
52' 08" W a distance of 5.00 ft.;
```

Thence, leaving said cliff-line and with the east line Frac. Lot 5, S 0 degrees 09' 24" E, passing iron pins set at 156.59 ft. and 794.64 ft., going a total distance of 914.64 ft. to a point at the top of a rock cliff;

Thence continuing with the east boundary of Frac. Lot 5 and along said rock cliff the following five (5) courses:

1)S 40 degrees 05' 31" W a distance of 68.64 ft. to a point;

2)S 29 degrees 04' 04" W a distance of 90.24 ft. to a point;

3)S 18 degrees 23' 11" W a distance of 61.92 ft. to a point;

4)S 3 degrees 23' 42" E a distance of 103.40 ft. to a point;

5)S 24 degrees 36' 52" W a distance of 32.86 ft. to a point on the south line of Sec. 16; Thence, with said south line, S 89 degrees 52' 08" W, passing an iron pin set at 78.50 ft., going a total distance of 543.97 ft. to the place of beginning, containing 62.8007 acres in Sec. 17 and 21.927 acres in Sec. 16, making a total of 84.7277 acres, more or less, and being subject to the rights-of-way of Twp. Rd. 546, Twp. Rd. 547, Twp. Rd. 223, and all valid easements. Cited bearings are based on the south line of Sec. 17 as running S 89 degrees 50' 01" W.

All iron pins described as being set or previously set are 5/8" X 30" with a 1 1/4" plastic I.D. cap stamped "M.P.B. S-6803".

The above description is the result of an actual survey made by Michael P. Berry, Ohio Registered Surveyor No. 6803, from June 17 to June 29, 2009.

APPROVED MATHEMATICALLY
Hocking County Engineer's Office
By: WB Date: M.07 D.20 Y.2009
A4 Revised

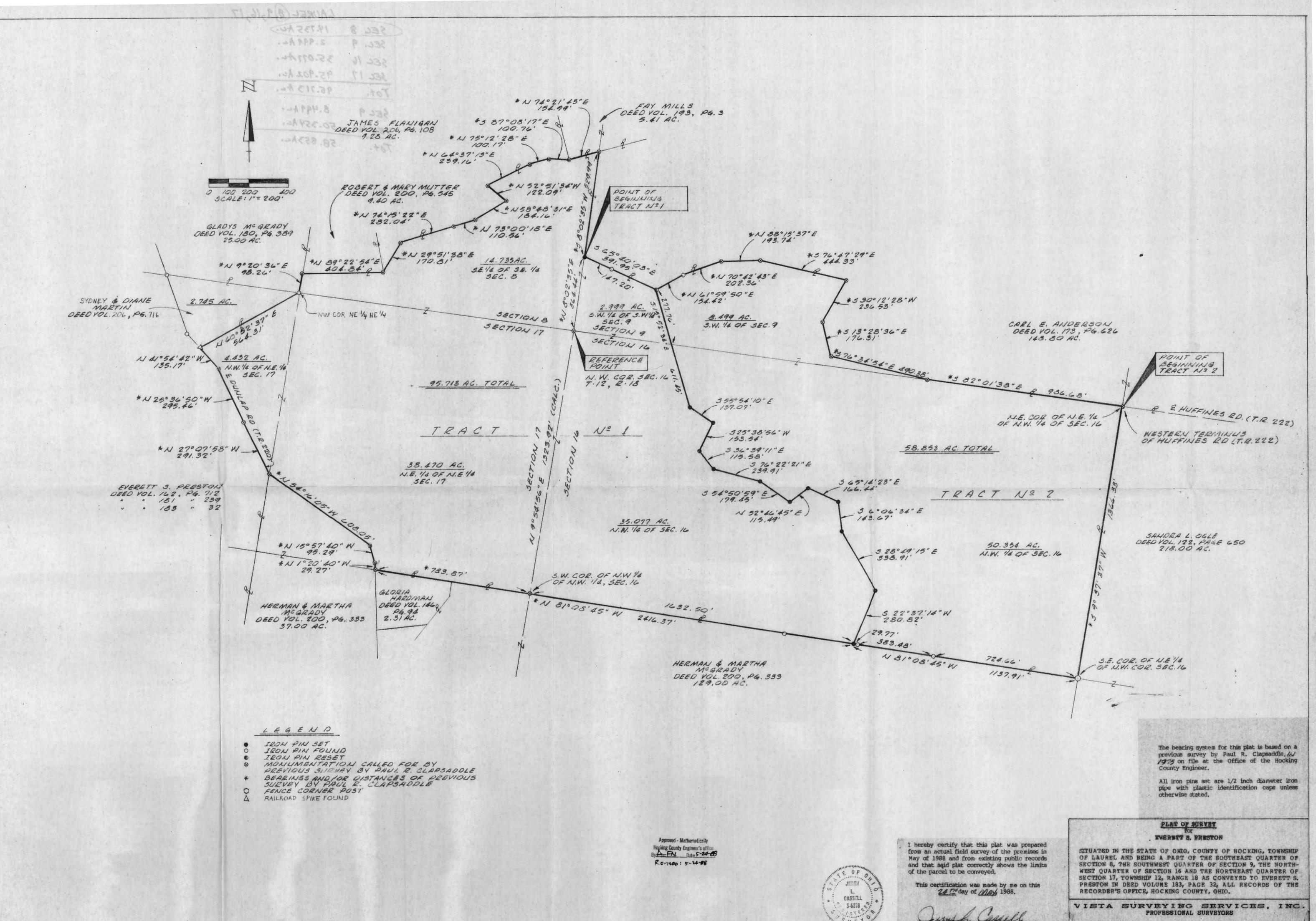
Michael P. Berry

#6803

ME OF

Missael **P.** Henny

Groves C.



(614) 969-4101

20525 Buena Vista Road

Reckbridge, Ohio 43149

Jerry L. Cassell, Reg. Surveyor No. 6378

DESCRIPTION OF A 95.713 ACRE PARCEL OF LAND

TRACT NO. 1

Situated in the State of Ohio, County of Hocking, Township of Laurel, and being a part of the southeast quarter of Section 8, the southwest quarter of Section 9, the northwest quarter of Section 16 and the northeast quarter of Section 17, Township 12, Range 18 as conveyed to Everett S. Preston (hereinafter refered to as "Grantor") in Deed Volume 183, Page 32, all records of the Recorder's Office, Hocking County, Ohio and being more particularly described as follows:

BEGINNING at an iron pin set, said iron pin being the southwesterly property corner of a 148.80 acre parcel of land as conveyed to Carl E. Anderson in Deed Volume 173, Page 626, a property corner of the Grantor and bears N 8° 02' 35" E a distance of 364.44 feet from an iron pin found at the northwest corner of Section 16;

Thence S 65° 40' 03" E along the southerly property line of the afforementioned Anderson parcel and the Grantor's northerly property line a distance of 391.95 feet (passing an iron pin found at 147.20 feet) to an iron pin reset;

Thence through the Grantor's lands the following eleven (11) courses:

- 1) S 15° 52' 34" E a distance of 611.45 feet to an iron pin set (passing the north line of Section 16 at 277.76 feet);
- 2) S 55° 54' 10" E a distance of 137.07 feet to an iron pin set;
- 3) S 25° 38' 56" W a distance of 153.54 feet to an iron pin set;
- 4) S 36° 39' 11" E a distance of 115.58 feet to an iron pin set;
- 5) S 76° 22' 21" E a distance of 239.91 feet to an iron pin set;

- 6) S 54° 50' 59" E a distance of 179.45 feet to an iron pin set;
- 7) N 52° 46' 45" E a distance of 115.49 feet to an iron pin set;
- 8) S 65° 14' 23" E a distance of 166.44 feet to an iron pin set;
- 9) S 6° 06' 34" E a distance of 143.67 feet to an iron pin set;
- 10) S 28° 49' 15" E a distance of 338.91 feet to an iron pin set;
- 11) S 22° 37' 14" W a distance of 280.82 feet to an iron pin set, said iron pin being on the south line of the north half of the northwest quarter of Section 16, on the Grantor's southerly property line and the northerly property line of a 129.00 acre parcel of land as conveyed to Herman and Martha McGrady in Deed Volume 200, Page 333;

Thence N 81° 08' 45" W along the Grantor's southerly property line, the northerly property line of the afforementioned McGrady 129.00 acre parcel and the northerly property line of a 2.31 acre parcel of land as conveyed to Gloria Hardman in Deed Volume 146, Page 94 a distance of 2416.37 feet to a railroad spike found (passing an iron pin found at the southwest corner of the northwest quarter of the northwest quarter of Section 16 at 1632.50 feet), said railroad spike being the northwesterly property corner of the afforementioned Hardman parcel and in the center of Dunlap Road (Township Road 220);

Thence along the center of Dunlap Road the following six (6) courses:

- 1) N 1° 20' 40" W a distance of 29.27 feet to a railroad spike found;
- 2) N 15° 57' 40" W a distance of 95.29 feet to a railroad spike found;
- 3) N 54° 16' 05" W a distance of 608.05 feet to a railroad spike found;
- 4) N 27° 07' 58" W a distance of 291.32 feet to a railroad spike found;
- 5) N 25° 36' 50" W a distance of 295.46 feet to a railroad spike found;

6) N 41° 54' 42" W a distance of 135.17 feet to a railroad spike found, said railroad spike being in the center of Dunlap Road and the southerly property corner of a 2.745 acre parcel of land as conveyed to Sydney and Diane Martin in Deed Volume 206, Page 716;

Thence N 60° 52' 37" E along the Grantor's northerly property line and the southerly property line of the afforementioned Martin parcel a distance of 564.31 feet to an iron pin found, said iron pin being the eastern most property corner of the afforementioned Martin parcel, a property corner of the Grantor, the southeasterly property corner of a 25.00 acre parcel of land as conveyed to Gladys McGrady in Deed Volume 180, Page 389 and the northwest corner of the northeast quarter of the northeast quarter of Section 17;

Thence N 9° 20' 36" E along the west line of the southeast quarter of the southeast quarter of Section 8, the easterly property line of the afforementioned Gladys McGrady parcel and the Grantor's westerly property line a distance of 98.26 feet to an iron pin found, said iron pin being the southwesterly property corner of a 9.40 acre parcel of land as conveyed to Robert and Mary Mutter in Deed Volume 200, Page 545;

Thence N 89° 22' 54" E along the Grantor's northerly property line and the southerly property line of the afforementioned Mutter parcel a distance of 404.84 feet to an iron pin found, said iron pin being the southeasterly property corner of the afforementioned Mutter parcel and the southwesterly property corner of a 9.28 acre parcel of land as conveyed to James Flanigan in Deed Volume 206, Page 108;

Thence along the Grantor's northerly property line and the southerly property line of the afforementioned Flanigan parcel the following eight (8) courses:

- 1) N 29° 51' 38" E a distance of 170.81 feet to an iron pin found;
- 2) N 74° 15' 22" E a distance of 282.04 feet to an iron pin found;
- 3) N 73° 00' 18" E a distance of 110.56 feet to an iron pin found;
- 4) N 58° 48' 31" E a distance of 184.16 feet to an iron pin found;

5) N 52° 51' 34" W a distance of 122.09 feet to an iron pin found;

6) N 64° 37' 13" E a distance of 239.16 feet to an iron pin found;

7) N 75° 12' 28" E a distance of 100.17 feet to an iron pin found;

8) S 87° 08' 17" E a distance of 100.76 feet to an iron pin found, said iron pin

being the southwesterly property corner of a 5.41 acre parcel of land as conveyed to

Fay Mills in Deed Volume 193, Page 3;

Thence N 74° 21' 43" E along the Grantor's northerly property line and the southerly

property line of the afforementioned Mills parcel a distance of 154.99 feet to an iron

pin found, said iron pin being the northwesterly property corner of the afforementioned

Anderson parcel and on the east line of Section 8;

Thence S 8° 02' 35" W along the east line of Section 8, the Grantor's property line and

the westerly property line of the afforementioned Anderson parcel a distance of 529.99

feet to the point of beginning, containing 95.713 acres (14.735 acres in Section 8,

2.999 acres in Section 9, 35.077 acres in Section 16 and 42.902 acres in Section 17),

more or less, and subject to all legal easements and rights of way of record.

The bearing system for this description is based on a previous survey by Paul Clapsad-

dle in 1975 on file at the Office of the Hocking County Engineer.

All iron pins set are 1/2 inch diameter iron pipe with plastic identification caps unless

stated otherwise.

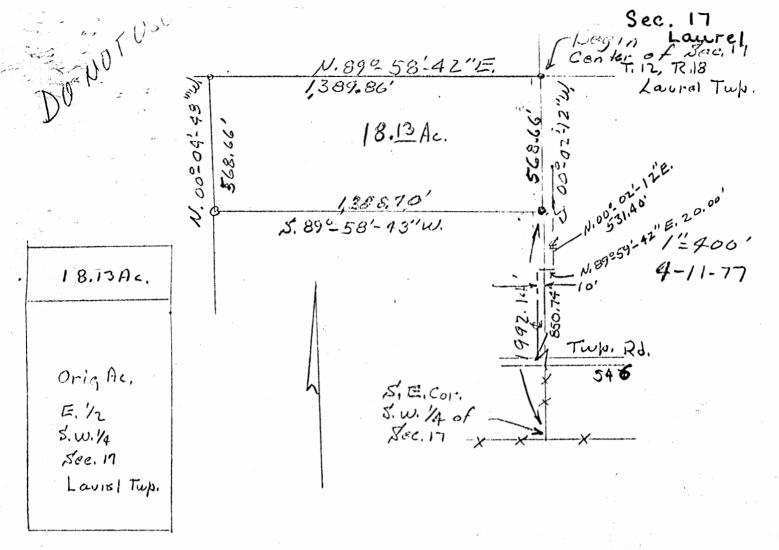
This description was prepared on May 24, 1988 by Jerry L. Cassell, Registered Survey-

or No. 6378 for Vista Surveying Services, Inc. and is based on an actual field survey

and existing public records.

Approved - Mathematically

Hocking County Engineer's office
By 11 Aw Date 5-27-88



DESCRIPTION: Situated in the State of Ohio County, of I-focking, Township of Lower , being a part of the North east Quarter, of the Southwest Quarter of Section No.17, T.12, R.18, and bounded as Follows:

Beginning at the center of said Section, thence \$.000-02'-12'W, 568.66 Ft. to an iron pin, thence \$.890.58'-43'W, 1388.70 Ft. to an iron pin, thence N.000-04'-48" W. 568.66 Ft. to an iron pin, thence N.890-58'-42'E, 1389.86 Ft. to les beginning.

Containing 18.13 acres more or less.

Cirantors: Carl of Malvin Hart

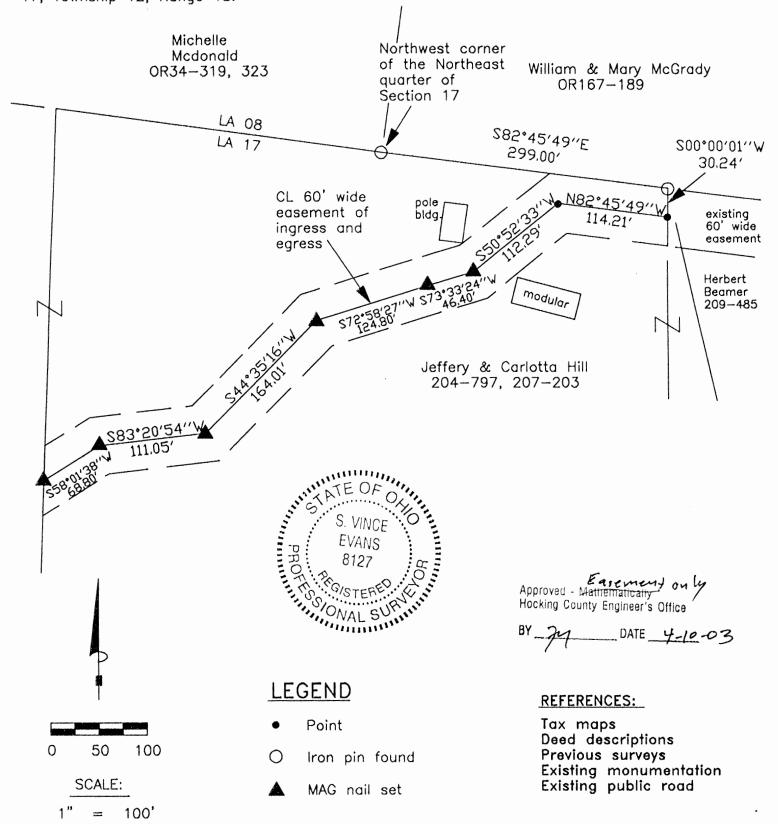
The Grantors Reserve the right of ingress and egrass over
and upon a 20.00 ft, wide roadway easement, leading from the
center line of Twp. Rd. No. 546 to the Boutheast corner, and
adjacent to 140.00 ft. of the Least side of the above described
18.13 acres tract; the center line of the said 20.00 ft. wide
casement is described as follows: Beginning at a neil in the
center line of Twp. Rd. No.546 10.00 ft. west of the NorthBouth Half Rection Line: thence N.00° 02-12"E. 850.74 ft. thence
N.89° 59' 42"E. 20.00 ft., thence N.00° 02-12"E. 531.40 ft.

APPROVED
HOCKING COUNTY ENGINEER'S OFFICE
DATE
BY
BY



Lourel Twp. Sec. 17 Essement only

Situated in Laurel Township, Hocking County, Ohio; being part of the Northwest quarter of the Northeast quarter and part of the Northeast quarter of the Northwest quarter both of Section 17, Township 12, Range 18.



REFERENCE BEARING:

The North line of Section 17 of Laurel Township as South 82 degrees 45 minutes 49 seconds East. Bearings are based upon an assumed meridian and are to denote angles only.

CERTIFICATION:

I hereby certify that an actual survey was made under my supervision of the premises shown hereon on the 4th day of April , 2003 and that the plat is a correct representation of the premises as described by said survey.

S. Um Cums Registered Surveyor No. 8127

Survey by:

SVE Surveying — S. Vince Evans P.S. 8127 37381 Davis Chapel Road, Logan, Ohio 43138 Phone (740) 380—3884 FAX (740) 380—0134

SURVEY DESCRIPTION OF A 60 FOOT WIDE BY 741.56 FOOT LONG EASEMENT OF INGRESS AND EGRESS FOR JEFFERY HILL

Situated in Laurel Township, Hocking County, Ohio; being part of the Northwest quarter of the Northeast quarter and part of the Northeast quarter of the Northwest quarter both of Section 17, Township 12, Range 18, and being more particularly described as follows:

Being part of a 19.77 acre tract as described in deed book Volume 204, Page 797 to Jeffery and Carlotta Hill.

Commencing at an Iron pin found at the Northwest corner of the of the Northeast quarter of Section 17; thence with the north line of Section 17, South 82 degrees 45 minutes 49 seconds East a distance of 299.00 feet to an Iron pin found on the North side of an existing gravel driveway; thence leaving the north line of Section 17, South 00 degrees 00 minutes 01 seconds West a distance of 30.24 feet to a Point on the south edge of said existing gravel driveway, being the centerline of the easement, and being the point of **Beginning** of the 60 foot wide easement of ingress and egress to be described;

Thence with the centerline of said easement and the south side of said driveway, North 82 degrees 45 minutes 49 seconds West a distance of 114.21 feet to a Point;

Thence with the centerline of said easement and the south side of said driveway, South 50 degrees 52 minutes 33 seconds West a distance of 112.29 feet to a MAG nail set on the south edge of said existing driveway;

Thence with the centerline of said easement, South 73 degrees 33 minutes 24 seconds West a distance of 46.40 feet to a MAG nail set in the centerline of said driveway;

Thence with the centerline of said easement and the centerline of said driveway, the following bearings and distances:

- 1) South 72 degrees 58 minutes 27 seconds West a distance of 124.80 feet to a MAG nail set;
- 2) South 44 degrees 35 minutes 16 seconds West a distance of 164.01 feet to a MAG nail set;
- 3) South 83 degrees 20 minutes 54 seconds West a distance of 111.05 feet to a MAG nail set;
- 4) South 58 degrees 01 minutes 38 seconds West a distance of 68.80 feet to a MAG nail set on the west line of the existing 19.77 acre tract and being the end of the 60 foot wide easement of ingress and egress, subject to any public or private easements of record.

The above easement was based upon information obtained from tax maps, deed descriptions, previous surveys, existing monumentation, an existing public road. The reference bearing for this survey is the north line of Section 17 as South 82 degrees 45 minutes 49 seconds East. Bearings are based upon an assumed meridian and are to denote angles only.

All iron pins set by this survey are 5/8" X 30" and are capped by a 1-1/4" plastic identification cap stamped "SVE - 8127".

The above described property was surveyed by S. Vince Evans, Ohio Registered Surveyor No. 8127, on April 4, 2003.

S. VINCE EVANS

S. Vince Evans, P. S. 8127

Survey by: SVE Surveying

S. Vince Evans, P. S. 8127 37381 Davis Chapel Road Logan, Ohio 43138

Phone (740) 380-3884 FAX (740) 380-0134

Approved - Mathematically Hocking County Engineer's Office

BY 7 10-03

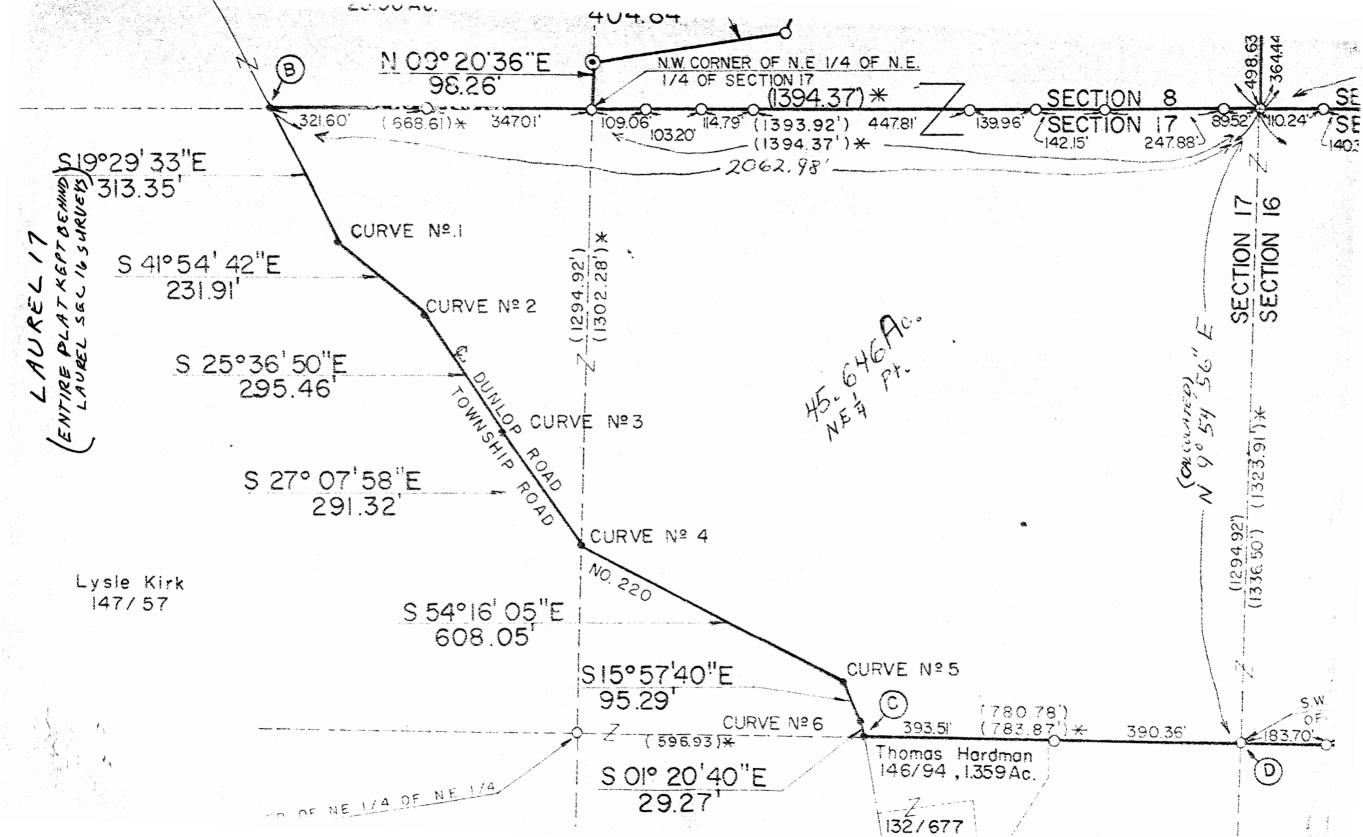
Louval 11

DESCRIPTION OF PARCEL OF LAND SAM MOORE TO C. G. MILBURN SECTION 17, LAUREL TWP., HOCKING CO. OHIO.

1. 2000, 177, 1000

Being a part of the Southeast quarter of the Southeast quarter of Section 17, Township 12 (Laurel) Range 18 and beginning for the same at an iron pin set on the South line of said Section 17 and in the center of the abandoned township road, which said iron pin lies East 561.08 ft. from the stone corner for the Southwest corner of the said Southeast quarter of the Southeast quarter of Section 17; thence with the center of said abandoned township road, North 50-02'West 366.54 ft. to an iron pin, from which triple 8" elms bear North 130-00 East 9.6 ft., and a 5" elm bears South 80-45' East 16.4 ft.; thence South 890-52' East 651.51 ft. to a point; thence South 323.68 ft. along the land of C. G. Milburn, as recorded in Vol. 70, page 494, Recorder's Office, Hocking County, Ohio, to a stake set for a corner of the said land of C. G. Milburn, thence South 860-17' West 620.62 ft. to the place of beginning, containing 5.043 acres.

Donated, June 1982, by ALBERT W. SEABRIGHT, P.E., P.C. COUNTY ENGINEER 1949 · 1964



VISTA SURVEYING SERVICES, INC. Professional Surveyors

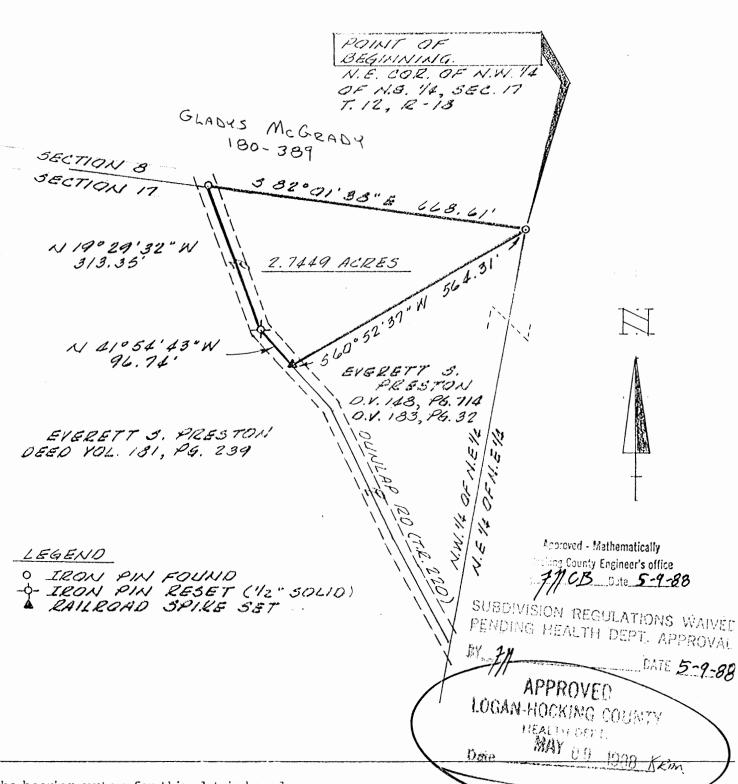
LAUREL 17 2.7449 Ac.

20525 Buena Vista Road Rockbridge, Ohio 43149

Tele. (614) 969-4101

PLAT OF SURVEY

SITUATED IN THE STATE OF OHIO, COUNTY OF HOCKING, TOWNSHIP OF LAUREL AND BEING A PART OF A 7.004 ACRE PARCEL OF LAND LOCATED IN THE NORTHWEST QUARTER OF THE NORTHEAST QUARTER OF SECTION 17, TOWNSHIP 12, RANGE 18 AS CONVEYED TO EVERETT S. PRESTON IN DEED VOLUME 148, PAGE 714 AND DEED VOLUME 183, PAGE 32, ALL RECORDS OF THE RECORDER'S OFFICE, HOCKING COUNTY, OHIO.



The bearing system for this plat is based on a previous survey by Henry Jones dated January 15, 1982 on file at the Office of the Hocking County Engineer.

pipe with plastic identification caps unless the parcel to be conveyed otherwise stated.

100 50 SCALE: 1"= 100'

I hereby certify that this plat was prepared from an actual field survey of the premises in April of 1988 and from existing public records and that said plat correctly shows the limits

This certification was made by me on this 874 day of APR., 1988.

Jerry L. Cassell, Reg. Surveyor No. 6378

3285

DESCRIPTION OF A 2.7449 ACRE PARCEL OF LAND

Situated in the State of Ohio, County of Hocking, Township of Laurel, and being a part of a 7.00 acre parcel of land located in the northwest quarter of the northeast quarter of Section 17, Township 12, Range 18 as conveyed to Everett S. Preston (hereinafter refered to as "Grantor") in Deed Volume 148, Page 714, and Deed Volume 183, Page 32 all records of the Recorder's Office, Hocking County, Ohio and being more particularly described as follows:

BEGINNING at an iron pin found, said iron pin being the northeast corner of the northwest quarter of the northeast quarter of Section 17, Township 12, Range 18 and the Grantor's northeasterly property corner;

Thence S 60° 52' 37" W through the Grantor's lands a distance of 564.31 feet to a railroad spike set, said railroad spike being on the Grantor's westerly property line, the easterly property line of a 23.910 acre parcel of land as conveyed to Everett S. Preston in Deed Volume 181, Page 239 and in the center of Dunlap Road (Township Road 220);

of the Grant To Here freet, Thence N 41° 54' 43" W along the Grantor's westerly property line the easterly property line of the afforementioned Everettes: Preston parcel as recorded in Deed Volume 181, Page 239 and the center of Dunlap Road a distance of 96.74 feet to an iron pin reset;

Thence N 19° 29' 32" W continuing along the Grantor's westerly property line, the easterly proporty line of the afforementioned Everett S. Preston parcel as recorded in Deed Volume 181, Page 239 and the center of Dunlap Road a distance of 313.35 feet to an iron pin found, said iron pin being the Grantor's northwesterly property corner the northeasterly property corner of the afforementioned Preston parcel as recorded in Deed Volume 181, Page 239 and on the north line of Section 17;

Thence S 82° 01' 38" E along the Grantor's northerly property line and the north line of Section 17 a distance of 668.61 feet to the point of beginning, containing 2.7449 acres, more or less, and subject to all legal easements and rights of way of record.

The bearing system for this description is based on a previous survey by Henry Jones dated January 15, 1982 on file at the Office of the Hocking County Engineer.

All iron pins set are 1/2 inch diameter pipe with plastic identification caps unless stated otherwise.

This description was prepared on April 5, 1988 by Jerry L. Cassell, Registered Surveyor No. 6378 for Vista Surveying Services, Inc. and is based on an actual field survey and existing public records.

DANIEM SUDITATIONS MOISINIS COUNTY ENGINEER's Office PENDING HEALTH DEPT. APPROVAL

CAUREI 33.0671

VISTA SURVEYING SERVICES, INC. Professional Land Surveyors

Tele, (614) 969-4101 254

> Road 43149 Vista Ohio 20525 Buena Rockbridge, C

I hereby certify that this pagin Republic from a previous survey and plat of the premises dated January 15, 1982 and from existing public records and that said plat correctly shows the limits of the parcel to be conveyed. Planing C Tract 1 51 : XOR. SITUATED IN THE STATE OF OHIO, COUNTY OF HOCKING, TOWNSHIP OF LAUREL AND BEING A PART OF THE NORTHWEST QUARTER OF THE NORTHWEST QUARTER OF THE NORTHWEST QUARTER OF THE STORMS 181, PAGE 239, ALL RECORDS OF THE RECORDER'S OFFICE, HOCKING POINT OF BEGININIS TRACT 1/2 3 S 20112 ,50.1501 1. 180.00 P. 180 DUNTAP 301 5 3,00,01.28 DONNT C BESINN. TRACT L 1.W. COR. OF 1.E. OF 1.W. 1/4 SEC.17 00 NO110 1.89.067 X.W.COR. O. X.E. 1/4 SEC. / fw. 675 1290.72 8 \$12°10'28"E \$12°10'28"E 284.51' EVELYN (159, DG. 5/7 31018.58"W ú, IRON PIN SE T IRON PIN FOLINIO RAILROAD SPIKE , SEFFERY HILL & CARLOTTA FEOORCHIK OEEO VOL. ZOK, OG. 797 19,772 AC. 130d. -0" E C N. E. 1/4 3EC. 17 33.06 T Nº 3 FIELO GURVEY BY SURVEYING SERVICES, INC 7037.00. RAC 'n 52 1. COR. O. 3EC. 17 5009 00 ω 6.6 Û 9% 1 1. COR. 1135.05. M.87.87.18 N :00'512 W-10.71.88 N 80'00 4C' NITTIBW 2MAN2ON

The bearing system for this plat is based on a plat of survey by Henry N. Jones dated January 15, 1982 on file at the Office of the Hocking County Engineer, Logan, Ohio.

All Iron Pins set are 1/2 inch (inside diameter) iron pipe with plastic identification caps unless otherwise noted.

this Mas made by certification was This 0

L. Cassell, Registered Surveyor Lille

6378

Š.

Jerry

DESCRIPTION OF A 33.067 ACRE PARCEL OF LAND

TRACT NO. 1

Situated in the State of Ohio, County of Hocking, Township of Laurel, and being a part of the northeast quarter of the northwest quarter of Section 17, Township 12, Range 18 as conveyed to Everett S. Preston (hereinafter refered to as "Grantor") in Deed Volume 181, Page 239, all records of the Recorder's Office, Hocking County, Ohio and being more particularly described as follows:

BEGINNING at an iron pin found, said iron pin being the northwest corner of the northeast corner of Section 17, Township 12, Range 18, the Grantor's northwesterly property corner and the northeasterly property corner of a 42.0 acre parcel of land as conveyed to Donald and Evelyn O'Neal in Deed Volume 159, Page 671;

Thence S 82° 10' 00" E along the Grantor's northerly property line and the north line of Section 17 a distance of 1051.05 feet to an iron pin found, said iron pin being the Grantor's northeasterly property corner and the northwesterly property corner of a 19.772 acre parcel of land as conveyed to Jeffery Hill and Carlotta Fedorchik in Deed Volume 204, Page 797;

Thence S 2° 09' 52" W along the Grantor's easterly property line and the westerly property line of the afforementioned Hill and Fedorchik parcel a distance of 1304.34 feet to an iron pin found, said iron pin being the Grantor's southeasterly property corner, the southwesterly property corner of the afforementioned Hill and Fedorchik parcel and on the northerly property line of an 80.00 acre parcel of land as conveyed to William Swanson in Deed Volume 152, Page 103;

Thence N 81° 48'48" W along the Grantor's southerly property line and the northerly property line of the afforementioned Swanson parcel a distance of 1175.02 feet to a point, said point being the southwest corner of the northeast quarter of the northwest quarter of Section 17, the Grantor's southwesterly property corner and the southeasterly property corner of the afforementioned O'Neal parcel;

Thence N 7° 37' 00" E along the Grantor's westerly property line and the easterly property line of the afforementioned O'Neal parcel a distance of 1290.72 feet (passing an iron pin found at 16.00 feet) to the point of beginning, containing 33.067 acres, more or less, and subject to all legal easements and rights of way of record.

The bearing system for this description is based on a plat of survey by Henry N. Jones dated January 15, 1982 on file at the Office of the Hocking County Engineer, Logan, Ohio.

All iron pins set are 1/2 inch diameter pipe with plastic identification caps unless stated otherwise.

This description was prepared on May 27, 1988 by Jerry L. Cassell, Registered Surveyor No. 6378 for Vista Surveying Services, Inc. and is based on a previous survey and plat of the premises dated January 15, 1982 and existing public records.

Heeling County Engineer's office 14 1 Panding Planning Comm Approval

Approved - Mathematically

Buching Planaling Commit Brance

DESCRIPTION OF A 0.259 ACRE PARCEL OF LAND

TRACT NO. 3

Situated in the State of Ohio, County of Hocking, Township of Laurel, and being a part of the northwest quarter of the northwest quarter of Section 17, Township 12, Range 18 as conveyed to Everett S. Preston (hereinafter referred to as "Grantor") in Deed Volume 181, Page 239, all records of the Recorder's Office, Hocking County, Ohio and being more particularly described as follows:

Commencing for reference at an iron pin found, said iron pin being the northwest corner of the northeast quarter of Section 17, Township 12, Range 18 and on the northerly property line of a 19.772 acre parcel of land as conveyed to Jeffery Hill and Carlotta Fedorchik in Deed Volume 204, Page 797;

Thence S 82° 45′ 49″ E along the north line of Section 17 and the northerly property line of the afforementioned Hill and Fedorchik parcel a distance of 299.00 feet to an iron pin found, said iron pin being the northeasterly property corner of the afforementioned Hill and Fedorchik parcel, the Grantor's northwesterly property corner and the true POINT OF BEGINNING for the parcel herein described;

Thence S 12° 10' 28" E through the Grantor's lands a distance of 284.51 feet to an iron pin set;

Thence S 31° 18' 58" W continuing through the Grantor's lands a distance of 115.44 feet to an iron pin set, said iron pin being on the Grantor's westerly property line and the easterly property line of the afforementioned Hill and Fedorchik parcel;

Thence NORTH along the Grantor's westerly property line and the easterly property line of the afforementioned Hill and Fedorchik parcel a distance of 376.73 feet to the point of beginning, containing 0.259 acres, more or less, and subject to all legal easements and rights of way of record.

The bearing system for this description is based on a plat of survey by Henry N. Jones dated January 15, 1982 on file at the Office of the Hocking County Engineer, Logan, Ohio.

All iron pins set are 1/2 inch diameter pipe with plastic identification caps unless stated otherwise.

This description was prepared on May 27, 1988 by Jerry L. Cassell, Registered Surveyor No. 6378 for Vista Surveying Services, Inc. and is based on an actual field survey and existing public records.

Approved - Mathematically
Rocking County Engineer's office
By 34 4 Date 5-22-88

CONDITIONAL APPROVAL/TRANSFER-Not to be used as separate building site or transferred as an independent parcel in the future without Planning Commission and/or health Cept. approval.

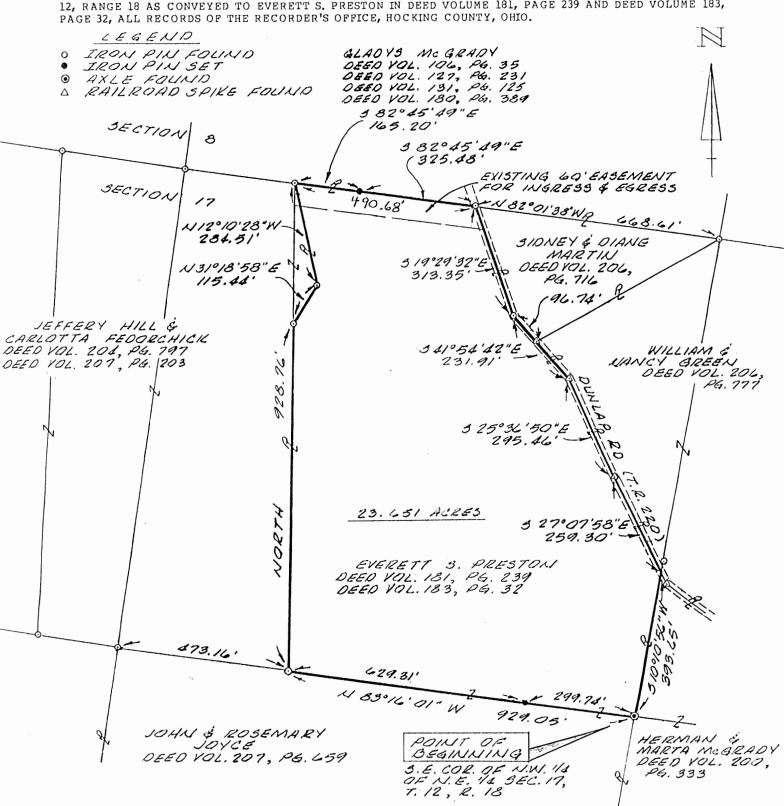
Vista Surveying Services, Inc. professional cand surveyors

20525 Buena Vista Road Rockbridge, Ohio 43149

(614) 969-4101

PLAT OF SURVEY

SITUATED IN THE STATE OF OHIO, COUNTY OF HOCKING, TOWNSHIP OF LAUREL AND BEING A 23,651 ACRE PARCEL OF LAND LOCATED IN THE NORTHWEST QUARTER OF THE NORTHEAST QUARTER OF SECTION 17, TOWNSHIP 12, RANGE 18 AS CONVEYED TO EVERETT S. PRESTON IN DEED VOLUME 181, PAGE 239 AND DEED VOLUME 183, PAGE 32, ALL RECORDS OF THE RECORDER'S OFFICE, HOCKING COUNTY, OHIO.



The bearing system for this plat is based on a previous survey by Henry Jones dated January 15, 1982 on file at the Office of the Hocking County Engineer, Logan, Ohio.

All Iron Pins set are 3/4 inch diameter iron pipe with plastic identification caps unless otherwise noted.

Andrewed - Ma camerically

K. Sing County Engineer's effice

By 1916B Date 1-20-89

Did 200 400

SCALF-L-M-200

Reduced Lept

I hereby certify that this plat was prepared from an actual field survey of the premises in April of 1988 and from existing public records and that said plat correctly shows the limits of the parcel to be conveyed.

OThis certification was made by me on this case of Jan. 1987.

DESCRIPTION OF A 23.651 ACRE PARCEL OF LAND

Situated in the State of Ohio, County of Hocking, Township of Laurel, and being the northwest quarter of the northeast quarter of Section 17, Township 12, Range 18 as conveyed to Everett S. Preston (hereinafter refered to as "Grantor") in Deed Volume 181, Page 239 and Deed Volume 183, Page 32, all records of the Recorder's Office, Hocking County, Ohio and being more particularly described as follows:

BEGINNING at an axle found, said axle being the southeast corner of the northwest quarter of the northeast quarter of Section 17, Township 12, Range 18, the Grantor's southeasterly property corner, the northeasterly property corner of a 41.470 acre parcel of land as conveyed to John and Rosemary Joyce in Deed Volume 207, Page 659 and on the westerly property line of a 37.0 acre parcel of land as conveyed to Herman and Martha McGrady in Deed Volume 200, Page 333;

Thence N 83° 16' 01" W along the south line of the northwest quarter of the northeast quarter of Section 17, the Grantor's southerly property line and the northerly property line of the afforementioned Joyce parcel a distance of 929.05 feet to an iron pin found (passing an iron pin set at 299.74 feet), said iron pin being the Grantor's southwesterly property corner, the southeasterly property corner of a 53.10 acre parcel of land as conveyed to Jeffery Hill and Carlotta Fedorchick in Deed Volume 204, Page 797 and Deed Volume 207, Page 203;

Thence N 0° 00' 00" E along Grantor's westerly property line and the easterly property line of the afforementioned Hill and Fedorchick parcel a distance of 928.76 feet to an iron pin found;

Thence N 31° 18' 58" E continuing along the Grantor's westerly property line and the easterly property line of the afforementioned Hill and Fedorchick parcel a distance of 115.44 feet to an iron pin found;

Thence N 12° 10' 28" W continuing along the Grantor's westerly property line and the easterly property line of the afforementioned Hill and Fedorchick parcel a distance of 284.51 feet to an iron pin found, said iron pin being the Grantor's northwesterly property corner, the northeasterly property corner of the afforementioned Hill and Fedorchick parcel and on the north line of Section 17;

Thence S 82° 45' 49" E along the north line of Section 17, the Grantor's northerly property line and the northerly line of an easement for ingress and egress (60.00 feet in width) a distance of 487.98 feet to an iron pin found (passing an iron pin set at 165.20 feet), said iron pin being on the north line of Section 17, the Grantor's north-Easterly property corner, the northwesterly property corner of a 2.74 acre parcel of land as conveyed to Sidney and Diane Martin in Deed Volume 206, Page 716 and in the center of Dunlap Road (Township Road 220);

Thence along the Grantor's easterly property line, the westerly property line of the afforementioned Martin parcel and the westerly property line of a 42.902 acre parcel of land as conveyed to William and Nancy Green in Deed Volume 206, Page 777 and the center of Dunlap Road the following four (4) courses:

1) S 19° 29' 32" E a distance of 313.35 feet to an iron pin found;

2) S 41° 54' 42" E a distance of 231.91 feet to a railroad spike found (passing a railroad spike found at 96.74 feet, said railroad spike being the southerly property corner of the afforementioned Martin parcel and the Westerly

property corner of the afforementioned Green parcel);

3) S 25° 36' 50" E a distance of 295.46 feet to a railroad spike found;

4) S 27° 07' 58" E a distance of 259.30 feet to a point, said point being on the east line of the northwest quarter of the northeast quarter of Section 17, a property corner of the Grantor, a property corner of the afforementioned Green parcel and the

northwesterly property corner of the afforementioned McGrady parcel;

Thence S 10° 10' 56" W along the east line of the northwest quarter of the northeast quarter of Section 17, the Grantor's easterly property line and the westerly property line of the afforementioned McGrady parcel a distance of 393.65 feet to the point of beginning, containing 23.651 acres, more or less, and subject to all legal easements and

rights of way of record.

The bearing system for this description is based on a plat of survey by Henry N. Jones dated January 15, 1982 on file at the Office of the Hocking County Engineer, Logan,

Ohio.

All iron pins set are 3/4 inch diameter pipe with plastic identification caps unless stat-

ed otherwise.

This description was prepared on January 20, 1989 by Jerry L. Cassell, Registered Surveyor No. 6378 for Vista Surveying Services, Inc. and is based on an actual field survey and existing public records.

Approved - Malinematically Hocking County Enginesits office and Land Land Value volume of the Maline of the Maline

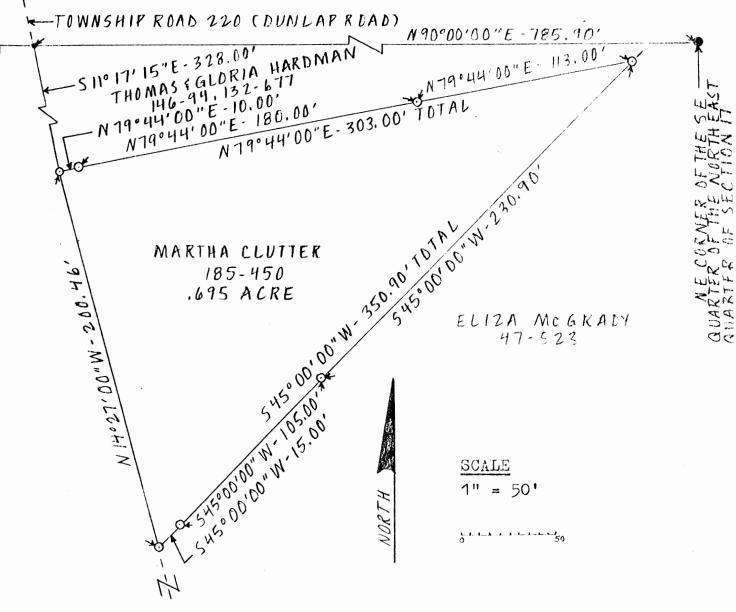
FOR REFERENCE ONLY - NOT TO BE USED AS A SURVEY SURVEY PLAT OF .695 ACRE TRACT FOR MARTHA CLUTTER LAUREL

Situated in Laurel Township, Hocking County, Ohio; being part of Fractional Lot 4 and part of the Southeast quarter of the Northeast quarter of Section 17, Township 12, Range 18.

LASTAL.

LOWINGHIP ROAD 220 (DUNLAP RDAD)

Management of Fractional County, Ohio; being part of Fractional Lot 4 and part of the Northeast quarter of the Northeast quarter of Section 17, Township 12, Range 18.



REFERENCES

CORNER OF QUARTER OF

NE

Tax maps

Deed descriptions

Previous surveys

Existing monumentation

Existing public road

Approved - Mathematically
Hocking County Engineer's office
By FAN Data 11-18-94
**EXISTING PARCEL

LEGEND

ダ 3½" Axle found

- o 5/8" Iron pin with 1%" plastic I.D. cap set
- Iron pin set 4/27/77 by Paul Clapsaddle
- Point

REFERENCE BEARING

North line of the Southeast quarter of the Northeast quarter of Section 17 as North 90000'00" East.

I hereby certify that an actual survey was made under my supervision of the premises shown hereon on the 16th of November 1984 and that the plat is a correct representation of the premises as described by said survey.

LARRY P.
GERSTNER
S-6344

Registered Surveyor No. 6344

Survey by: EARTH WORKS - Surveying, Engineering & Construction 119 West Main Street, Logan, Ohio 43138 385-4260

SURVEY DESCRIPTION OF .695 ACRE TRACT FOR MARTHA CLUTTER

Situated in Laurel Township, Hocking County, Ohio; being part of Fractional Lot 4 and part of the Southeast quarter of the Northeast quarter of Section 17, Township 12, Range 18; and being more particularly described as follows:

Commencing for reference at a 3-1/2" axle found at the Northeast corner of the Southwest quarter of the Northeast quarter of said Section 17; thence North 90 degrees 00 minutes 00 seconds East a distance of 613.34 feet to a point in the center of Township Road 220, Dunlap Road, from which an iron pin previously set by Paul Clapsaddle on April 27, 1977 at the Northeast corner of the Southeast quarter of the Northeast quarter of said Section 17 bears North 90 degrees 00 minutes 00 seconds East at a distance of 785.30 feet; thence with the center of said Township Road 220 South 11 degrees 17 minutes 15 seconds East a distance of 328.00 feet to a 5/8" iron pin set and being the point of Beginning of the tract of land to be described; thence leaving said Township Road 220 North 79 degrees 44 minutes 00 seconds East a distance of 303.00 feet to a 5/8" iron pin set and passing 5/8" iron pins set at distances of 10.00 feet and 190.00 feet; thence South 45 degrees 00 00 seconds West a distance of 350.90 feet to a 5/8" iron pin set center of said Township Road 220 and passing 5/8" iron pins set at distances of 230.90 feet and 335.90 feet; thence with the center of said Township Road 220 North 14 degrees 27 minutes 00 seconds West a distance of 200.46 feet to the point of beginning containing .695 acres more or less, subject to public easement of said Township Road 220 and any private easements of record.

The above .695 acre survey is intended to describe all of a .696 acre tract as deeded to Martha Clutter, deed reference Volume 185, Page 450, Hocking County Recorder's Office. This survey was based upon information obtained from tax maps, deed descriptions, previous surveys, existing monumentation, and an existing public road. The reference bearing for this survey is the North line of the Southeast quarter of the Northeast quarter of Section 17 as North 90 degrees 00 minutes 00 seconds East. All iron pins set by this survey are capped by a 1-1/4" plastic identification cap. The above described property was surveyed by Larry P. Gerstner, Ohio Registered Surveyor No. 6344, on November 16, 1984.

LARRY P.
GERSTNER
S-6344

1.

Approved - Mathematically
Hocking County Engineer's office
By 111 Aw Data 11-19-94

* EXISTING PARCEL

Survey by:

aug Wenter

EARTH WORKS - Surveying, Engineering, and Construction 119 West Main Street, Logan, Ohio 43138 385-4260

LM 3-205

SURVEYOR'S AFFIDAVIT

Re: The parcel of real estate heretofore conveyed to MARTHA CLUTTER by Deed of record in Volume 185, Page 450, Hocking County Deed Records. Said parcel is situated in Section 17, Township No. 12, Laurel Township, Hocking County, Ohio.

STATE OF OHIO

ss.

HOCKING COUNTY

LARRY P. GERSTNER, being first duly cautioned and sworn, says that he is a Registered Surveyor within the State of Ohio, bearing Registered Surveyor No. 6344.

Affiant further says that he had cause to complete an in-the-field survey of a parcel of real estate previously belonging to CALVIN R. BAINTER, which parcel of real estate was acquired by him by way of Warranty Deed of record in Volume 154, Page 648, Records of Deeds, Hocking County, Ohio, said parcel being described therein.

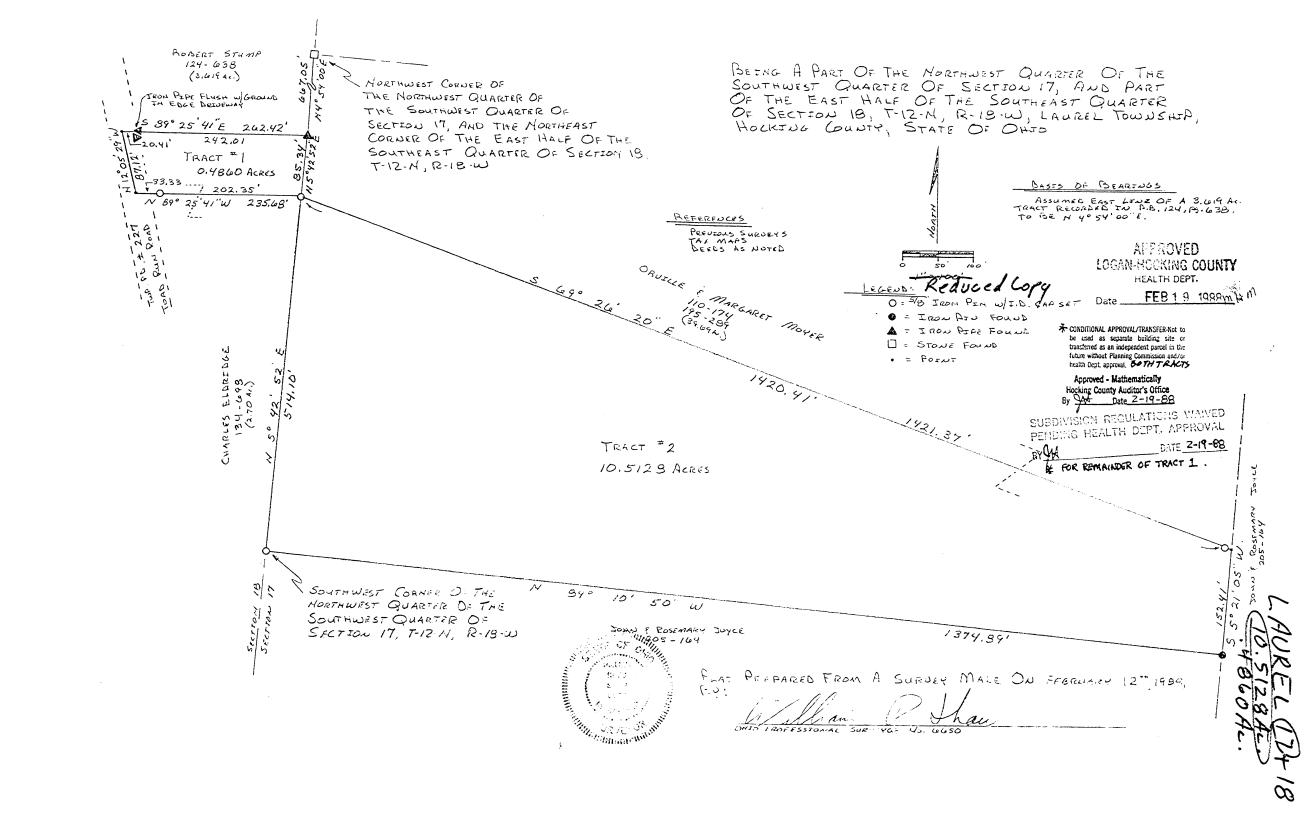
Affiant further says that, by examination of the deed records for adjoining properties and by performing his survey in the field, he was able to determine the true boundary lines of the aforesaid parcel of real estate and to complete a metes and bounds description of said parcel, which description is as follows:

Situated in Laurel Township, Hocking County, Ohio; being part of Fractional Lot 4 and part of the Southeast quarter of the Northeast quarter of Section 17, Township 12, Range 18; and being more particularly described as follows:

Commencing for reference at a 3-1/2" axle found at the Northeast corner of the Southwest quarter of the Northeast quarter of said Section 17; thence North 90 degrees 00 minutes 00 seconds East a distance of 613.34 feet to a point in the center of Township Road 220, Dunlap Road, from which an iron pin previously set by Paul Clapsaddle on April 27, 1977, at the Northeast corner of the Southeast quarter of the Northeast quarter of said Section 17 bears North 90 degrees 00 minutes 00 seconds East at a distance of 785.90 feet; thence with the center of said Township Road 220 South 11 degrees 17 minutes 15 seconds East a distance of 328.00 feet to a 5/8" iron pin set and being the point of beginning of the tract of land to be described; thence leaving said Township Road 220 North 79 degrees 44 minutes 00 seconds East a distance of 303.00 feet to a 5/8" iron pin set and passing 5/8" iron pins set at distances of 10.00 feet and 190.00 feet; thence South 45 degrees 00 minutes 00 seconds West a distance of 350.90 feet to a 5/8" iron pin set in the center of said Township Road 220 and passing 5/8" iron pins set at distances of 230.90 feet and 335.90 feet; thence with the center of said Township Road 220 North 14 degrees 27 minutes 00 seconds West a distance of 220.46 feet to the point of beginning containing .695 acres more or less, subject to the public easement of said Township Road 220 and any private easements of record.

The above .695 acre survey is intended to describe all of a .696 acre trace as deeded to Martha Clutter, deed reference Volume 185,

4ONG & MICHALSKI ATTORNEYS AT LAW II WEST MAIN STREET POST OFFICE BOX 815 LOGAN, OHIO 49198 (014) 395-0648 Works



William R. Shaw & Associates, Inc.

CONSULTING ENGINEERS & SURVEYORS WILLIAM R. SHAW, P.E., P.S.

63 WEST MAIN STREET LOGAN OHIO 43138 (614) 385-4349

Description of Survey for Charles Eldridge

TRACT #1

Being a part of a 2.70 acre tract last transferred to Charles Eldridge as recorded in Deed Book 134 at page 698, Hocking County Recorder's Office, said tract being a part of the east half of the southeast quarter of Section 18, T-12-N, R-18-W, Laurel Township, Hocking County, State of Ohio, and being more particularly described as follows:

Beginning at an iron pipe found at the northeast corner of sais 2.70 acre tract, a stone found at the northeast corner of the east half of the southeast quarter of said section bears North 4° 54' 00" East a distance of 667.05 feet:

Thence with the section line, South $5\,^{\circ}$ 42' 52" West a distance of 85.34 feet to a 5/8" iron pin with I.D. cap set;

Thence leaving the section line, North 89° 25' 41" West, passing a 5/8" iron pin with I.D. cap set at 202.35 feet, going a total distance of 235.68 feet to a point in the centerline of Township Road No. 227;

Thence with the centerline of said road, North 12°05' 29" West a distance of 87.12 feet to a point at the northwest corner of said 2.70 acre tract;

Thence South 89° 25' 41" East, passing an iron pipe found at 20.41 feet, going a total distance of 262.42 feet to the place of beginning, containing 0.4860 acres, more or less, subject to the right of way of Township Road No. 227 and all easements of record.

The bearings used assumed the east line of a 3.619 acre tract recorded in Deed Book 124 at page 638 to be North 4° 54' 00" East, and are to be used for the determination of angles only.

The above description was prepared from a survey made on February 12th, 1988, by William R. Shaw, Ohio Professional Surveyor No. 6650.

CONDITIONAL APPROVAL/TRANSFER-Not to Approved - Mathematically
Hocking County Auditor's Office
By Date 2-19-88

be used as separate building site or transferred as an independent parcel in the future without Planning Commission and/or health Dept. approval.

SUBDIVISION REGULATIONS WAIVED PENDING HEALTH DEPT. APPROVAL

William R. Shaw & Associates, Inc.

CONSULTING ENGINEERS & SURVEYORS WILLIAM R. SHAW, P.E., P.S.

63 WEST MAIN STREET LOGAN OHIO 43138 (614) 385-4349

Description of Survey for Orville Moyer

TRACT # 2

Being a part of a 39.69 acre tract last transferred to Orville Moyer as recorded in Deed Book 195 at page 289, Hocking County Recorder's Office, said tract being a part of the northwest quarter of the southwest quarter of Section 17, T-12-N, R-18-W, Laurel Township, Hocking County, State of Ohio, and being more particularly described as follows:

Beginning at a 5/8" iron pin with I.D. cap set at the southwest corner of the northwest quarter of the southwest quarter of Section 17, T-12-N, R-18-W;

Thence with the section line, North 5° 42' 52" East a distance of 514.10 feet to a 5/8" iron pin with I.D. cap set;

Thence leaving the section line, South 69° 26' 20" East, passing a 5/8" iron pin with I.D. cap set at 1420.41 feet, going a total distance of 1421.37 feet to a point on the east line of said quarter quarter section;

Thence South 5°21'05" West a distance of 152.41 feet to an iron pin found at the southeast corner of said quarter quarter section;

Thence North 84 10' 50" West a distance of 1374.89 feet to the place of beginning, containing 10.5128 acres, more or less, subject to all legal easements of record.

The bearings used assumed the east line of a 3.619 acre tract recorded in Deed Book 124, page 638 to be North 4° 54' 00" East, and are to be used for the determination of angles only.

The above description was prepared from a survey made on February 12th, 1988, by William R. Shaw, Ohio Professional Surveyor No. 6650.

Approved - Mathematically
Hocking County Auditor's Office
By At Date 2-19-88

CONDITIONAL APPROVAL/TRANSFER-Not to be used as separate building site or transferred as an independent parcel in the future without Planning Commission and/or health Dept. approval.

William Phan

THIS PAGE LEFT BLANK

INTENTIONALLY

THIS PAGE LEFT BLANK

INTENTIONALLY

THIS PAGE LEFT BLANK

INTENTIONALLY

BEING A PART OF THE E/2 OF THE SW/A OF THE SW/A OF THE SE'M OF SEC. 17, LAUREL TUP, T-12W, R-18W, MOCKETUG CO., OHSO NOTE CORED BEARING ARE DAME ON THE DOWN LONG OF SEE, IT AS DUNIOUS SON'S SOLON'W. E/2 OF THE SWILL G. ES. CHARKE VOL. 182, 95,094 (SEALE 15-100) AND CE/W (CO) LEER COCE OF X OF = 0 · - 3000 PAU (FD.) 401.65 (. CE) THE HULLOM SLOPE . [] 30000E REFERENCES: CONTO THE PLACES TRACT A: dead to solve 5.9266 Ac 1880 PLAT RECURS DESDE (AS MOTES) Jaco co core 390.00 540, 81 590000 W TRACT B TRACT D 5.9199 Ac. 5. A236 Ac 390°00'00 W 629.00 A 00 00 00 E 240.00 389.00 TRACT 'C" 6.0300 Ac. 50°00 00 W 60.00 CED TUP. DD. 52,80 (200 Page) COMMISSION GAS (BEEN 300 EASE. SUPPLE WITH CREDITIES DONDER 0 (B) TRACTIC"& COLESSO: 5 67° 56 57 W 33.11 551. 28 ON W 26.89 559 28 04 W 39.53 2. JOYCE VOL. 182, 96, 419 360° 15 35 W 51.06 VOL. 205 86. 301 563°33 24'W 50.22' O.R. VOL. A1, R6. 793 570° AZ 34'W 126.03 581° 23 07"W 56.70" N82"37 23"W 65.AT @ YEST . SE 33.M 118.04. @ STT 53 OT W 94.00 SECOP. OF THE EX OF THE SWIA SE IT. LADEL TUP 21.825 J-589°50'01"W JEC. 20 529°50'01'W 1006.74 99.00 Approved - Mathematically Housing Green's Engineer's office 19 few New 12-29-97 SHAT GRESHRED FROM SELEV MANE DEC. 11 APP DEC . 30, 1947 . BY: MICHAEL P. BEHRY

\$-6903

TRACT

Being a part of a tract of land last transferred in Vol. 41, Pg. 793, Hocking Co. Official Records, situated in the E 1/2 of the SW 1/4 and the SW 1/4 of the SE 1/4 of Sec. 17, Laurel Twp., T-12N, R-18W, Hocking Co., Ohio, and being more particularly described as follows:

Beginning at a point in the center of Twp. Rd. No. 546, said point being referenced by a

Beginning at a point in the center of Twp. Rd. No. 546, said point being referenced by a stone monument found on the SE corner of said E 1/2 of the SW 1/4 which bears S 0 degrees 09' 59" E a distance of 721.01 ft. and S 89 degrees 50' 01" W a distance of 99.08 ft.;

Thence, with the center of Twp. Rd. 546, N 60 degrees 04' 59" W a distance of 69.22 ft. to a point;

Thence, with a series of new lines the following nine (9) courses:

- 1) N O degrees 00' 00" E, passing an iron pin set at 15.00 ft., going a total distance of 110.56 ft. to an iron pin set;
 - 2) N 47 degrees 32' 15" W a distance of 158.07 ft. to an iron pin set;
 - 3) N O degrees 03' 10" E a distance of 560.86 ft. to an iron pin set;
 - 4) S 90 degrees 00' 00" W a distance of 540.81 ft. to an iron pin set;
- 5) N O degrees 00' 00" E, passing an iron pin set at 42.20 ft., going a total distance of 344.28 ft. to an iron pin set;
 - 6) N 90 degrees 00' 00" E a distance of 601.65 ft. to an iron pin set;
 - 7) S 0 degrees 03' 10" W a distance of 879.21 ft. to an iron pin set;
 - 8) S 47 degrees 32' 15" E a distance of 157.34 ft. to an iron pin set;
- 9) S O degrees 00' 00" W, passing an iron pin set at 156.51 ft., going a total distance of 171.51 ft. to the place of beginning, containing 5.9266 acres, more or less, and being subject to the right-of-way of Twp. Rd. No. 546 and all valid easements.

Cited bearings are based on the south line of Sec. 17 as running S 89 degrees 50' 01" W. All iron pins described as being set are 5/8" X 30" with an attached plastic identification cap.

The above description is the result of an actual survey made by Michael P. Berry, Ohio Registered Surveyor No. 6803, from December 11 to December 20, 1997.

Approved - Mathematically
Hocking County Engineer's office

1: M. A. Late 12-29-97

nael P. Berry #6

DESCRIPTION OF SURVEY FOR MRS. ROSEMARY JOYCE

TRACT "B"

Being a part of a tract of land last transferred in Vol. 41, Pg. 793, Hocking Co. Official Records, situated in the E 1/2 of the SW 1/4 and the SW 1/4 of the SE 1/4 of Sec. 17, Laurel Twp., T-12N, R-18W, Hocking Co., Ohio, and being more particularly described as follows:

Beginning, for reference, at a point in the center of Twp. Rd. 546, said point being referenced by a stone monument found on the SE corner of said E 1/2 of thw SW 1/4 which bears S 0 degrees 09' 59" E a distance of 721.01 ft. and S 89 degrees 50' 01" W a distance of 99.08 ft.;

Thence, with the center of said Twp. road, N 60 degrees 04' 59" W a distance of 69.22 ft. to a point, said point being the principal place of beginning for the tract herein described; Thence continuing with the center of Twp. Rd. 546 the following two (2) courses:

- 1) N 87 degrees $\overline{57}$ ' 01" W a distance of 41.64 ft. to a point;
- 2) S 84 degrees 02' 55" W a distance of 18.48 ft. to a point;

Thence leaving Twp. Rd. 546 and with a series of new lines the following eight (8) courses:

- 1) N O degrees 00' 00" E, passing an iron pin set at 15.00 ft., going a total distance of 84.57 ft. to an iron pin set;
 - 2) N 47 degrees 32' 15" W a distance of 453.56 ft. to an iron pin set;
 - 3) S 90 degrees 00' 00" W a distance of 262.31 ft. to an iron pin set;
 - 4) N O degrees 00' 00" E a distance of 387.80 ft. to an iron pin set;
 - 5) N 90 degrees 00' 00" E a distance of 540.81 ft. to an iron pin set;
 - 6) S O degrees 03' 10" W a distance of 560.86 ft. to an iron pin set;
 - 7) S 47 degrees 32' 15" E a distance of 158.07 ft. to an iron pin set;
- 8) S 0 degrees 00' 00" W, passing an iron pin set at 95.56 ft., going a total distance of 110.56 ft. to the principal place of beginning, containing 5.9199 acres, more or less, and being subject to the right-of-way of Twp. Rd. No. 546 and all valid easements.

Cited bearings are based on the south line of Sec. 17 as running S 89 degrees 50' 01" W. All iron pins described as being set are 5/8" X 30" with an attached plastic identification cap.

The above description is the result of an actual survey made by Michael P. Berry, Ohio Registered Surveyor No. 6803, from December 11 to December 20, 1997.

Approved - Mathematically
Hocking County Engineer's office

By Aw Date 12-29-97

Michael P. Berry

#6803

DESCRIPTION OF 30.0 FT. EASEMENT

Being a non-exclusive 30.0 ft. wide easement for the purpose of ingress & egress across part of a tract described in O.R. Vol. 41, Pg. 793, situated in the E 1/2 of the SW 1/4 of Sec. 17, Laurel Twp., T-12N, R-18W, Hocking Co., Ohio. The centerline of said easement is described as follows:

Beginning at a point in the center of a private roadway, said point being referenced by a stone monument found on the SE corner of said E 1/2 of the SW 1/4 which bears S 0 degrees 09' 59" E a distance of 608.40 ft. and S 89 degrees 50' 01" E a distance of 768.16 ft.;

Thence with the center of said roadway the following eight (8) courses:

- 1) N 77 degrees 53' 07" E a distance of 94.00 ft. to a point;
- 2) S 87 degrees 26' 33" E a distance of 178.04 ft. to a point;
- 3) S 82 degrees 37' 23" E a distance of 65.47 ft. to a point;
- 4) N 81 degrees 23' 07" E a distance of 56.70 ft. to a point;
- 5) N 70 degrees 42' 34" E a distance of 126.03 ft. to a point;
- 6) N 63 degrees 33' 24" E a distance of 50.22 ft. to a point;
- 7) N 60 degrees 15' 35" E a distance of 51.06 ft. to a point;
- 8) N 59 degrees 28' 04" E a distance of 39.53 ft. to a point of termination in the center of Twp. Rd. No. 546;

The above description is the result of an actual survey made by Michael P. Berry, Ohio Registered Surveyor No. 6803, from December 11 to December 20, 1997.

Approved - Atathematically
Blocking County Engineer's office
My Au Date 12-29-97

Michael P. Berry

#6803

TRACT-"C".

Being a part of a tract of land last transferred in Vol. 41, Pg. 793, Hocking Co. Official Records, situated in the E 1/2 of the SW 1/4 of Sec. 17, Laurel Twp., T-12N, R-18W, Hocking Co., Ohio, and being more particularly described as follows:

Beginning at a point in the center of a private roadway, said point being referenced by a stone monument found on the SE corner of said E 1/2 of the SW 1/4 which bears S 0 degrees 09' 59" E a distance of 608.40 ft. and N 89 degrees 50' 01" E a distance of 768.16 ft.;

Thence with a series of new lines the following four (4) courses:

- 1) N O degrees 00' 00" E, passing an iron pin set at 15.00 ft., going a total distance of 480.00 ft. to an iron pin set;
 - 2) N 90 degrees 00' 00" E a distance of 389.00 ft. to an iron pin set;
 - 3) S 47 degrees 32' 15" E a distance of 403.82 ft. to an iron pin set;
- 4) S O degrees 00' 00" W, passing an iron pin set at 45.00 ft., going a total distance of 60.00 ft. to a point in the center of Twp. Rd. No. 546;

Thence with the center of Twp. Rd. 546 the following two (2) courses:

- 1) S 67 degrees 56' 37" W a distance of 33.11 ft. to a point;
- 2) S 59 degrees 28' 04" W a distance of 26.89 ft. to a point, said point being the termination of Twp. Rd. 546;

Thence with the center of a private roadway the following eight (8) courses:

- 1) S 59 degrees 28' 04" W a distance of 39.53 ft. to a point;
- 2) S 60 degrees 15' 35" W a distance of 51.06 ft. to a point;
- 3) S 63 degrees 33' 24" W a distance of 50.22 ft. to a point;
- 4) S 70 degrees 42' 34" W a distance of 126.03 ft. to a point;
- 5) S 81 degrees 23' 07" W a distance of 56.70 ft. to a point;
- 6) N 82 degrees 37' 23" W a distance of 65.47 ft. to a point;
- 7) N 87 degrees 26' 33" W a distance of 178.04 ft. to a point;
- 8) S 77 degrees 53' 07" W a distance of 170.04 ft. to the place of beginning, containing
- 6.0300 acres, more or less, and being subject to the right-of-way of Twp. Rd. 546 and all valid easements.

 Cited bearings are based on the south line of Sec. 17 as running S 89 degrees 50' 01" W.

Cited bearings are based on the south line of Sec. 17 as running S 89 degrees 50' 01" W. All iron pins described as being set are 5/8" X 30" with an attached plastic identification cap.

The above description is the result of an actual survey made by Michael P. Berry, Ohio Registered Surveyor No. 6803, from December 11 to December 20, 1997.

Approved - Mathematically
Hocking County Engineer's office

2) A Whate 12-29-97

Michael P. Berry

#6803

DESCRIPTION OF SURVEY FOR MRS. ROSEMARY JOYCE

PRACT

Being a part of a tract of land last transferred in Vol. 41, Pg. 793, Hocking Co. Official Records, situated in the E 1/2 of the SW 1/4 of Sec. 17, Laurel Twp., T-12N, R-18W, Hocking Co., Ohio, and being more particularly described as follows:

Beginning at an iron pin set which bears S 0 degrees 09' 59" E a distance of 1089.09 ft. and N 89 degrees 50' 01" E a distance of 1006.76 ft. from a stone monument found on the SE corner of said E 1/2 of the SW 1/4 of Sec. 17;

Thence with a series of new lines the following six (6) courses:

- 1) N O degrees 00' 00" E a distance of 490.00 ft. to an iron pin set;
- 2) N 90 degrees 00' 00" E a distance of 390.00 ft. to an iron pin set;
- 3) S O degrees 00' 00" W, passing an iron pin set at 42.20 ft., going a total distance of 430.00 ft. to an iron pin set;
 - 4) N 90 degrees 00' 00" E a distance of 262.31 ft. to an iron pin set;
 - 5) S 47 degrees 32' 15" E a distance of 453.56 ft. to an iron pin set;
- 6) S O degrees 00' 00" W, passing an iron pin set at 69.57 ft., going a total distance of 84.57 ft. to a point in the center of Twp. Rd. 546;

Thence with the center of said Twp. road the following two (2) courses:

- 1) S 84 degrees 02' 55" W a distance of 24.28 ft. to a point;
- 2) N 88 degrees 56' 42" W a distance of 35.85 ft. to a point;

Thence leaving Twp. Rd. 546 and with new lines the following three (3) courses:

- 1) N O degrees 00' 00" E, passing an iron pin set at 15.00 ft., going a total distance of 60.00 ft. to an iron pin set;
 - 2) N 47 degrees 32' 15" W a distance of 403.82 ft. to an iron pin set;
- 3) S 90 degrees 00' 00" W, passing an iron pin set at 389.00 ft., going a total distance of 629.00 ft. to the place of beginning, containing 5.4236 acres, more or less, and being subject to the right-of-way of Twp. Rd. 546 and all valid easements.

Cited bearings are based on the south line of Sec. 17 as running S 89 degrees 50' 01" W. All iron pins described as being set are 5/8" X 30" with an attached plastic identification cap.

The above description is the result of an actual survey made by Michael P. Berry, Ohio Registered Surveyor No. 6803, from December 11 to December 20, 1997.

Approved - Mathematically
Hocking County Engineer's office

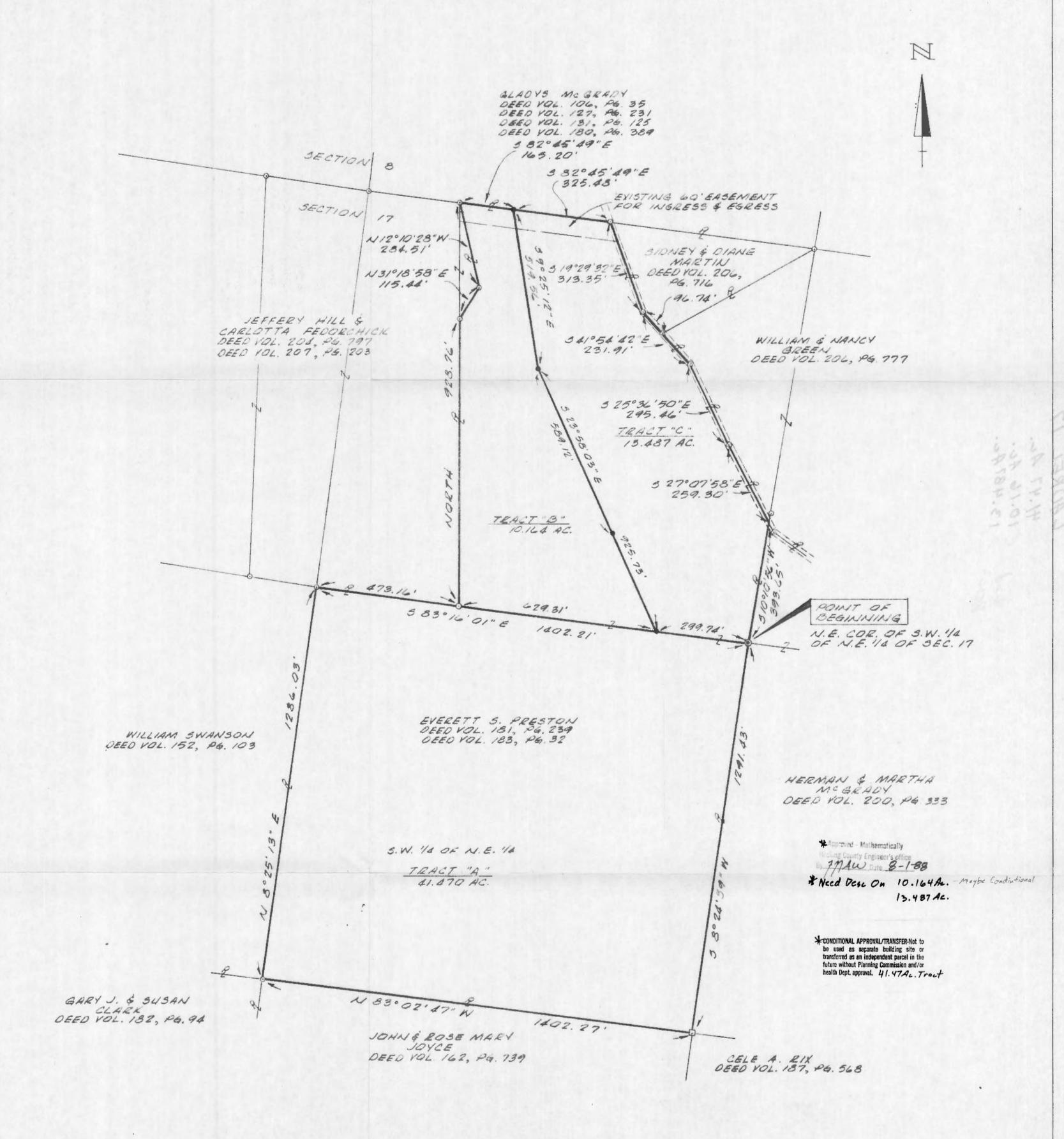
by Acustate 1229-47

Michael P. Berry

#680

PLAT OF SURVEY

SITUATED IN THE STATE OF OHIO, COUNTY OF HOCKING, TOWNSHIP OF LAUREL AND BEING LOCATED IN THE NORTHWEST QUARTER OF THE NORTHEAST QUARTER OF SECTION 17, TOWNSHIP 12, RANGE 18 AND THE SOUTH-WEST QUARTER OF THE NORTHEAST QUARTER OF SECTION 17, TOWNSHIP 12, RANGE 18 AS CONVEYED TO EVER-ETT S. PRESTON IN DEED VOLUME 181, PAGE 239 AND DEED VOLUME 183, PAGE 32, ALL RECORDS OF THE RECORDER'S OFFICE, HOCKING COUNTY, OHIO.



The bearing system for this plat is based on a previous survey by Henry Jones dated January 15, 1982, on file at the Office of the Hocking County Engineer, Logan, Ohio.

All Iron Pins set are 3/4 inch (inside diameter) iron pipe with plastic identification caps unless otherwise noted.

0 100 200 400 SCALE: 1"= 200" I hereby certify that this plat was prepared from an actual field survey of the premises in April of 1988 and from existing public records and that said plat correctly shows the limits of the parcel to be conveyed.

Jerry E. Cassell, Registered Surveyor No. 6378

LEGEND

· IRON PIN SET

O IRON PIN FOUND

O AXLE FOUND

A RAILROAD SPIKE FOUND

VISTA SURVEYING SERVICES, INC. PROFESSIONAL SURVEYORS

2:525 Buena Vista Road Rokbridge, Dhio 43149

(614) 969-4101

DESCRIPTION OF A 41.470 ACRE PARCEL OF LAND

Situated in the State of Ohio, County of Hocking, Township of Laurel, and being the southwest quarter of the northeast quarter of Section 17, Township 12, Range 18 as conveyed to Everett S. Preston (hereinafter referred to as "Grantor") in Deed Volume 181, Page 239 and Deed Volume 183, Page 32, all records of the Recorder's Office, Hocking County, Ohio and being more particularly described as follows:

<u>BEGINNING</u> at an axle found, said axle being the northeast corner of the southwest quarter of the northeast quarter of Section 17, Township 12, Range 18, on the Grant-or's easterly property line and on the westerly property line of a parcel of land as conveyed to Herman and Martha McGrady in Deed Volume 200, Page 333;

Thence S 8° 24' 39 " W along the east line of the southwest quarter of the northeast quarter of Section 17, the Grantor's easterly property line and the westerly property line of the afforementioned McGrady parcel a distance of 1291.43 feet to a stone found, said stone being the southeast corner of the southwest quarter of the northeast quarter of Section 17, the Grantor's southeasterly property corner, the southwesterly property corner of the afforementioned McGrady parcel and the northeasterly property corner of parcel of land as conveyed to John and Rose Mary Joyce in Deed Volume 162, Page 739;

Thence N 83° 02' 47" W along the south line of the southwest quarter of the northeast quarter of Section 17, the Grantor's southerly property line and the northerly property line of the afforementioned Joyce parcel a distance of 1402.27 feet to an iron pin found, said iron pin being the southwest corner of the southwest quarter of the northeast quarter of Section 17, the Grantor's southwesterly property corner, the northwesterly property corner of the afforementioned Joyce parcel and the southeasterly property corner of a parcel of land as conveyed to William Swanson in Deed Volume 152, Page 103;

Thence N 8° 25' 13" E along the west line of the southwest quarter of the northeast quarter of Section 17, the Grantor's westerly property line and the easterly property line of the afforementioned Swanson parcel a distance of 1286.03 feet to an iron pin found, said iron pin being the northwest corner of the southwest quarter of the northeast quarter of Section 17, the Grantor's northwesterly property corner, the northeasterly property corner of the afforementioned Swanson parcel and on the southerly property line of a parcel of land as conveyed to Jeffery Hill and Carlotta Fedorchick in Deed Volume 207, Page 797 and Deed Volume 207, Page 203;

Thence S 83° 16' 01" E along the north line of the southwest quarter of the northeast

quarter of Section 17, the Grantor's northerly property line and the southerly property

line of the afforementioned Hill and Fedorchick parcel a distance of 473.16 feet to an

iron pin found, said iron pin being on the north line of the southwest quarter of the

northeast quarter of Section 17, a corner of the Grantor and the southeasterly proper-

ty corner of the afforementioned Hill and Fedorchick parcel;

Thence continuing S 83° 16' 01" E along the north line of the southwest quarter of the

northeast quarter of Section 17 and through the Grantor's lands a distance of 929.05

feet (passing an iron pin set at 629.31 feet) to the point of beginning, containing

41.470 acres, more or less, and subject to all legal easements and rights of way of rec-

ord.

The bearing system for this description is based on a plat of survey by Henry N. Jones

dated January 15, 1982 on file at the Office of the Hocking County Engineer, Logan,

Ohio.

All iron pins set are 3/4 inch diameter pipe with plastic identification caps unless stat-

ed otherwise.

This description was prepared on July 31, 1988 by Jerry L. Cassell, Registered Survey-

or No. 6378 for Vista Surveying Services, Inc. and is based on an actual field survey

and existing public records.

Approved - Mathematically

Hooking County Engineer's office by 11 AW 2018 8-1-88

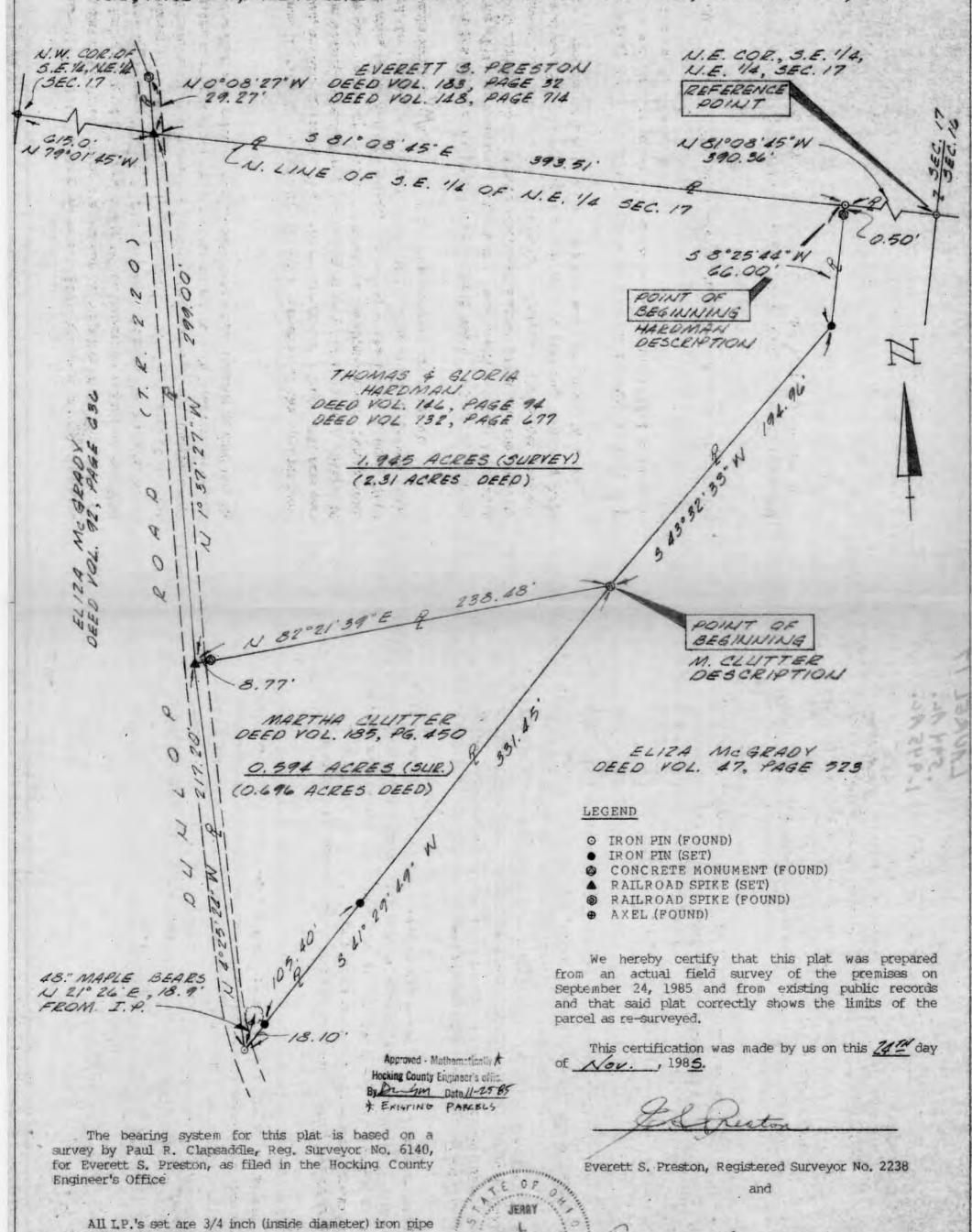
CONDITIONAL APPROVAL/TRANSFER Not to be used as separate building site or transferred as an indexes building

transferred as an independent parcel in the future without Planning Commission and/or

"no" Pont copioval

PLAT OF RE-SURVEY

SITUATED IN THE STATE OF OHIO, COUNTY OF HOCKING, TOWNSHIP OF LAUREL AND BEING TWO (2) PARCELS OF LAND LOCATED IN THE SOUTHEAST QUARTER OF THE NORTHEAST QUARTER OF SECTION 17, TOWNSHIP 12, RANGE 18, CONGRESS LANDS AS CONVEYED TO MARTHA CLUTTER IN DEED VOLUME 185, PAGE 450, AND THOMAS & GLORIA HAROMAN IN DEED VOLUME 146, PAGE 94 AND DEED VOLUME 132, PAGE 477, ALL RECORDS OF THE RECORDER'S OFFICE, MOCKING CO., OHIO.



S-8370

Jerry L. Cassell, Registered Surveyor No. 6378

with plastic identification caps.

3CALE: |"=50"

DESCRIPTION OF A 1.945 ACRE PARCEL OF LAND

Situated in the State of Ohio, County of Hocking, Township of Laurel, being part of Fractional Lot 4 and part of the southeast quarter of the northeast quarter of Section 17, Township 12, Range 18, Congress Lands as conveyed to Thomas and Gloria Hardman in Deed Vol. 146, Page 94 and Deed Volume 132, Page 677, all records of the Recorder's Office, Hocking County, Ohio and being more particularly described as follows:

Commencing for reference at an iron pin found, said iron pin being the northeast corner of the southeast quarter of the northeast quarter of Section 17, the northeast-erly property corner of a 12.00 acre parcel of land as conveyed to Eliza McGrady in Deed Vol. 47, Page 523 and the southerly property line of lands conveyed to Everett S. Preston in Deed Vol. 148, Page 714;

Thence N 81° 08' 45" W along the northerly line of the southeast quarter of the northeast quarter of Section 17, the southerly property line of the aforementioned Preston parcel and the northerly property line of the aforementioned McGrady 12.00 acre parcel a distance of 390.36 feet to an iron pin found, said iron pin being the northwesterly property corner of the aforementioned McGrady 12.00 acre parcel, the northeasterly property corner of the aforementioned Hardman parcel and the true POINT OF BEGINNING for the parcel herein described;

Thence leaving the northerly line of the southeast quarter of the northeast quarter of Section 17 and the southerly property line of the aforementioned Preston parcel S 8° 25' 44" W along the easterly property line of the aforementioned Hardman parcel and the westerly property line of the aforementioned McGrady 12.00 acre parcel a distance of 66.00 feet (passing a concrete monument found at 0.50 feet) to an iron pin set;

Thence S 43° 32' 33" W and continuing along the easterly property line of the aforementioned Hardman parcel and the westerly property line of the aforementioned McGrady 12.00 acre parcel a distance of 194.96 feet to a concrete monument found, said monument being the southeasterly property corner of the aforementioned Hardman parcel, on the westerly property line of the aforementioned McGrady 12.00 acre parcel, the eastern most property corner of a parcel of land as conveyed to Martha Clutter in Deed Vol. 185, Page 450;

Thence S 82° 21' 39" W along the southerly property line of the aforementioned Hardman parcel and the northerly property line of the aforementioned Clutter parcel a distance of 238.48 feet to a railroad spike set (passing a concrete monument found at 229.71 feet), said spike being the southwesterly property corner of the afforementioned Hardman parcel, the northwesterly property corner of the afforementioned Clutter parcel, at an angle point in the easterly property line of a 25.00 acre parcel of land as conveyed to Eliza McGrady in Deed Volume 92, Page 636, and the centerline of Dunlop Road (Township Road 220);

Thence N 1° 37' 27" W along the centerline of Dunlop Road, the westerly property line of the aforementioned Hardman parcel, and the easterly property line of the aforementioned McGrady 25.00 acre parcel a distance of 299.00 feet to a railroad spike set, said spike being the northwesterly property corner of the afforementioned Hardman parcel, the northeasterly property corner of the afforementioned McGrady 25.00 acre parcel, and a property corner of the aforementioned Preston parcel;

Thence S 81° 08' 45" E along the northerly property line of the aforementioned Hardman parcel, the southerly property line of the aforementioned Preston parcel, and the northerly line of the southeast quarter of the northeast quarter of Section 17 a distance of 393.51 feet to the point of beginning, containing 1.945 acres, more or less, and subject to all legal easements and rights of way of record.

The bearing system for this description is based on a survey made by Paul Clapsaddle, Registered Surveyor No. 6140, for Everett S. Preston, as filed in the office of the Hocking County Engineer.

All I.P.'s set are 3/4 inch (inside diameter) iron pipe with plastic identification caps.

This description was prepared on Nov. 24, 1985 by Jerry L. Cassell, Registered Surveyor No. 6378 and is based on an actual field survey and existing public records.

Approved - Mathematically & Hocking County Engineer's office By Am Date 11-25-85 Existing PARCOL

DESCRIPTION OF A 0.594 ACRE PARCEL OF LAND

Situated in the State of Ohio, County of Hocking, Township of Laurel, being part of Fractional Lot 4 and part of the southeast quarter of the northeast quarter of Section 17, Township 12, Range 18, Congress Lands as conveyed to Martha Clutter in Deed Vol. 185, Page 450, all records of the Recorder's Office, Hocking County, Ohio and being more particularly described as follows:

Commencing for reference at an iron pin found, said iron pin being the northeast corner of the southeast quarter of the northeast quarter of Section 17, the northeast-erly property corner of a 12.00 acre parcel of land as conveyed to Eliza McGrady in Deed Vol. 47, Page 523 and the southerly property line of lands conveyed to Everett S. Preston in Deed Vol. 148, Page 714;

Thence N 81° 08' 45" W along the northerly line of the southeast quarter of the northeast quarter of Section 17, the southerly property line of the aforementioned Preston parcel and the northerly property line of the aforementioned McGrady 12.00 acre parcel a distance of 390.36 feet to an iron pin found, said iron pin being the northwesterly property corner of the aforementioned McGrady 12.00 acre parcel and the northeasterly property corner of parcel of land as conveyed to Thomas and Gloria Hardman in Deed Vol. 146, Page 94 and Deed Vol. 132, Page 677;

Thence leaving the northerly line of the southeast quarter of the northeast quarter of Section 17 and the southerly property line of the aforementioned Preston parcel S 8° 25' 44" W along the easterly property line of the aforementioned Hardman parcel and the westerly property line of the aforementioned McGrady 12.00 acre parcel a distance of 66.00 feet (passing a concrete monument found at 0.50 feet) to an iron pin set;

Thence S 43° 32' 33" W and continuing along the easterly property line of the aforementioned Hardman parcel and the westerly property line of the aforementioned McGrady 12.00 acre parcel a distance of 194.96 feet to a concrete monument found, said monument being the southeasterly property corner of the aforementioned Hardman parcel, on the westerly property line of the aforementioned McGrady 12.00 acre parcel, the eastern most property corner of a parcel of land as conveyed to Martha Clutter in Deed Vol. 185, Page 450 and the true POINT OF BEGINNING for the parcel herein described;

Thence S 41° 29' 49" W along the easterly property line of the aforementioned Clutter parcel and continuing along the westerly property line of the aforementioned McGrady 12.00 acre parcel a distance of 331.45 feet (passing an iron pin set at 207.95 feet and an iron pin set at 313.35 feet) to an iron pin found in the center of Dunlop Road (Township Road No. 220), said iron pin bears S 21° 26' W a distance of 18.9 feet from a 48 inch Maple tree and is the southern most corner of the aforementioned Clutter parcel, a property corner of the aforementioned McGrady 12.00 acre parcel and a corner of a 25.00 acre parcel of land as conveyed to Eliza Mcgrady in Deed Vol. 92, Page 636;

Thence N 4° 25' 24" W generally along the centerline of the aforementioned Dunlop Road, the easterly property line of the aforementioned McGrady 25.00 acre parcel and the westerly property line of the aforementioned Clutter parcel a distance of 217.20 feet to a railroad spike set in the center of the aforementioned Dunlop Road, said spike being on the easterly property line of the aforementioned McGrady 25.00 acre parcel, the southwesterly property corner of the aforementioned Hardman parcel and the northwesterly property corner of the aforementioned Clutter parcel;

Thence leaving the center of the aforementioned Dunlop Road and the westerly property line of the aforementioned McGrady 25.00 acre parcel N 82° 21' 39" E along the southerly property line of the aforementioned Hardman parcel and the northerly property line of the aforementioned Clutter parcel a distance of 238.48 feet (passing a concrete monument found at 8.77 feet) to the point of beginning, containing 0.594 acres, more or less, and subject to all legal easements and rights of way of record.

The bearing system for this description is based on a survey made by Paul Clapsaddle, Registered Surveyor No. 6140, for Everett S. Preston, as filed in the office of the Hocking County Engineer.

All I.P.'s set are 3/4 inch (inside diameter) iron pipe with plastic identification caps.

This description was prepared on Nov. 24, 1985 by Jerry L. Cassell, Registered Surveyor No. 6378 and is based on an actual field survey and existing public records.

Approved - Mathematically *
Hocking County Engineer's office
By Dic 4M Date 11-25-85

**Existing PMace1

BEING THE NWIL OF THE SWIN OF SEC. 17, LAUREL TWP. T-12N. R-18W. MOCKING CO., ONTO NOTE: CITED MEARINGS ARE BACED ON THE EAST LEVE OF A 3.619 AC. TOACT DESCRIPTION ON VOL. 124, PC. L38 AS RUNNING NIA "54" 00" E. W. SWALLSON NW COE OF THE NW'S OF THE SW'S 2. DT YOL. 152, PG. 103 1376.30 DRYIME MOYER 39,9925 ACRES LINK OF THE SWK YOL. 195, PG. 289 VOL. 110, PG. 174 SCALE - 1" = 100 0 = 1/2" JEON PIN (S) W/ ED CAP [= STONE MONUMENT (F) @ = JRON PIPE (F) X . X X = EXSETSIG FENCE REFERENCES COUNTY TAX PLATS SURVEYS OF RELOAD 1880 PLAT RECOIDS DEEDS (AS MOTED) Approved - Mathematically Hocking County Engineer's office

By 14 Jag Date 6-24-87 SW COR. OF THE NW/A OF THE SWA Z 1373.69' 2501 W MEN CUAP. YOL. 111, 96.10 I WERE DECIME THAT THIS PLAT IS A TRUE AND ACCUBATE REPRESENTATION OF THE PREFESS SHOWN MEDERN AS DETERMINED BY MY ACTUAL SLEVEY MADE UNIDED MY DEDECT SUPERVISION FROM APRIL 26 TO JULE 26, 1987. SW CORNER OF 5 SEC. 17, T-12N, R-18W

DESCRIPTION OF SURVEY FOR MR. & MRS. ROGER STRATTON

Being the premises last transferred to Orville Moyer in Vol. 110, Pg. 174, and Vol. 195, Pg. 289, Hocking Co. Deed Records, further described as being the NW% of the SW% of Sec. 17, Laurel Twp., T-12N, R-18W, Hocking Co., Ohio, and being more particularly described as follows:

Beginning at an iron pin set on the SW corner of said NW4 of the SW4, said pin being referenced by a stone monument found on the SW corner of Sec. 17 which bears S 50 42' 52" W a distance of 1266.85 ft.

Thence, with the west line of said Sec. 17 the following two (2) courses:

- 1) N 5° 42' 52" E a distance of 599.44 ft. to an iron pipe found;
- 2) N 4° 54' 00" E a distance of 667.37 ft. to a stone monument found on the NW corner of said NW4 of the SW4;

Thence, with the north, east and south lines of said quarter-quarter section the following three (3) courses:

- 1) S 84° 36' 22" E a distance of 1376.30 ft. to an iron pin set;
- 2) S 5^o 24' 14" W a distance of 1271.31 ft. to an iron pin set;
- 3) N 84° 25' 01" W a distance of 1373.69 ft. to the place of beginning, containing 39.9925 acres, more or less, and being subject to all valid easements.

Cited bearings are based on the east line of a 3.619 acre tract described in Vol. 124, Pg. 638, as running N 4° 54' 00" E.

All iron pins described as being set are 1/2" X 30" with an attached plastic identification cap.

The above description is the result of an actual survey made by Michael P. Berry, Ohio Registered Surveyor No. 6803, from April 26 to June 26, 1987.

Approved - Mathematically
Hocking County Engineer's office
By ## J# Date 6-24-87

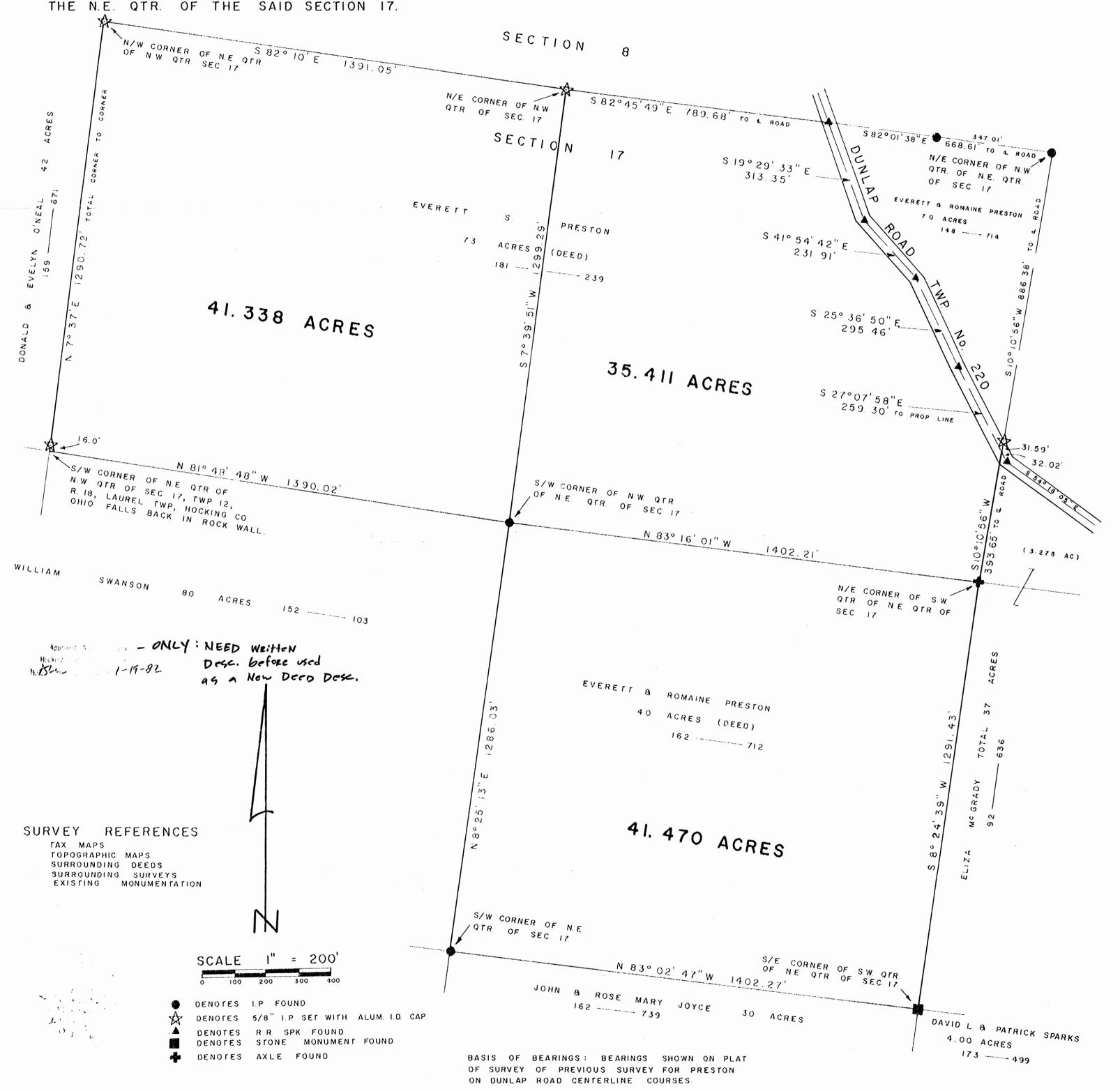
Michael P. Berry

PLAT

OF

SURVEY

EVERETT S. PRESTON TO DELINEATE HIS 73 ACRE TRACT (Deed) D.B. 181 P. 239 AND HIS 40 ACRE TRACT (Deed) D.B. 162 P. 712. THE 73 ACRES BEING THE N.E. QTR OF THE N.W. QTR. OF SECTION 17 AND PART OF THE N.W. QTR. OF THE N.E. QTR. OF SECTION 17, TP. 12, R. 18, LAUREL TOWNSHIP, HOCKING COUNTY, OHIO, AND THE 40 ACRES BEING THE S.W. QTR OF THE N.E. QTR. OF THE SAID SECTION 17.



I HEREBY CERTIFY THAT THIS PLAT CONFORMS TO SURVEY MADE AND BOB MOORE IN JANUARY BY ME SHOWN HEREON. 1982, AND WΕ THAT HAVE FOUND THE LINES AND MARKED THEM AS

DATED: JANUARY 15, 1982.

BY HENRY N. JONES, JR.

REGISTERED SURVEYOR NO. 4027.

BEING A PART OF THE SE'N OF SEC. 17. LAUDEL TUP? T-124, R-18W, ADOCKEDG CO., O+50 MOTE COMED DEPOSITE AND ON THE SOUTH ASSE OF SEC. 17 AS DANGE NOW SO ON'E. 9. JOYCE YOL. 126,76.785 0.2. VOL. AL, 96.793 1188°06'08'E 481.33 902.44 28.7495 Ac. CST. OF VOL. 126, 96. 785, È O.R. VOL. A1, 96. 793) (SEALE 1 -100) (5) red next oxxeh = 0 AD CAP [= some moument(A) 0 = 2000 Pars (FD.) TUP. RD 223 858.07 589° 59 50 W (FRAC. LOT 1, 7Ac. #) 7 R. CF. WICHOLS VOL. 155, 96, 283 B15.69 562.50 16.00 20 01E J89° 50 01"W SE COE. SEC. IT. Q. EF. NECHOLS LANGEL TUP. REFERENCES: 155-283 COUNTY THE PLACE SURVEYS OF RECORD SLAT PRESADED FROM DALEY HAVE 1880 PLAT QECORS DEC. 11 WW DE . 20, 1997, 137. thing County Engineer's office 21 A W Hose 12-29-97 MICHAEL P DEEDS (AS MORES) BERRY \$-6803 SCON ON SQUARE CERTIFICA COM R. 30/05 15A-457 02.11,76.793

DESCRIPTION OF SURVEY FOR MRS. ROSEMARY JOYCE

Being a part of a tract of land last transferred in Vol. 41, Pg. 793, Hocking Co. Official Records, situated in the SE 1/4 of Sec. 17, Laurel Twp., T-12N, R-18W, Hocking Co., Ohio, and being more particularly described as follows:

Beginning at the intersection of the center of an abandoned roadway with the south line of Sec. 17, said point being referenced by a stone monument found on the SE corner of said section which bears N 89 degrees 50' 01" E a distance of 815.69 ft.;

Thence with said south section line, S 89 degrees 50' 01" W a distance of 562.50 ft. to an iron pin set;

Thence with a series of new lines the following three (3) courses:

- 1) N O degrees 24' 50" W a distance of 1119.70 ft. to an iron pin set;
- 2) N 88 degrees 06' 09" E a distance of 902.44 ft. to an iron pin set;
- 3) S 88 degrees 35' 15" E a distance of 481.33 ft. to an iron pin set on the east line of Sec. 17;

Thence, with said east line, S 0 degrees 09' 24" E a distance of 757.49 ft. to an iron pin set;

Thence with the north and west lines of a tract known as fractional lot No. 1 the following two (2) courses:

- 1) S 89 degrees 59' 50" W a distance of 858.07 ft. to an iron pin set in the approximate center of an abandoned roadway;
- 2) S 6 degrees 32' 31" E, passing an iron pipe found at 366.54 ft., going a total distance of 381.01 ft. to the place of beginning, containing 28.7495 acres, more or less, and being subject to the right-of-way of Twp. Rd. No. 223, Twp. Rd. No. 547, and all valid easements.

Cited bearings are based on the south line of Sec. 17 as running N 89 degrees 50' 01" E.

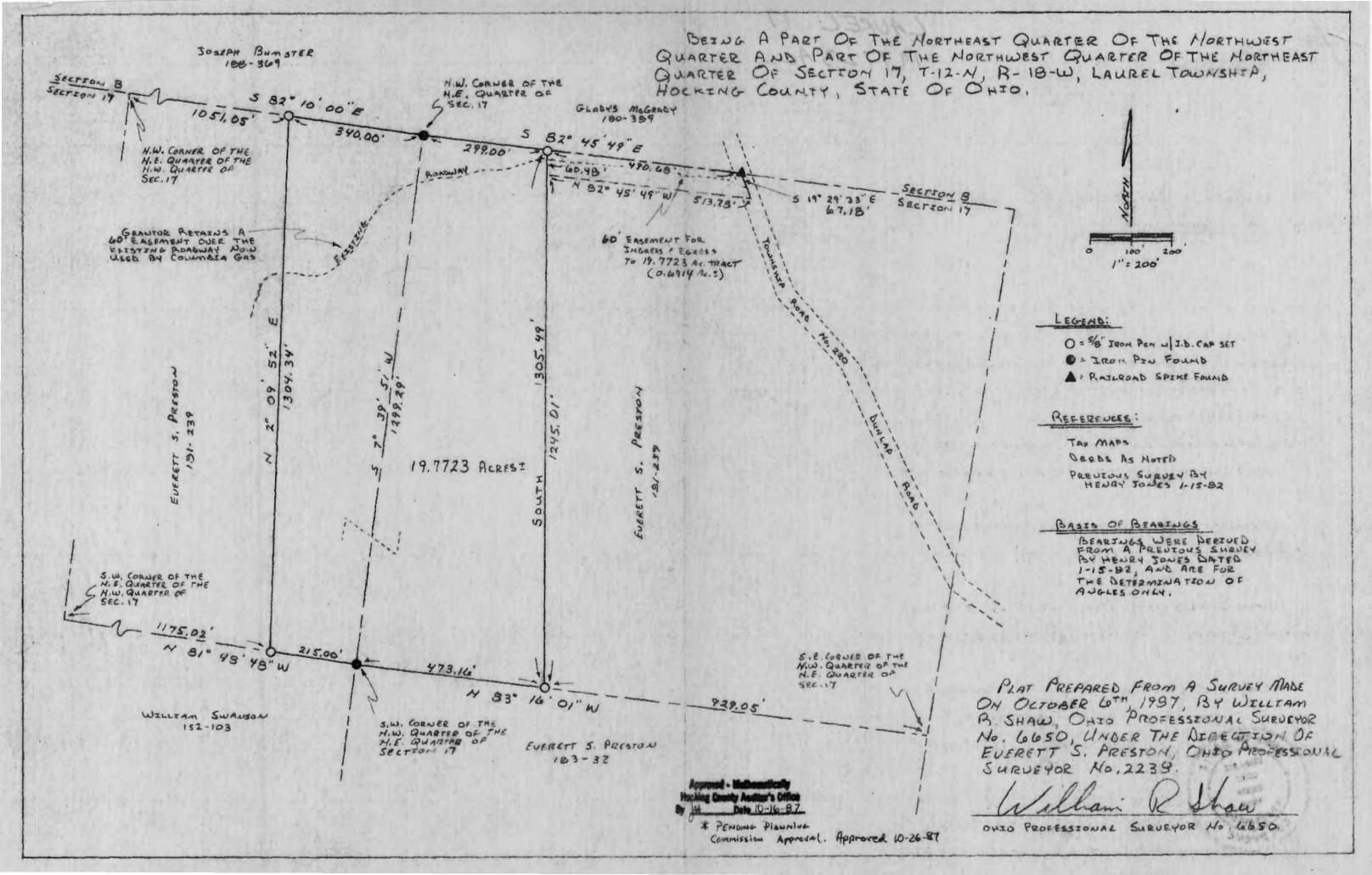
All iron pins described as being set are 5/8" X 30" with an attached plastic identification cap.

The above description is the result of an actual survey made by Michael P. Berry, Ohio Registered Surveyor No. 6803, from December 11 to December 20, 1997.

Approved - Mathematically
Hocking County Engineer's Office
MAU train 12-29-97

Michael P. Berry

#6803



Description of Survey for Everett S. Preston

Being a part of a tract of land last transferred to

Everett S. Preston as recorded in Deed Book 181 at page 239,

Hocking County Recorder's Office, said tract being a part of
the northeast quarter of the northwest quarter and part of
the northwest quarter of the northeast quarter of Section 17,

T-12-N, R-18-W, Laurel Township, Hocking County, State of
Ohio, and being more particularly described as follows:

Beginning at an iron pin found at the northwest corner of the northeast quarter of Section 17, T-12-N, R-18-W;

Thence with the section line, South 82 45' 49" East a distance of 299.00 feet to a 5/8" iron pin with I.D. cap set;

Thence leaving the section line, South a distance of 1305.49 feet to a 5/8" iron pin with I.D. cap set on the south line of the northwest quarter of the northeast quarter of said section;

Thence North 83 16'01" West a distance of 473.16 feet to an iron pin found at the southwest corner of the northwest quarter of the northwest quarter of said section;

Thence with the south line of the northeast quarter of the northwest quarter of said section, North 81 48' 48" West a distance of 215.00 feet to a 5/8" iron pin with I.D. cap set;

Thence leaving the quarter quarter section line, North 2 09' 52" East a distance of 1304.34 feet to a 5/8" iron pin with I.D. cap set on the section line;

Thence with the section line, South 82 10' 00" East a distance of 340.00 feet to the place of beginning, containing 19.7723 acres, more or less, subject to all legal easements of record.

A 60 foot wide easement is also granted for ingress and egrees to the above described tract, said easement being more particularly described as follows:

Beginning at a 5/8" iron pin with I.D. cap set at the northeast corner of the above described 19.7723 acre tract;

Thence with the section line, South 82 45' 49" East a distance of 490.68 feet to a railroad spike found in the centerline of Township Road No. 220, Dunlap Road;

Thence with the centerline of said road, South 19 29'
33" East a distance of 67.18 feet to a point;

Thence leaving the centerline of said road, North 82 45' 49" West a distance of 513.28 feet to a point on the east line of said 19.7723 acre tract;

Thence North a distance of 60.48 feet to the place of beginning, said easement contains 0.6914 acres, more or less.

The grantor also retains a 60 foot wide easement across the north end of said 19.7723 acre tract for ingress and egress to lands to the west, over an existing roadway now used by Columbia Gas.

The bearings used were derived from a previous survey by Henry Jones dated January 15th, 1982, and are to be used for the determination of angles only.

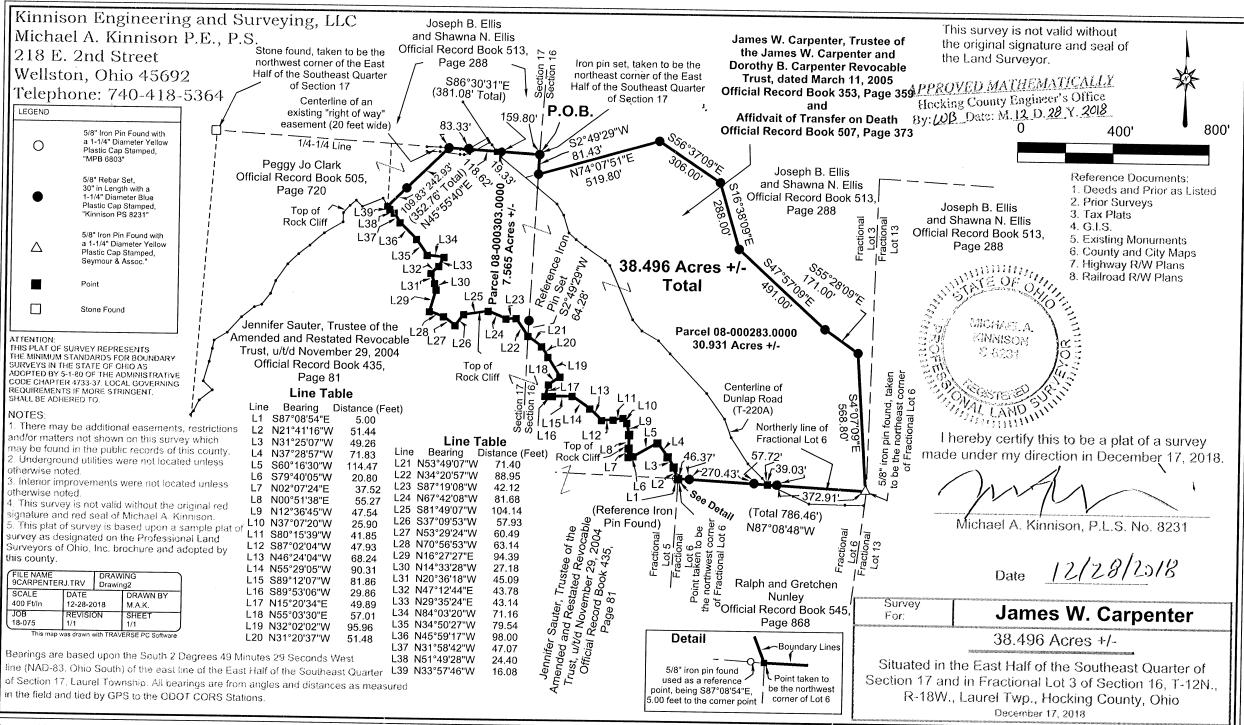
The above description was prepared from a survey made on October 6th, 1987, by William R. Shaw, Ohio Professional Surveyor No. 6650, under the direction of Everett S. Preston, Ohio Professional Surveyor No. 2238.

Willian Dhaw

Approved - Mathematically Hocking County Auditor's Office
By H Date 10-27-87

* Approved by Hocking Co.

Plauning Commission 10-26-87



Survey for James W. Carpenter 38.496 Acres more or less

Situated in the State of Ohio, County of Hocking, Township of Laurel, being in the East Half of the Southeast Quarter of Section 17 and in Fractional Lot 3 of Section 16, Township 12N., Range 18W. and being all the original tracts as transferred to James W. Carpenter, Trustee of the James W. Carpenter and Dorothy B. Carpenter Revocable Trust dated March 11, 2005 and recorded in Official Record Book 353, Page 359 and the Affidavit of the Transfer on Death in Official Record Book 507, Page 373 (Parcels 08-000283.0000 and 08-000303.0000) and being bounded and described as follows:

Beginning at an iron pin set, taken to be the northeast corner of said East Half of the Southeast Quarter of Section 17, taken to be in the west line of said Fractional Lot 3 of Section 16, taken to be the southeasterly corner of a tract as conveyed to Joseph B. Ellis and Shawna N. Ellis and recorded in Official Record Book 513, Page 288, taken to be in the westerly line of a second tract as conveyed to Joseph B. Ellis and Shawna N. Ellis and recorded in Official Record Book 513, Page 288 and being the principle **Point of Beginning** of this survey;

thence with a line taken to be the east line of said East Half of the Southeast Quarter of Section 17, taken to be the west line of said Fractional Lot 3 of Section 16, taken to be the westerly line of said second tract as conveyed to Joseph B. Ellis and Shawna N. Ellis, South 2 degrees 49 minutes 29 seconds West a distance of 81.43 feet to an iron pin set, taken to be in the east line of said East Half of the Southeast Quarter of Section 17, taken to be in the west line of said Fractional Lot 3 of Section 16, taken to be the south westerly corner of said second tract as conveyed to Joseph B. Ellis and Shawna N. Ellis;

thence leaving said East Half of the Southeast Quarter of Section 17, taken to be the west line of said Fractional Lot 3 of Section 16 and with a line taken to be the southerly line of said second tract as conveyed to Joseph B. Ellis and Shawna N. Ellis for the next 6 calls:

- 1. North 74 degrees 7 minutes 51 seconds East a distance of 519.80 feet to an iron pin set; thence
- 2. South 56 degrees 37 minutes 9 seconds East a distance of 306.00 feet to an iron pin set; thence
- 3. South 16 degrees 38 minutes 9 seconds East a distance of 288.00 feet to an iron pin set; thence
- 4. South 47 degrees 57 minutes 9 seconds East a distance of 491.00 feet to an iron pin set; thence
- 5. South 55 degrees 28 minutes 9 seconds East a distance of 171.00 feet to an iron pin set; thence
- 6. South 4 degrees 7 minutes 9 seconds East a distance of 568.80 feet to a 5/8" iron pin found with a 1-1/4" diameter yellow plastic cap stamped "Seymour & Assoc.", taken to be the southeasterly corner of said second tract as conveyed to Joseph B. Ellis and Shawna N. Ellis, taken to be the northeast corner of Fractional Lot 6 of Section 16, taken to be in the westerly line of a third tract as conveyed to Joseph B. Ellis and Shawna N. Ellis and recorded in Official Record Book 513, Page 288, taken to be the northeasterly corner of a tract as conveyed to Ralph and Gretchen Nunley and recorded in Official Record Book 545, Page 868;

thence with a line taken to be the north line of said Fractional Lot 6 of Section 16, taken to be the northerly line of said tract as conveyed to Ralph and Gretchen Nunley, North 87 degrees 8 minutes 48 seconds West a distance of 786.46 feet to a point on the top of a rock cliff, taken to be the northwest corner of said Fractional Lot 6 of Section 16, taken to be the northwesterly

corner of said tract as conveyed to Ralph and Gretchen Nunley, taken to be in the easterly line of a tract as conveyed to Jennifer Sauter, Trustee of the Amended and Restated Revocable Trust, u/t/d November 29, 2004 and recorded in Official Record Book 435, Page 81, said point being South 87 degrees 8 minutes 54 seconds East a distance of 5.00 feet from a 5/8" reference iron pin found with a 1-1/4" diameter plastic cap stamped "MPB 6803", passing iron pins set at distances of 372.91 feet, 469.66 feet and 740.09 feet and passing a point in the centerline of Dunlap Road (T-220A) at a distance of 411.94 feet;

thence leaving the northwest corner of said Fractional Lot 6 of Section 16 and with the top of said rock cliff, taken to be the easterly line of said tract as conveyed to Jennifer Sauter, Trustee of the Amended and Restated Revocable Trust, u/t/d November 29, 2004 for the next 38 calls:

- 1. North 21 degrees 41 minutes 16 seconds West a distance of 51.44 feet to a point; thence
- 2. North 31 degrees 25 minutes 7 seconds West a distance of 49.26 feet to a point; thence
- 3. North 37 degrees 28 minutes 57 seconds West a distance of 71.83 feet to a point; thence
- 4. South 60 degrees 16 minutes 30 seconds West a distance of 114.47 feet to a point; thence
- 5. South 79 degrees 40 minutes 5 seconds West a distance of 20.80 feet to a point; thence
- 6. North 2 degrees 7 minutes 24 seconds East a distance of 37.52 feet to a point; thence
- 7. North 0 degrees 51 minutes 38 seconds East a distance of 55.27 feet to a point; thence
- 8. North 12 degrees 36 minutes 45 seconds West a distance of 47.54 feet to a point; thence
- 9. North 37 degrees 7 minutes 20 seconds West a distance of 25.90 feet to a point; thence
- 10. South 80 degrees 15 minutes 39 seconds West a distance of 41.85 feet to a point; thence
- 11. South 87 degrees 2 minutes 4 seconds West a distance of 47.93 feet to a point; thence
- 12. North 46 degrees 24 minutes 4 seconds West a distance of 68.24 feet to a point; thence
- 13. North 55 degrees 29 minutes 5 seconds West a distance of 90.31 feet to a point; thence
- 14. South 89 degrees 12 minutes 7 seconds West a distance of 81.86 feet to a point; thence
- 15. South 89 degrees 53 minutes 6 seconds West a distance of 29.86 feet to a point; thence
- 16. North 15 degrees 20 minutes 34 seconds East a distance of 49.89 feet to a point; thence
- 17. North 55 degrees 3 minutes 30 seconds East a distance of 57.01 feet to a point; thence
- 18. North 32 degrees 2 minutes 2 seconds West a distance of 95.96 feet to a point; thence
- 19. North 31 degrees 20 minutes 37 seconds West a distance of 51.48 feet to a point; thence
- 20. North 53 degrees 49 minutes 7 seconds West a distance of 71.40 feet to a point, said point taken to be in the east line of said East Half of the Southeast Quarter of Section 17, said point being South 2 degrees 49 minutes 29 seconds West a distance of 64.28 feet from a reference iron pin set; thence
- 21. North 34 degrees 20 minutes 57 seconds West a distance of 88.95 feet to a point; thence

- 22. South 87 degrees 19 minutes 8 seconds West a distance of 42.12 feet to a point; thenc
- 23. North 67 degrees 42 minutes 8 seconds West a distance of 81.68 feet to a point; thence
- 24. South 81 degrees 49 minutes 7 seconds West a distance of 104.14 feet to a point; thence
- 25. South 37 degrees 9 minutes 53 seconds West a distance of 57.93 feet to a point; thence
- 26. North 53 degrees 29 minutes 24 seconds West a distance of 60.49 feet to a point; thence
- 27. North 70 degrees 56 minutes 53 seconds West a distance of 63.14 feet to a point; thence
- 28. North 16 degrees 27 minutes 27 seconds East a distance of 94.39 feet to a point; thence
- 29. North 14 degrees 33 minutes 28 seconds West a distance of 27.18 feet to a point; thence
- 30. North 20 degrees 36 minutes 18 seconds West a distance of 45.09 feet to a point; thence
- 31. North 47 degrees 12 minutes 44 seconds East a distance of 43.78 feet to a point; thence
- 32. North 29 degrees 35 minutes 24 seconds East a distance of 43.14 feet to a point; thence
- 33. North 84 degrees 3 minutes 20 seconds West a distance of 71.16 feet to a point; thence
- 34. North 34 degrees 50 minutes 27 seconds West a distance of 79.54 feet to a point; thence
- 35. North 45 degrees 59 minutes 17 seconds West a distance of 98.00 feet to a point; thence
- 36. North 31 degrees 58 minutes 42 seconds West a distance of 47.07 feet to a point; thence
- 37. North 51 degrees 49 minutes 28 seconds West a distance of 24.40 feet to a point; thence
- 38. North 33 degrees 57 minutes 46 seconds West a distance of 16.08 feet to a point, taken to be the southeasterly corner of a tract as conveyed to Peggy Jo Clark and recorded in Official Record Book 505, Page 720;

thence leaving the top of said rock cliff and with a line taken to be the easterly line of said tract as conveyed to Peggy Jo Clark, North 45 degrees 55 minutes 40 seconds East a distance of 352.76 feet to an iron pin set, taken to be in the north line of said East Half of the Southeast Quarter of Section 17, taken to be the northeasterly corner of said tract as conveyed to Peggy Jo Clark, taken to be in the southerly line of said first tract as conveyed to Joseph B. Ellis and Shawna N. Ellis, passing an iron pin set at a distance of 109.83 feet;


thence with a line taken to be the north line of said East Half of the Southeast Quarter of Section 17, taken to be the southerly line of said first tract as conveyed to Joseph B. Ellis and Shawna N. Ellis, South 86 degrees 30 minutes 31 seconds East a distance of 381.08 feet to the **Point of Beginning** and containing 38.496 acres more or less, being 30.931 acres more or less in Section 16, Parcel 08-000283.0000 and being 7.565 acres more or less in Section 17, Parcel 08-000303.0000, passing iron pins set at distances of 83.33 feet and 221.28 feet and passing the centerline of said Dunlap Road at a distance of 201.95 feet and subject to all legal rights-of way, restrictions, reservations, zoning and easements of record.

All iron pins set are 5/8" steel rebar, 30 inches in length with a 1-1/4" diameter blue plastic cap stamped "Kinnison PS 8231".

All Deed Volumes and Official Record Books are referenced to the Hocking County Recorder's Office unless otherwise noted.

Bearings are based upon the South 2 degrees 49 minutes 29 seconds West line (NAD-83, Ohio South) of the east line of the East Half of the Southeast Quarter of Section 17, Falls Township. All other bearings are from angles and distances as measured in the field and tied by GPS to the ODOT CORS stations.

A survey of this property was completed on December 17, 2018 under the supervision of Michael A. Kinnison, Engineer and Surveyor, 218 E. 2nd Street, Wellston, Ohio. Registered Surveyor Number 8231.



APPAGY D. MALTEMATICALLY

Hocking County Engineer's Office

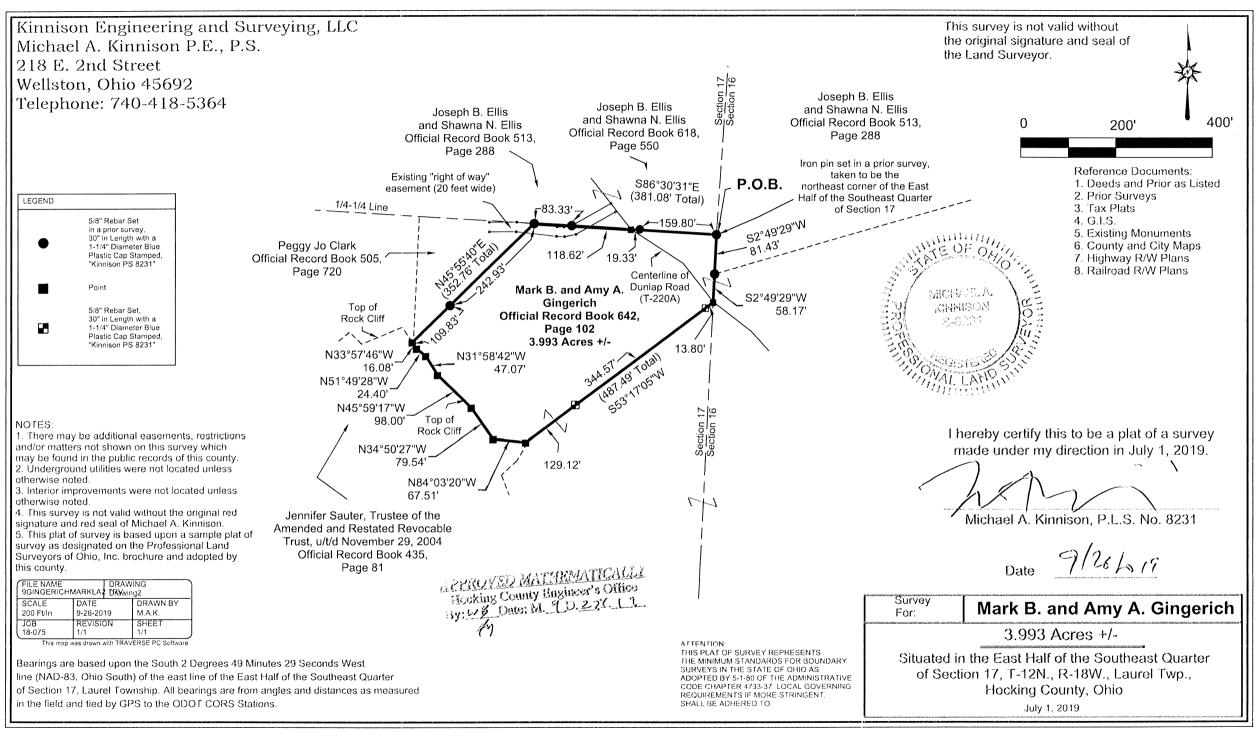
By WB Date: M.12 D.28 Y. 2018

12/28/2018

Michael A. Kinnison, P.L.S. No. 8231

Date

********************* End of Description *****************



Survey for Mark B. and Amy A. Gingerich 3.993 Acres more or less

Situated in the State of Ohio, County of Hocking, Township of Laurel, being in the East Half of the Southeast Quarter of Section 17, Township 12N., Range 18W. and being a part of the original tract as transferred to Mark B. and Amy A. Gingerich and recorded in Official Record Book 642, Page 102 and being bounded and described as follows:

Beginning at an iron pin set in a prior survey, taken to be the northeast corner of said East Half of the Southeast Quarter of Section 17, taken to be the southeasterly corner of a tract as conveyed to Joseph B. Ellis and Shawna N. Ellis and recorded in Official Record Book 618, Page 550, taken to be in the westerly line of a tract as conveyed to Joseph B. Ellis and Shawna N. Ellis and recorded in Official Record Book 513, Page 288 and being the principle **Point of Beginning** of this survey;

thence with a line taken to be the east line of said East Half of the Southeast Quarter of Section 17, taken to be the westerly line of said tract as conveyed to Joseph B. Ellis and Shawna N. Ellis and recorded in Official Record Book 513, Page 288, South 2 degrees 49 minutes 29 seconds West a distance of 81.43 feet to an iron pin set in a prior survey, taken to be in the east line of said East Half of the Southeast Quarter of Section 17, taken to be the southwesterly corner of said tract as conveyed to Joseph B. Ellis and Shawna N. Ellis and recorded in Official Record Book 513, Page 288;

thence continuing with a line taken to be the east line of said East Half of the Southeast Quarter of Section 17, being a division line through said tract that this survey is a part, South 2 degrees 49 minutes 29 seconds West a distance of 58.17 feet to a point in the centerline of Dunlap Road (T-220A), taken to be in the east line of said East Half of the Southeast Quarter of Section 17;

thence leaving said east line of the East Half of the Southeast Quarter of Section 17 and the centerline of said Dunlap Road and continuing with a division line through said tract that this survey is a part, South 53 degrees 17 minutes 05 seconds West a distance of 487.49 feet to a point at the top edge of a rock cliff, taken to be the easterly line of a tract as conveyed to Jennifer Sauter, Trustee of the Amended and Restated Revocable Trust, u/t/d November 29, 2004 and recorded in Official Record Book 435, Page 81, passing iron pins set at distances of 13.80 feet and 358.37 feet;

thence with the top edge of said rock cliff, taken to be the easterly line of said tract as conveyed to Jennifer Sauter, Trustee of the Amended and Restated Revocable Trust, u/t/d November 29, 2004 for the next 6 calls:

- 1. North 84 degrees 3 minutes 20 seconds West a distance of 67.51 feet to a point; thence
- 2. North 34 degrees 50 minutes 27 seconds West a distance of 79.54 feet to a point; thence
- 3. North 45 degrees 59 minutes 17 seconds West a distance of 98.00 feet to a point; thence
- 4. North 31 degrees 58 minutes 42 seconds West a distance of 47.07 feet to a point; thence
- 5. North 51 degrees 49 minutes 28 seconds West a distance of 24.40 feet to a point; thence
- 6. North 33 degrees 57 minutes 46 seconds West a distance of 16.08 feet to a point, taken to be the southeasterly corner of a tract as conveyed to Peggy Jo Clark and recorded in Official Record Book 505, Page 720;

thence leaving the top of said rock cliff and with a line taken to be the easterly line of said tract as conveyed to Peggy Jo Clark, North 45 degrees 55 minutes 40 seconds East a distance of 352.76 feet to an iron pin set in a prior survey, taken to be in the north line of said East Half of the Southeast Quarter of Section 17, taken to be the northeasterly corner of said tract as conveyed to Peggy Jo Clark, taken to be in the southerly line of a tract as conveyed to Joseph B. Ellis and Shawna N. Ellis and recorded in Official Record Book 513, Page 288, passing an iron pin set in a prior survey at a distance of 109.83 feet;

thence with a line taken to be the north line of said East Half of the Southeast Quarter of Section 17, taken to be the southerly line of said tract as conveyed to Joseph B. Ellis and Shawna N. Ellis and recorded in Official Record Book 513, Page 288 and continuing with a line taken to be the southerly line of said tract as conveyed to Joseph B. Ellis and Shawna N. Ellis and recorded in Official Record Book 618, Page 550, South 86 degrees 30 minutes 31 seconds East a distance of 381.08 feet to the **Point of Beginning** and containing 3.993 acres more or less, passing an iron pins set in a prior survey at distances of 83.33 feet and 221.28 feet and passing the centerline of said Dunlap Road at a distance of 201.95 feet and subject to all legal rights-of way, restrictions, reservations, zoning and easements of record.

All iron pins set are 5/8" steel rebar, 30 inches in length with a 1-1/4" diameter blue plastic cap stamped "Kinnison PS 8231".

All Deed Volumes and Official Record Books are referenced to the Hocking County Recorder's Office unless otherwise noted.

Bearings are based upon the South 2 degrees 49 minutes 29 seconds West line (NAD-83, Ohio South) of the east line of the East Half of the Southeast Quarter of Section 17, Laural Township. All other bearings are from angles and distances as measured in the field and tied by GPS to the ODOT CORS stations.


A survey of this property was completed on July 1, 2019 under the supervision of Michael A. Kinnison, Engineer and Surveyor, 218 E. 2nd Street, Wellston, Ohio. Registered Surveyor Number 8231.

12PROVED MATHEMATICALLY Hopking County Engineer's Office Ty 1 Date: M. C.D. 2271.9

MICHAELA MIC

Michael A. Kinnison, P.L.S. No. 8231

Date



1. There may be additional easements, restrictions. and/or matters not shown on this survey which may be found in the public records of this county.

30" in Length with a

1-1/4" Diameter Blue Plastic Cap Stamped,

"Kinnison PS 8231"

- 2. Underground utilities were not located unless otherwise noted.
- 3. Interior improvements were not located unless otherwise noted.
- 4. This survey is not valid without the original red signature and red seal of Michael A. Kinnison
- 5. This plat of survey is based upon a sample plat of survey as designated on the Professional Land Surveyors of Ohio, Inc. brochure and adopted by this county.

DRAWN BY

MAK

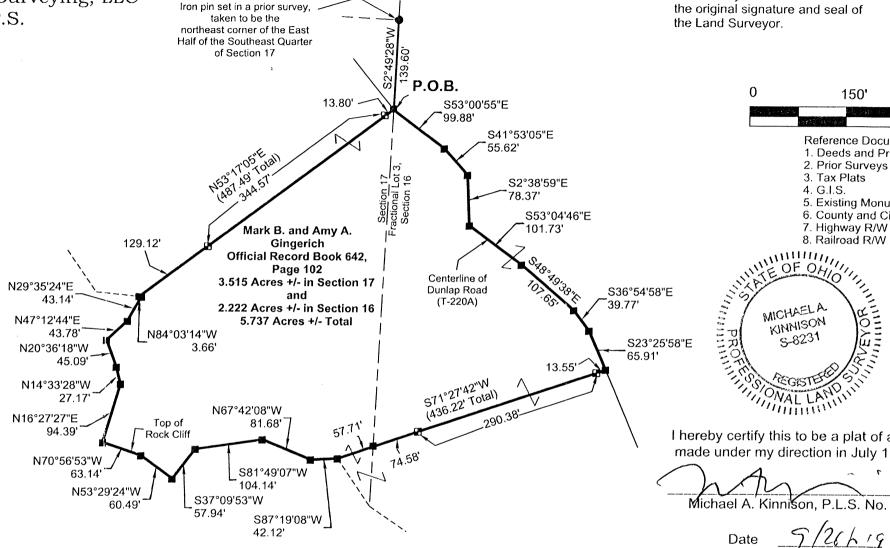
FILE NAME DRAWING
12GINGERICHMARKLID. TRAWING2

DATE

9-26-2019

REVISION

This map was drawn with TRAVERSE PC Software



Jennifer Sauter, Trustee of the THIS PLAT OF SURVEY REPRESENTS THE MINIMUM STANDARDS FOR BOUNDARY SURVEYS IN THE STATE OF OHIO AS ADOPTED BY 5-1-80 OF THE ADMINISTRATIVE CODE CHAPTER 4733-37. LOCAL GOVERNING Official Record Book 435, REQUIREMENTS IF MORE STRINGENT, SHALL BE ADHERED TO.

Bearings are based upon the South 2 Degrees 49 Minutes 29 Seconds West line (NAD-83. Ohio South) of the west line of Fractional Lot 3 of Section 16. Laurel Township. All bearings are from angles and distances as measured in the field and tied by GPS to the ODOT CORS Stations.

Amended and Restated Revocable Trust, u/t/d November 29, 2004 APPROYED MATHEMATICALLY
Hocking County Engineer's Office
By: YB Date: M. Q.D.21.Y./ 3 Page 81

Date $\frac{9}{26}$ Survey Mark B. and Amy A. Gingerich For: 5.737 Acres +/-

WAL LAN

I hereby certify this to be a plat of a survey

made under my direction in July 1, 2019.

Michael A. Kinnison, P.L.S. No. 8231

This survey is not valid without

the Land Surveyor.

the original signature and seal of

300'

150'

2. Prior Surveys

3. Tax Plats

4. G.I.S.

Reference Documents:

5. Existing Monuments

8. Railroad R/W Plans

6. County and City Maps 7. Highway R/W Plans

1. Deeds and Prior as Listed

Situated in the East Half of the Southeast Quarter of Section 17 and in Fractional Lot 3 of Section 16, T-12N... R-18W., Laurel Twp., Hocking County, Ohio July 1, 2019

SCALE

18-075

150 Ft/In

Survey for Mark B. and Amy A. Gingerich 5.737 Acres more or less

Situated in the State of Ohio, County of Hocking, Township of Laurel, being in the East Half of the Southeast Quarter of Section 17 and being in Fractional Lot 3 of Section 16, Township 12N., Range 18W. and being a part of the original tracts as transferred to Mark B. and Amy A. Gingerich and recorded in Official Record Book 642, Page 102 and being bounded and described as follows:

Beginning at an iron pin set in a prior survey, taken to be the northeast corner of said East Half of the Southeast Quarter of Section 17;

thence with a line taken to be the east line of said East Half of the Southeast Quarter of Section 17, South 2 degrees 49 minutes 28 seconds West a distance of 139.60 feet to a point in the centerline of Dunlap Road (T-220A) and being the principle **Point of Beginning** of this survey;

thence leaving the east line of said East Half of the Southeast Quarter of Section 17 and with the centerline of said Dunlap Road, being a division line through said tracts that this survey is a part for the next 7 calls:

- 1. South 53 degrees 0 minutes 55 seconds East a distance of 99.88 feet to a point; thence
- 2. South 41 degrees 53 minutes 5 seconds East a distance of 55.62 feet to a point; thence
- 3. South 2 degrees 38 minutes 59 seconds East a distance of 78.37 feet to a point; thence
- 4. South 53 degrees 4 minutes 46 seconds East a distance of 101.73 feet to a point; thence
- 5. South 48 degrees 49 minutes 38 seconds East a distance of 107.65 feet to a point; thence
- 6. South 36 degrees 54 minutes 58 seconds East a distance of 39.77 feet to a point; thence
- 7. South 23 degrees 25 minutes 58 seconds East a distance of 65.91 feet to a point;

thence leaving the centerline of said Dunlap Road and with a division line through said tracts that this survey is a part, South 71 degrees 27 minutes 42 seconds West a distance of 436.22 feet to a point at the top edge of a rock cliff, taken to be in the easterly line of a tract as conveyed to Jennifer Sauter, Trustee of the Amended and Restated Revocable Trust, u/t/d November 29, 2004 and recorded in Official Record Book 435, Page 81, passing iron pins set at distances of 13.55 feet and 303.93 feet and passing a point in the east line of said East Half of the Southeast Quarter of Section 17 at a distance of 378.51 feet;

thence with the top of said rock cliff, taken to be the easterly line of said tract as conveyed to Jennifer Sauter, Trustee of the Amended and Restated Revocable Trust, u/t/d November 29, 2004 for the next 12 calls:

- 1. South 87 degrees 19 minutes 8 seconds West a distance of 42.12 feet to a point; thence
- 2. North 67 degrees 42 minutes 8 seconds West a distance of 81.68 feet to a point; thence
- 3. South 81 degrees 49 minutes 7 seconds West a distance of 104.14 feet to a point; thence
- 4. South 37 degrees 9 minutes 53 seconds West a distance of 57.94 feet to a point; thence

- 5. North 53 degrees 29 minutes 24 seconds West a distance of 60.49 feet to a point; thence
- 6. North 70 degrees 56 minutes 53 seconds West a distance of 63.14 feet to a point; thence
- 7. North 16 degrees 27 minutes 27 seconds East a distance of 94.39 feet to a point; thence
- 8. North 14 degrees 33 minutes 28 seconds West a distance of 27.17 feet to a point; thence
- 9. North 20 degrees 36 minutes 18 seconds West a distance of 45.09 feet to a point; thence
- 10. North 47 degrees 12 minutes 44 seconds East a distance of 43.78 feet to a point; thence
- 11. North 29 degrees 35 minutes 24 seconds East a distance of 43.14 feet to a point; thence
- 12. North 84 degrees 3 minutes 14 seconds West a distance of 3.66 feet to a point;

thence with a division line through said tracts that this survey is a part, North 53 degrees 17 minutes 5 seconds East a distance of 487.49 feet to the **Point of Beginning** and containing 5.737 acres more or less, being 3.515 acres more or less in Section 17 and being 2.222 acres more or less in Section 16, passing iron pins set at distances of 129.12 feet and 473.69 feet and subject to all legal rights-of way, restrictions, reservations, zoning and easements of record.

All iron pins set are 5/8" steel rebar, 30 inches in length with a 1-1/4" diameter blue plastic cap stamped "Kinnison PS 8231".

All Deed Volumes and Official Record Books are referenced to the Hocking County Recorder's Office unless otherwise noted.

Bearings are based upon the South 2 degrees 49 minutes 29 seconds West line (NAD-83, Ohio South) of the west line of Fractional Lot 3 of Section 16, Laurel Township. All other bearings are from angles and distances as measured in the field and tied by GPS to the ODOT CORS stations.

A survey of this property was completed on July 1, 2019 under the supervision of Michael A. Kinnison, Engineer and Surveyor, 218 E. 2nd Street, Wellston, Ohio. Registered Surveyor Number 8231.

APPROVED MATHEMATICALLY
Hocking County Engineer's Office
By: LUP Date: M. 1 D. 27X.19

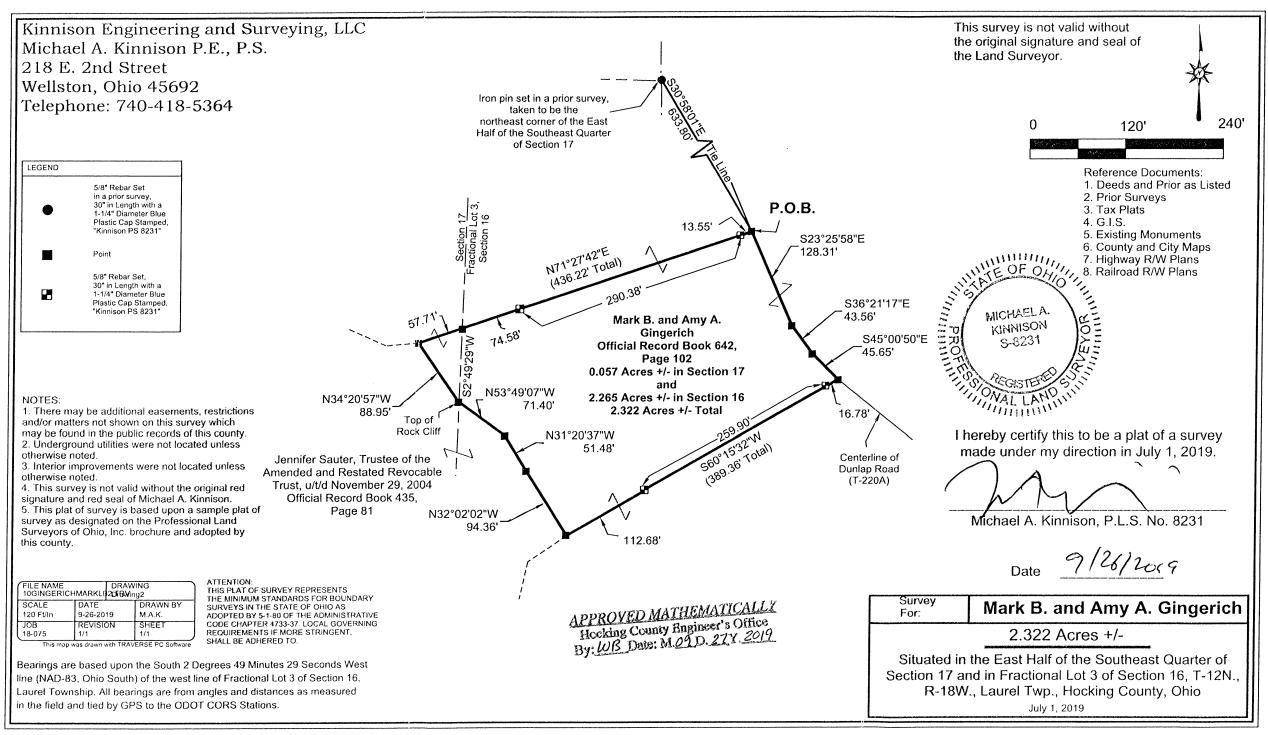
MICHAELA.
KINNISON
S-8231

ONAL LAND

Michael A. Kinnison, P.L.S. No. 8231

9/26ho19

************************** End of Description ********************



Survey for Mark B. and Amy A. Gingerich 2.322 Acres more or less

Situated in the State of Ohio, County of Hocking, Township of Laurel, being in the East Half of the Southeast Quarter of Section 17 and being in Fractional Lot 3 of Section 16, Township 12N., Range 18W. and being a part of the original tracts as transferred to Mark B. and Amy A. Gingerich and recorded in Official Record Book 642, Page 102 and being bounded and described as follows:

Beginning at an iron pin set in a prior survey, taken to be the northeast corner of said East Half of the Southeast Quarter of Section 17;

thence, South 30 degrees 58 minutes 1 seconds East a distance of 633.80 feet to a point in the centerline of Dunlap Road (T-220A) and being the principle **Point of Beginning** of this survey;

thence with the centerline of said Dunlap Road, being a division line through said tracts that this survey is a part for the next 3 calls:

- 1. South 23 degrees 25 minutes 58 seconds East a distance of 128.31 feet to a point; thence
- 2. South 36 degrees 21 minutes 17 seconds East a distance of 43.56 feet to a point; thence
- 3. South 45 degrees 0 minutes 50 seconds East a distance of 45.65 feet to a point;

thence leaving the centerline of said Dunlap Road and with a division line through said tracts that this survey is a part, South 60 degrees 15 minutes 32 seconds West a distance of 389.36 feet to a point at the top edge of a rock cliff, taken to be in the easterly line of a tract as conveyed to Jennifer Sauter, Trustee of the Amended and Restated Revocable Trust, u/t/d November 29, 2004 and recorded in Official Record Book 435, Page 81, passing iron pins set at distances of 16.78 feet and 276.68 feet;

thence with the top of said rock cliff, taken to be the easterly line of said tract as conveyed to Jennifer Sauter, Trustee of the Amended and Restated Revocable Trust, u/t/d November 29, 2004 for the next 4 calls:

- 1. North 32 degrees 2 minutes 2 seconds West a distance of 94.36 feet to a point; thence
- 2. North 31 degrees 20 minutes 37 seconds West a distance of 51.48 feet to a point; thence
- 3. North 53 degrees 49 minutes 7 seconds West a distance of 71.40 feet to a point, said point taken to be in the east line of said East Half of the Southeast Quarter of Section 17; thence
- 4. North 34 degrees 20 minutes 57 seconds West a distance of 88.95 feet to a point;

thence with a division line through said tracts that this survey is a part, North 71 degrees 27 minutes 42 seconds East a distance of 436.22 feet to the **Point of Beginning** and containing 2.322 acres more or less, being 0.057 acres more or less in Section 17 and being 2.265 acres more or less in Section 16, passing iron pins set at distances of 132.29 feet and 422.67 feet and passing a point in the east line of said East Half of the Southeast Quarter of Section 17 at a distance of 57.71 feet and subject to all legal rights-of way, restrictions, reservations, zoning and easements of record.

All iron pins set are 5/8" steel rebar, 30 inches in length with a 1-1/4" diameter blue plastic cap

stamped "Kinnison PS 8231".

All Deed Volumes and Official Record Books are referenced to the Hocking County Recorder's Office unless otherwise noted.

Bearings are based upon the South 2 degrees 49 minutes 29 seconds West line (NAD-83, Ohio South) of the west line of Fractional Lot 3 of Section 16, Laurel Township. All other bearings are from angles and distances as measured in the field and tied by GPS to the ODOT CORS stations.

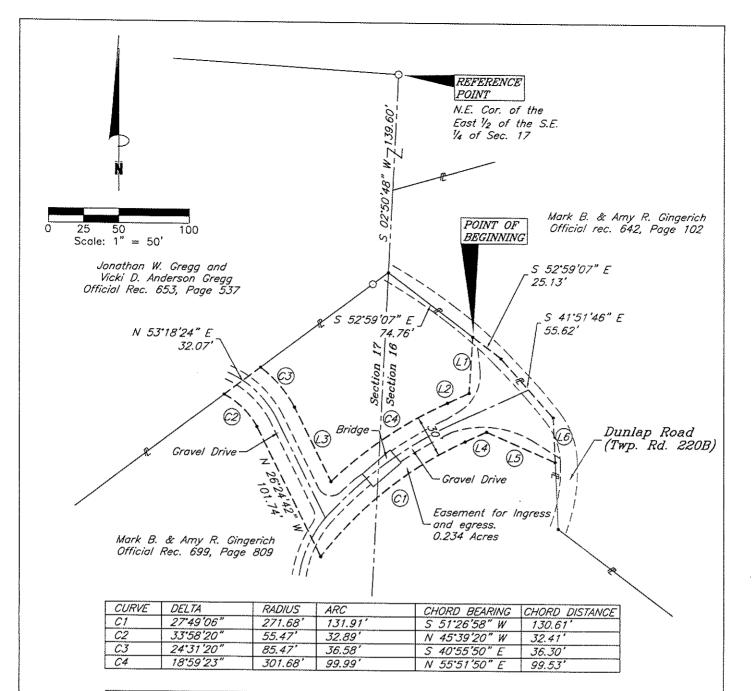
A survey of this property was completed on July 1, 2019 under the supervision of Michael A. Kinnison, Engineer and Surveyor, 218 E. 2nd Street, Wellston, Ohio. Registered Surveyor Number 8231.

APPROVED MATHEMATICALLY
Hocking County Engineer's Office
By: WB Date: M.09 D.27Y.2019



Michael A. Kinnison, P.L.S. No. 8231

Date



LINE	BEARING	DISTANCE
L1	N 03°32'36" E	39.72'
L2	N 65°21'31" E	16.79'
L3	S 26°25'06" E	<i>58.26</i> '
L4	S 65°21'31" W	16.69'
L5	N 66°35'13" W	53.04
L6	S 02*37'40" E	31.51'

* ree Notes on Attached. Recorded with A Bridge Construction Agreement OR 728-819

Filed Hocking County Auditor's Office

Frank Nelson

June 16. 2022

5/8" iron pin found with plastic ID cap inscribed "Kinnison PS 8231"

Point

0

I hereby certify that this plat was prepared from an actual field survey of the premises in <u>January</u> of 20<u>22</u> and from existing public records and that said plat correctly shows the limits of the parcel to be conveyed.

This certification was made by me on this <u>26th</u> day of <u>January</u>, 20<u>22</u>.

Jerry L. Cassell

Ohio Professional Surveyor No. 6378

NOTE: The bearing system for this plat is based on evidence found on the West line of Section 16 and bears \$ 02° 50' 48" W

LEGEND

JE DE STATE OF STATE AL SUM

PLAT Situated in the State of Ohio, County of Situated in the State of Unio, County of Hocking, Township of Laurel an being part of a parcel of land conveyed to Mark B. Eand Amy R. Gingerich in Official Rec. 699, Page 809 and located in The East 1/2 of the S.E. 1/4 of Sec. 17 and in Fractional Lot 3 of Section 16, Township 12, Range 18.

OF

SURVEY

Gingerich

Gingerich DATE

Gingerich PROJ. NO.: Gingerich



4315 PROFESSIONAL PKWY GROVEPORT, OH 43125 (614)567-6144

TRACT NAME: DESCRIPTION:

DISTANCE UNITS: Feet

POINT OF BEGINNING: N=-132.82460', E=121.91398'

		, and the second			
TYPE	DIRECTION	DISTANCE	NORTHING	EASTING	DESC
LINE LINE LINE LINE	S 52°59'07" E S 41°51'46" E S 02°37'40" E N 66°35'13" W S 65°21'31" W	55.62' 31.51' 53.04'	-147.95337' -189.37610' -220.85296' -199.77715' -206.73583'	141.97980' 179.09775' 180.54239' 131.86949' 116.69936'	
CURVE	Radial Radial O Chord Beari Center Northi	gle: 27°49'06" In: S 24°38'29" ut: N 52°27'35" ng: S 51°26'58" ng: -453.67534' ng: -288.13556'	W Cho: Cente:	Radius: 271.0 rc length: 131.9 Tangent: 67.28 rd length: 130.6 r Easting: 229.9 g Easting: 14.55	1'' 1'' 7294'
LINE	* N 26°24'42" W	/ 101.74'/	-197.01505'	-30.70472	
CURVE	Radial Radial O Chord Beari Center Northi	gle: 33°58'20" / In: S 61°19'50" ut: N 27°21'30" ng: N 45°39'20" ng: -223.62710' ng: -174.36143'	E W ^ Chor Center	Radius: 55.4° rc length: 32.89 Tangent: 16.94 rd length: 32.41 r Easting: -79.3° g Easting: -53.88	7421'
LINE	N 53°18'24" E	32.07'	-155.19858'	-28.16758'	
CURVE	Radial Radial O Chord Beari Center Northi	gle: 24°31'20" - In: S 36°48'30" i ut: N 61°19'50" i ng: S 40°55'50" i ng: -223.62965' ng: -182.62493'	E Choi Centei	Radius: 85.47 cc length: 36.58 Tangent: 18.57 cd length: 36.30 c Easting: -79.37 g Easting: -4.384	7608'
LINE	💃 S 26°25'06" E	58.26'	-234.80081'	21.53663	
CURVE	Radial Radial O Chord Beari Center Northi	gle: 18°59'23" / In: S 43°37'52" ut: N 24°38'29" ng: N 55°51'50" ng: -453.15648' ng: -178.94862'	E Ai W E / Choi Centei	Radius: 301.6 cc length: 99.99 Tangent: 50.46 cd length: 99.53 c Easting: 229.69 g Easting: 103.93	9912'
LINE	N 65°21'31" E N 03°32'36" E		-171.94823' -132.30417'	119.17910' 121.63393'	

Area: 10,281 Sq. Feet, 0.236 Acres (Un-balanced)

Perimeter: 731.93'

Closing line: S 28°17'05" E, 0.59'

Error in closure 1:1238

Poor Closgre

* Not Parallel?

And Gurves Are Not Tangent?

BEING A PART OF THE NORTHWEST QUARTER OF THE SOUTHWEST QUARTER OF SECTION 17, T-12N, R-18W, AND A PART OF THE EAST HALF OF THE SOUTHEAST QUARTER OF SECTION 18, T-12N, R-18W, CONGRESS LANDS EAST OF THE SCIOTO RIVER, LAUREL TOWNSHIP, HOCKING COUNTY, STATE OF OHIO. Note: Bearings derived from monuments found on the north line of the East Half of the Southeast Quarter of Section 18, T-12N, R-18W as running S 84°34'58" E. 100 100 50 Alex & Lacey Picazo OR 720-225 Alex & Lacey Picazo 6.00 ac OR 720-225 S 84°34'58" E E 1/2 Se 1/4 Sec.18, T-12N, R18W 80.0 ac 263.45' S 84°34'58" E N 12°36'51" W 142.59° Point of Beginning Nw 1/4 Sw 1/4 Sec.17 Northeast corner of T-12N, R-18W 1233.71 East half of the Southeast Northwest corner Northwest Quarter Quarter Section 18 Morris & Elaine Barnes Southwest Quarter T-12N R-18W 8 Section 17, T-12N R-18W **LEGEND** 5/8" iron pin w/ 1 1/4" plastic ID cap stamped "CTS-6844" set 1/2" iron pin w 1' plastic ID cap stamped "MPB-6803" existing 1" iron pipe existing S 85°09'45" E 3/4" iron pipe existing 104.69 1/2" iron pin existing Pete A. Cox 8" wooden post existing Northwest Quarter Southwest Quarter Section 17 F-12N, OR 623-14 □ 5" X 7" sandstone w/ X existing 5.550 acres+/- total East Half Southeast Quarter Section 18 T-12N, ⊕ 5/8" iron pin existing point Pete A. Cox OR 623-14 29.18 ac boundary line N 80°55'28" E Timothy N. & Norma J. Bigham, Trustees OR 526-575 centerline 145.00' total right of way line 132.94 adjacent / political subdivision line N 10°29'33" Toad Run RECEIVED 공 5 JUN 13 2024 20.00 HOCKING COUNTY ENGINEERS OFFICE 104.39° N 89°25'41" W 262.42' total N 78°01'29" W 易 Pete A. Cox Pete A. Cox OR 623-14 OR 623-14 Rd. 85 0.4860 ac 29.18 ac Note: 60' R/W per Hocking County Commissioners Resolution of April, 6, 2001. **RECEIVED** June 13, 2024 REFERENCES Hocking County Tax Plat Office website **Hocking County** Current tax plats **Auditor's Office** 1880 Plat Books: Levi Davis surveys Plat Book "A" pages 8 and 371 Previous surveys: CHARLES THOM Laurel Section 17, 39.9925 ac. Berry, 6/26/87 Laurel Section 18, 3.619 ac, Watkins, 1968 SMITH one acre, Hinton, 1/6/68 S-8844 King County Engineer's Office 0.4860 ac. Shaw, 2/12/88 Deeds: as noted on plat Note: No obvious signs of occupation REGISTE All monuments found in good condition. SSIONA Surveyed and platted by C.Thomas Smith Plat prepared from an actual survey made on the 18th day of May, Ohio Professional Surveyor No 6844 2024 by, P.O. Box 1152, Logan, Ohio 43138 740-216-4170 No. 6844 C. Thomas Smith Ohio Professional Surveyor ctssurveying@gmail.com

RECEIVED June 13, 2024 **Hocking County** Auditor's Office

Description of a 5.550 Acre survey for Pete A. Cox

Being a part of a tracts of land transferred to Pete A. Cox as recorded in Official Records Volume 623 at page 14, Hocking County Recorder's Office, Hocking County, Ohio, also being a part of the East Half of the Southeast Quarter of Section 18 and a part of the Northwest Quarter of the Southwest Quarter of Section 17, Township-12 N, Range-18 W, Congress Lands East of the Scioto River, Laurel Township, Hocking County, State of Ohio and more particularly described as follows;

Beginning at a 5" x 7" sandstone with an "X" being the northeast corner of the East Half of the Southeast Quarter of Section 18, Township-12N, Range-18W;

Thence along the north line of the Northwest Quarter of the Southwest Quarter of Section 17, T-12N, R-18W and being the south line of an 80.0 acre tract transferred to Alex and Lacey Picazo as recorded in Official Records Volume 720 at page 225, South84° 34′ 58"East, a distance of 142.59 feet to a 5/8" iron pin set;

Thence leaving said north line and thru the lands of the grantor the following three courses;

- South08° 11' 12"West, a distance of 680.10 feet to a 5/8" iron pin set;
- 2. North78° 01' 29"West, a distance of 104.39 feet to a 5/8" iron pin set being the northeast corner of a 0.4860 acre tract as recorded in Official Records Volume 623 at page 14;
- 3. Continuing along the north line of said 0.4860 acre tract, North 89° 25' 41"West, passing thru a 5/8" iron pin set at a distance of 242.42 feet and going a total distance of 262.42 feet to a point in the reported centerline of Township Road 227, Toad Run Road, a 60 foot right of way and being the northwest corner of said 0.4860 acre tract;

Thence leaving said north line and along Township Road 227 and the east line of a 163.2448 acre tract transferred to Timothy N. and Norma J. Bigham, Trustees as recorded in Official Records Volume 526 at page 575, North10° 29' 33"West, a distance of 157.93 feet to a point being the southwest corner of a 1.00 acre tract transferred to Mendy and Robert Mata as recorded in Official Records Volume 286 at page 804;

Thence leaving said Township Road 227 and along the boundary of said 1.00 acre tract the following two courses;

North80° 55' 28"East, passing thru an existing 1" iron pipe at a distance of 12.06 feet and going 1. a total distance of 145.00 feet to an existing 1" iron pipe;

North22° 54' 47"West, a distance of 249.46 feet to an existing 8" wooden post from which a 5/8" iron pin set bears North25°24'19" East a distance of 2.00 feet, said post being a point on the boundary of a 2.00 acre tract transferred to Morris and Elaine Barnes as recorded in Deed Book 220 at page 385;

Thence leaving said 1.00 acre tract and along the boundary of said 2.00 acre tract the following two courses;

- South85° 09' 45"East, a distance of 104.69 feet to an existing 34" iron pipe; 1.
- North12° 36′ 51″West, a distance of 295.24 feet to an existing $\mbox{\%}$ " iron pipe being the northeast corner of said 2.00 acre tract;

Thence leaving said 2.00 acre tract and along the north line of the East Half of the Southeast Quarter and being the south line of a 6.00 acre tract transferred to Alex and Lacey Picazo as recorded in Official Records Volume 720 at page 225, South84° 34' 58"East, a distance of 263.45 feet to the point of beginning containing 1.905 acres more or less in said Section 17 and 3.645 acres more or less in said Section 18 for a total of 5.550 Acres, more or less subject to all legal easements and rights of way.

Bearings derived from monuments found on the north line of the East Half of the Southeast Quarter of Section 18, T-12N, R-18W as running South84°34'58" East.

All existing 5/8" iron pins found are in good condition and all have a 1 1/4" plastic ID cap stamped " M.P.B. S-6803"

All iron pins set are 5/8"X30" rebar with a 1 1/4" plastic ID cap stamped "CTS-6844".

The above description was prepared from an actual survey made on the 18th day of May, 2024, by C. Thomas Smith, Ohio Professional Surveyor, No. 6844.

CHARLES THOMA

SMITH

SIONP

RECEIVED

JUN 13 2024

HOCKING COUNTY ENGINEERS OFFICE

Ohio Professional Surveyor No. 6844

APPROVED MATHEMATICALLY County Engineer's Office Date: M. CO. 13 Y. 2024