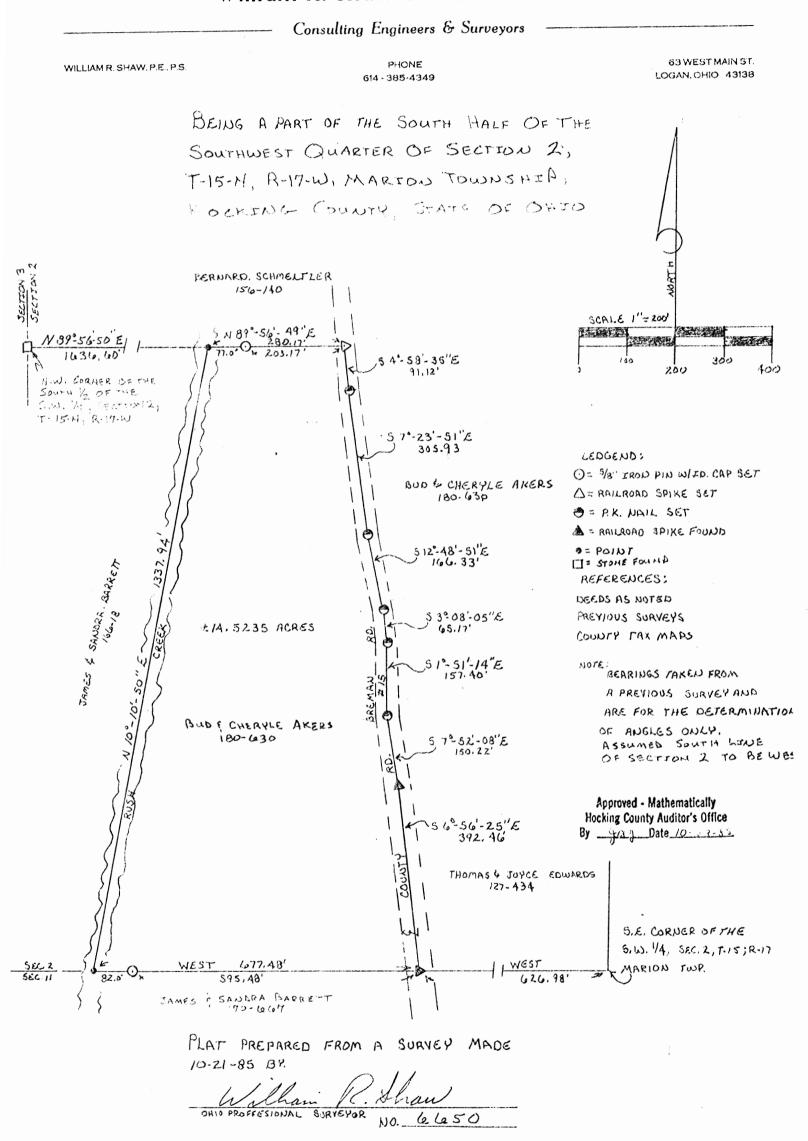
MARION Z. 14.5235AL.



William R. Shaw & Associates, Inc.

William R. Shaw & Associates, Inc.

Consulting Engineers & Surveyors

WILLIAM R. SHAW, P.E., P.S.

PHONE 614 - 385-4349

63 WEST MAIN ST. LOGAN, OHIO 43138

Description of Survey for Bud Akers

Being a part of the tract of land last transferred to Bud J. Akers, III and Cheryle L. Akers as recorded in Deed Book 180 at page 630, Hocking County Recorder's Office, said tract being a part of the south half of the southwest quarter of Section 2, T15N, R17W, Marion Township, Hocking County, State of Ohio, and being more particularly described as follows:

Beginning at a point in the centerline of Rush Creek on the north line of the south half of the southwest quarter of Section 2, T15N, R17W, from which a stone found at the northwest corner of the south half of the southwest quarter of said section bears Southw89° 56' 47^{**} West a distance of 1636.60 feet;

Thence with the north line of the south half of said quarter section, North 89° 56' 50" East, passing a 5/8" iron pin with I.D. cap set at 77.00 feet, going a total distance of 280.17 feet to a railroad spike set in the centerline of County Road No. 15;

Thence with the centerline of said road, the following seven courses:

(1) South 4° 58' 35" East a distance of 91.12 feet to a PK nail set,
(2) South 7° 23' 51" East a distance of 305.9.3 feet to a PK nail set,

(3) South 12° 48' 51" East a distance of 166.33 feet to a PK nail set,

(4) South 3° 08' 05" East a distance of 65.17 feet to a PK nail set,

(5) South 1° 51' 14" East a distance of 157.40 feet to a PK nail set,

(6) South 7° 52' 08" East a distance of 150.22 feet to a railroad spike found, and

(7) South 6° 56' 25" East a distance of 392.46 feet to a railroad spike found on the south line of Section 2, the southeast corner of the

southwest quarter of said section bears East a distance of 626.98 feet; Thence leaving the centerline of said county road, and with the section line, West, passing a 5/8" iron pin with I.D. cap set at 595.48 feet, going a total distance of 677.48 feet to a point in the centerline of Rush Creek;

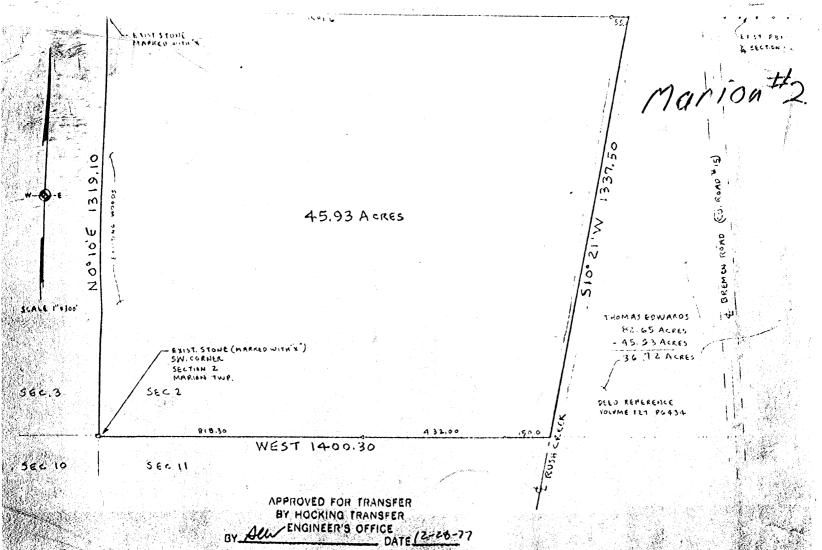
Thence leaving the section line and with the centerline of Rush Creek, North 10° 10' 50" East a distance of 1337.94 feet to the place of beginning, containing 14.5235 acres, more or less, subject to the right of way of County Road No. 15 and all easements of record.

The bearings used were derived from a previous survey, assuming the south line of Section 2 to be East - West.

The above description was prepared from a survey made on October 21, 1985, by William R. Shaw, Ohio Professional Surveyor No. 6650.

Approved - Mathematically Hocking County Auditor's Office By $\Omega = 0$ Date 2 - 23 - 85

William R Shaw



Description:

Situated in the Township of Marion, County of Hocking, State of Ohio, and being a part of the South Half of the Southwest Quarter of said Section 2, Township 15, Range 17, and bounded and described as follows:

Beginning at a stone at the Southwest Corner of said Section 2; thence with section line North 0°10' East 1319.10 feet to a stone on quarter section line; thence with quarter section line South 89°53' East 1636.60 feet to a point in the center of Rush Creek (passing an iron pipe at 1581.60 feet); thence with said Rush Creek South 10°21' West 1337.50 feet to a point in the center of said Rush Creek and on section line; thence leaving said creek and with section line West 1400.30 feet (passing iron pipes at 150.00 feet and at 582.00 feet) to the place of beginning containing 45.93 acres and subject to all legal rights-of-way and easements of previous record.

> 0 F F

GEORGE

Α.

BEITER

5348

1

 \mathcal{O}

I do hereby certify that the plat shown hereon is correct as surveyed by me.

DATED : December 22, 1977

SIGNED:

Dange G Berter George A. Beiter Registered Surveyor #5348 Lancaster, Ohio

and the second of the state of the second of

PLAT OF SURVEY for Mr. James Barrett Mr. & Mrs. Thomas Edwards, Landowners In Section 2 Marion Twp. Hocking County, Ohio

a line in

	PION Z
PROFESSIONAL LAND SURVEYORS PLAT OF SURVEY MA PART OF THE NORTHWEST	GEORGE
TISN, RITW	SEYMOUR S-6044
MARION TOWNSHIP	G ISTER
HOCKING COUNTY	
SF P.O. Box 624 830 W. Hunter St. (740) 385-4349 Logan, Ohio 43138 01410 1.577Ac-	3-10-01 DRAIWN BY:
FOR	G.F.S.
JEFF KESSLER	MOZOII
/"=100' 0 50 100 N 88° 36'15'E T N72°04'07'E 03.16' 153.16'	A A A A A A A A A A A A A A A A A A A
N 59° 37'58"E - FU. 78' N 88° 36'15"E N12 153.16 215.47'	
1.577 ACRES 1.577	
B B S S S S S S S S S S S S S S S S S S	
	LUAM H, KESSLER, et. QL
	8-43,183-496
5,55, PATRICK KESSLER , P.O.B. 118-24 , 55, 55, 118-24	
A Superior	
	SED ON MONUMENTS TE TRACT AS
	DEED BOOK 118 DARE FOR THE
• DETERMINIAT	ION OF ANGLES ONLY
REFERENCES	
DEEDS AS NOTED AV TAX PLATS PREVIOUS SURJEYS	
N56°30'18"W	
40.00'	
A = 578' IPIN W/PLASTIC I. D. CAP STAMP	ED "SEYMOUR \$ A550C" SET
E = GOD SPIKE FOUND	
$ \begin{array}{c} \nabla \\ \nabla $	
5. W. CORNER N.W. Y. SEC. 2	TIONAL APPROVAL/ FER Not to be used as
$(BY DEED)$ (2°) $\Delta - mag with 32^{\circ}$ separation of the sep	ite building-site or rred as an independent
Hocking County Engineer's Office parcel Plannin	in the future without og Commission and/or
(BY DEED) THE DAIE J.S.OT HEAlth	Department approval
I HEREBY CERTIFY THAT THIS PLAT WAS PREPARED FROM AN ACTUAL FIELD SURVEY OF MARCH OF 2001 AND FROM EXISTING PUBLIC RECORDS AND THAT SAID PLAT CORILIMITS OF THE PARCEL TO BE CONVEYED.	THE PREMISES IN RECTLY SHOWS THE
THIS CERTIFICATION WAS MADE BY ME ON THIS 12 DAY OF MARCH	_, 2001.
Leorge F. Sugmon	
GEORGE F. SEYMOUR OHIO PROFESSIONAL SURVEYOR NO. 6044	
©2001 SEYMOUR & ASSOCIATES	

EXHIBIT "A"

Being a part of the tract of land that is now or formerly in the name of William H. Kessler, et al, as recorded in Deed Book 138 at page 43 and Deed Book 183 at page 496, Hocking County Recorder's Office, said tract being part of the Northwest quarter of Section 2, T-15-N, R-17-W, Marion Township, Hocking County, State of Ohio, and being more particularly described as follows:

Beginning for reference at the Southwest corner of the Northwest quarter of Section 2, T15N, R17W;

Thence, by the Deed as recorded in Deed Book 118 at page 24, North 86 degrees 45 minutes 00 seconds East a distance of 693.57 feet to a point;

Thence, by the Deed as recorded in Deed Book 118 at page 24, North 23 degrees 15 minutes 00 seconds East a distance of 590.07 feet to a 60d spike found in the center of County Road 15 and the most Southerly corner of the tract as recorded in Deed Book 118 at page 24;

Thence, by the Deed as recorded in Deed Book 118 at page 24, and by actual survey, North 32 degrees 03 minutes 00 seconds East a distance of 387.75 feet to a point in the center of County Road 15 and the principle place of beginning of the tract herein described;

Thence leaving the center of County Road 15, and along the Northeasterly line of the tract, as recorded in Deed Book 118 at page 24, North 57 degrees 57 minutes 00 seconds West, passing through a $5/8" \times 30"$ iron pin with a plastic identification cap set at 40.00 feet, going a total distance of 387.50 feet to a $5/8" \times 30"$ iron pin with a plastic identification cap set on the most Northerly corner of the tract, as recorded in Deed Book 118 at page 24;

Thence with a new line through the grantor's land, the following five courses:

- 1. North 59 degrees 37 minutes 58 seconds East a distance of 54.78 feet to a 5/8" X 30" iron pin with a plastic identification cap set;
- 2. North 88 degrees 36 minutes 15 seconds East a distance of 215.47 feet to a 5/8" X 30" iron pin with a plastic identification cap set;
- 3. North 72 degrees 04 minutes 07 seconds East a distance of 153.16 feet to a 5/8" X 30" iron pin with a plastic identification cap set;
- 4. South 54 degrees 49 minutes 30 seconds East a distance of 103.77 feet to MAG nail set in the center of County Road 15, and;
- 5. South 36 degrees 06 minutes 07 seconds West a distance of 279.64 feet to the principle place of beginning containing 1.577 acres, more or less, and subject to the right-of-way of County Road 15 and all easements of record.

The above described tract is to be held in continuous and contiguous ownership with the tract, as recorded in Deed Book 118 at page 24.

All 5/8" X 30" iron pins with a plastic identification caps set are stamped "Seymour & Associates".

The bearings used in the above described tract were derived from monumentation found on the tract, as recorded in Deed Book 118 at page 24, and are for the determination of angles only.

The above described tract was surveyed by George F. Seymour, Ohio Professional Surveyor No. 6044, in March of 2001.

Approved - Mathematically Hocking County Engineer's Office

DATE 37301

CONDITIONAL APPROVAL/ TRANSFER Not to be used as separate building site or transferred as an independent parcel in the future without Planning Commission and/or Health Department approval



PLAT OF SURVEY MARION PROFESSIONAL LAND SURVEYORS GEORGE BEING PART OF THE F. SEYMOUR S.E. 14, OF THE S.E. 1/4, S-6044 SEC. 2, T.-15, R-17, MARION TWP., HOCKING CO. 5.00 Ac. P.O. Box 624 OHIO 5-14 01 830 W. Hunter St. (740) 385-4349 DRAWN BY: Logan, Ohio 43138 H FOR; JOB 1 1.2765117 JANDES W. + NOANN 102012 N.E. COR S.E. 14 SEC. Z STONE F.d. BASIS OF BEARING IS THE E. LINE OF THE Φ S. 1/2 SEC. 2, NO°20' 43 "E, AND IS TO BE N.0°20' 43" E. 1314,70' USED FOR THE DETERMINATION OF BILLY JO KING (TRUSTEE) 202-58 ANGLES ONLY. R/W R/n ETWF. RD. 94 EMAXVILLE R/W ROAD RIW REFERENCES: DEEDS AS NOTED PREVIOUS SURVEYS MAX PLATS 20 Ň 165, 45' 021 JAMES W. + NOANN S, WEIGHT 4 (TRUSTEES) д. Ŋ SEC. O.R. 193 - 514 LEGEND: N 1moved - Mathematically A = I.PIN W. / PLASTIC CAP .83 reasong County Engineer's Office STAMPED "SEYMOUR + ASSOC." 10 386. My the DATE 5-16-01 SET. Ň 1318. . = POINT 2 5.00 4 002 N & D = STONE FOUND 1314. 1 U, U h 0.20' 43" E. 20143"1 5.5.14 70 683. 00 GEORGEE ZNIZ ¢, Ś. 2 SEC. Ý Ø. SEC,2 SEC.11 P.O.B. S.E. COR. SEC. 2 STONE FD. 5.89°31'56"W. 165.47 PLAT PREPARED FROM SURVEY MADE 5-11-01 ymore PROFESSIOFAL SURVEYOR #6094 ©2001 SEYMOUR & ASSOCIATES

EXHIBIT "A"

Being a part of the tract of land that is now or formerly in the name of James W. and Joann Wright (Trustees), as recorded in Official Record 193 at page 514, Hocking County Recorder's Office, said tract being part of the Southeast quarter of the Southeast quarter of Section 2, T15N, R17W, Marion Township, Hocking County, State of Ohio, and being more particularly described as follows:

Beginning at a stone found on the Southeast corner of Section 2, T15N, R17W;

Thence along the South line of Section 2, South 89 degrees 31 minutes 56 seconds West a distance of 165.47 feet to a $5/8" \times 30"$ iron pin with a plastic identification cap set;

Thence leaving the South line of Section 2, North 00 degrees 20 minutes 43 seconds East, passing through a $5/8" \times 30"$ iron pin with a plastic identification cap set at 683.70 feet and at 1,070.59 feet, going a total distance of 1,318.12 feet to a $5/8" \times 30"$ iron pin with a plastic identification cap set on the North line of the Southeast quarter of the Southeast quarter of Section 2 in the right-of-way of Maxville Road, Township Road 94;

Thence along the North line of the Southeast quarter of the Southeast quarter of Section 2, South 89 degrees 17 minutes 02 seconds East a distance of 165.45 feet to a 5/8" X 30" iron pin with a plastic identification cap set on the East line of Section 2, from which a stone found on the Northeast corner of the Southeast quarter of Section 2 bears, North 00 degrees 20 minutes 43 seconds East a distance of 1,314.70 feet;

Thence leaving the road right-of-way, and along the East line of Section 2, South 00 degrees 20 minutes 43 seconds West a distance of 1,314.70 feet to the point of beginning containing 5.00 acres, more or less, and subject to the right-of-way of Maxville Road, Township Road 94, and all easements of record.

All 5/8" X 30" iron pins with plastic identification caps set are stamped "Seymour & Associates".

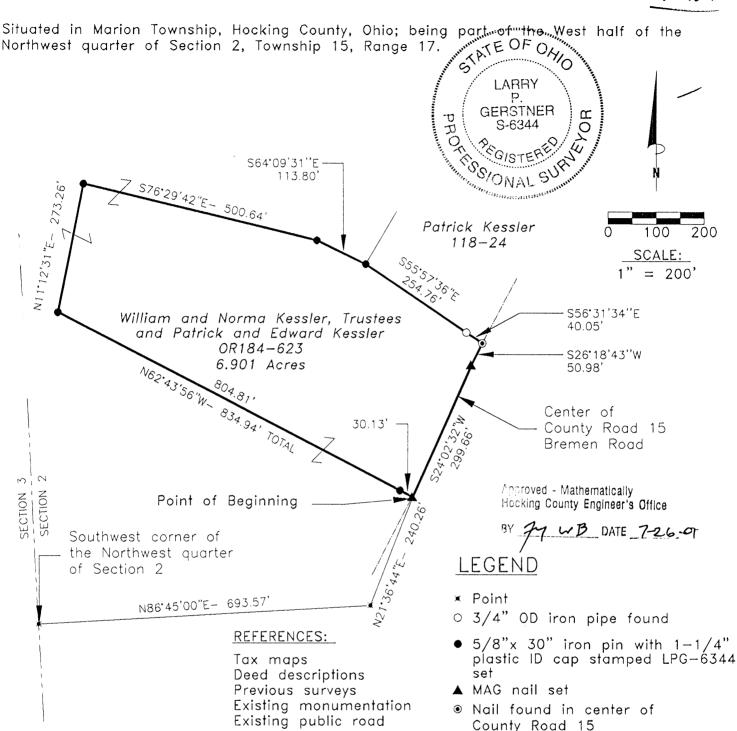
The bearings used in the above described tract were derived from monumentation found on the East line of Section 2 as bearing, North 00 degrees 20 minutes 43 seconds East and are for the determination of angles only.

The above described tract was surveyed by George F. Seymour, Ohio Professional Surveyor No. 6044, in May of 2001.

Accreved - Mathematically Hooking County Engineer's Office

17AN DATE 5-16-01





REFERENCE BEARING:

North line of the West half of the Northwest quarter of Section 2 as North 86 degrees 45 minutes 00 seconds East. Bearings are based upon an assumed meridian and are to denote angles only.

CERTIFICATION:

I hereby certify that an actual survey was made under my supervision of the premises shown hereon on the 18th day of July, 2001 and that the plat is a correct representation of the premises as described by said survey.

au he ردور Surveyor No. 6344 Registered

Marton see.)

1,911

Survey by:

Larry P. Gerstner — Engineering and Surveying 9 East Second Street, Suite A, Logan, Ohio 43138 (740) 385-4260

SURVEY DESCRIPTION OF A 6.901 ACRE TRACT FOR JEFF KESSLER

Situated in Marion Township, Hocking County, Ohio; being part of the West half of the Northwest quarter of Section 2, Township 15, Range 17; and being more particularly described as follows:

Commencing for reference at a point at the Southwest corner of the Northwest quarter of Section 2; thence leaving the West line of Section 2 North 86 degrees 45 minutes 00 seconds East a distance of 693.57 feet to a point; thence North 21 degrees 36 minutes 44 seconds East a distance of 240.26 feet to a MAG nail set in the center of County Road 15, Bremen Road, and being the point of Beginning of the tract of land to be described;

thence leaving the center of said County Road 15 North 62 degrees 43 minutes 56 seconds West a distance of 834.94 feet to a 5/8" iron pin set and passing a 5/8" iron pin set at a distance of 30.13 feet;

thence North 11 degrees 12 minutes 31 seconds East a distance of 273.26 feet to a 5/8" iron pin set; thence South 76 degrees 29 minutes 42 seconds East a distance of 500.64 feet to a 5/8" iron pin set; thence South 64 degrees 09 minutes 31 seconds East a distance of 113.80 feet to a 5/8" iron pin set; thence South 55 degrees 57 minutes 36 seconds East a distance of 254.76 feet to a 3/4" OD iron

pipe found;

thence South 56 degrees 31 minutes 34 seconds East a distance of 40.05 feet to a nail found in the center of said County Road 15:

thence with the center of said County Road 15 the following two bearings and distances:

1) South 26 degrees 18 minutes 43 seconds West a distance of 50.98 feet to a MAG nail set;

2) South 24 degrees 02 minutes 32 seconds West a distance of 299.66 feet to the point of beginning. containing 6.901 acres more or less, and subject to the public easement of said County Road 15, and any other public or private easements of record.

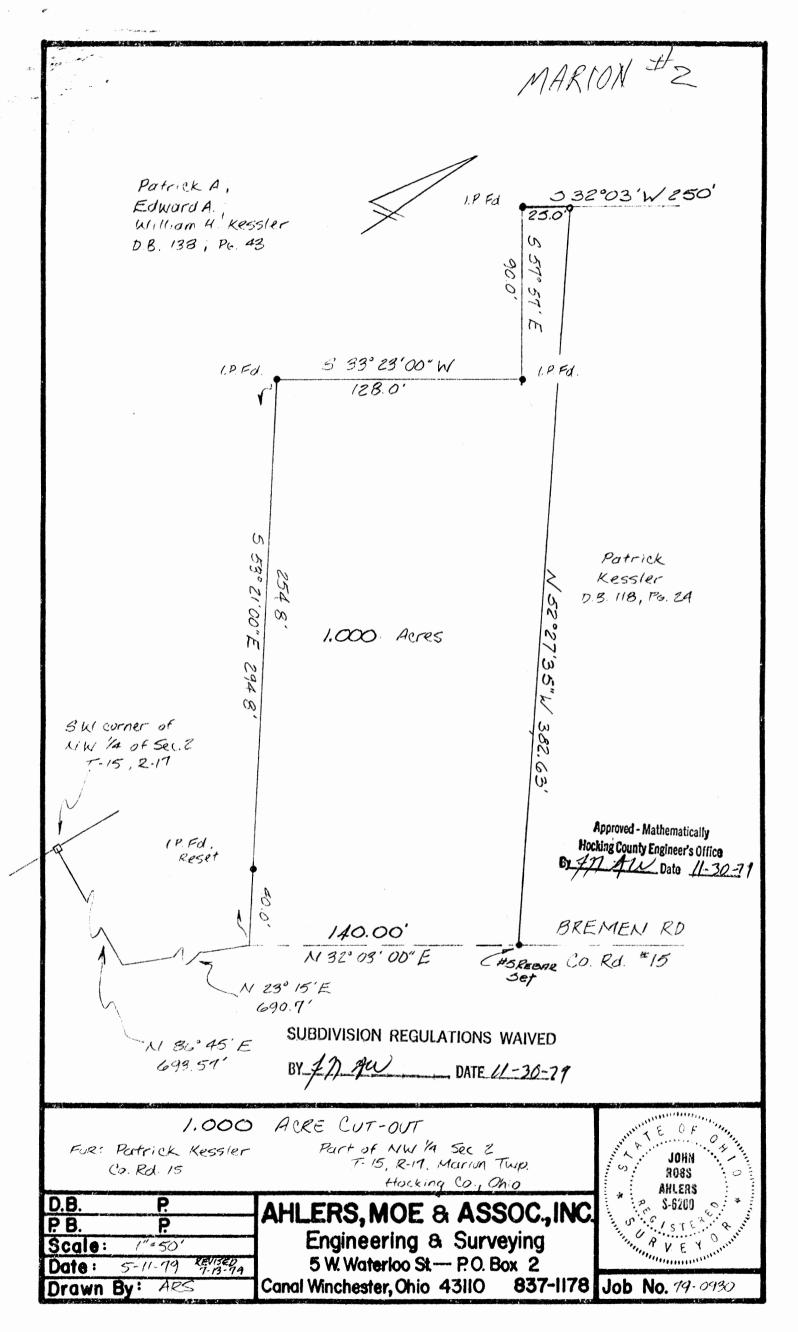
The above 6.901 acre survey is intended to describe part of the remaining 73.17 acre tract as deeded to William and Norma Kessler, Trustees & Patrick and Edward Kessler, deed reference Volume OR184-623, Hocking County Recorder's Office. This survey was based upon information obtained from tax maps, deed descriptions, previous surveys, existing monumentation, and an existing road. The reference bearing for this survey is the North line of the West half of the Northwest quarter of Section 2 as North 86 degrees 45 minutes 00 seconds East. Bearings are based upon an assumed meridian and are to denote angles only. All iron pins set by this survey are 5/8" by 30" and are capped by a 1-1/4" plastic identification cap stamped LPG-6344. The above described property was surveyed by Larry P. Gerstner, Ohio Registered Surveyor No. 6344, on July 18, 2001.



" "oved - Mathematically cking County Engineer's Office

Lawy P. Derate WB DATE 7-26-01

Survey by: Larry P. Gerstner - Engineering and Surveying 9 East Second Street, Suite A, Logan, Ohio 43138 740-385-4260



Oct, 4, 1,79

**

Description of a 1.000 Acre Cut-Out for patrick Kessler

Situated in the Notthwest Quarter of Section 2, Township 15, Range 17, Marion Twp. Hocking Co. Ohio, Being a part of a 3.13 Acre parcel described in Volume 118, Pg. 24 of the Hocking Co. Records, and being more particularly described as follows:

Commencing at the S.W. orner of the Northwest Qtr. of Section 2; thence, N 86 45'00"E 693.57 feet to a point; thence N 23 15'00"E 690.70 feet (590.70 per previous deed) to a point in the center of Bremen Rd. and the place of beginning of the land herein described: thence, N 53 21'00"W 294.80 feet to a pin found, passing a pin found at 40 feet: thence, N 33 23'00"E 128.00 feet to a pin found; thence, N 57 57'00"W 90.00 feet to a pin found; thence, N 32 03'00"E 25.00 feet to a point; thence, S 52 27'35"E 382.63 feet to a point in the center of Bremen Rd.; thence, along the center of said rd. 140.00 feet S 32 03'00"W to the place of beginning, containing 1.000 A re of land.

Subject ot all legal conditions of record.

This description is based on an actual survey done by Ahlers Moe and assoc.

JOHN R. AHLERS, P.S. #6200

Acher Elections-

SUBDIVISION REGULATIONS WAIVED BY 77 AW DATE 11-30-79

Approved - Mathematically Hocking County Engineer's Office 6y 711 200 Date 11-30-71

MARION 23 Marion 23 CENTERLINE SURVEY C-15 Survey Folder RD. , C-15 PROPOSED RELOC. BREMEN Point of Terminotion 29.0 19.20 Relocation 0 490 Situated in the Tawnship of Marion, County of Hocking, ϕ_{j} State of Ohio and being a part of Section 2, Township 15, Range 17. 21 Proposed Famex Bernard Schmellzer 33 q 156-190 Data Curve 200 600 $\Delta = 94^{\circ}12'$ NORTH = 600.0 1 557.57 = R '8°28' Ch = 816.86'Scale : Arc = 916.70 elocotion PI. N 750 44 600 N 750 44' W P.C. ę Sernard Proposed 582.40 809 ot Schmellzer Point Relocation 156-140 N 7º 53' E 643.29 Turning Point C 622 Iron Pin S 89º 53'E 1581.60 = PK. Noil Stone on Δ 1/4 sec. line Sione 1 FILE APPROVED FOR THANSPER CO. BY HOCKING TRANSFER N 0º 10'E 1319.10' Dea5NGINEER'S OFFICE DATE 2 - 7-78 BY Stone of Southwest corner Sec. 2, T-15, R-17

DESCRIPTION OF OLD BREMEN ROAD (CR-15) CENTERLINE RELOCATION

Situated in the Township of Marion, County of Hocking, State of Ohio and being a part of Section 2, Township 15, Range 17 and being more particularly described as follows:

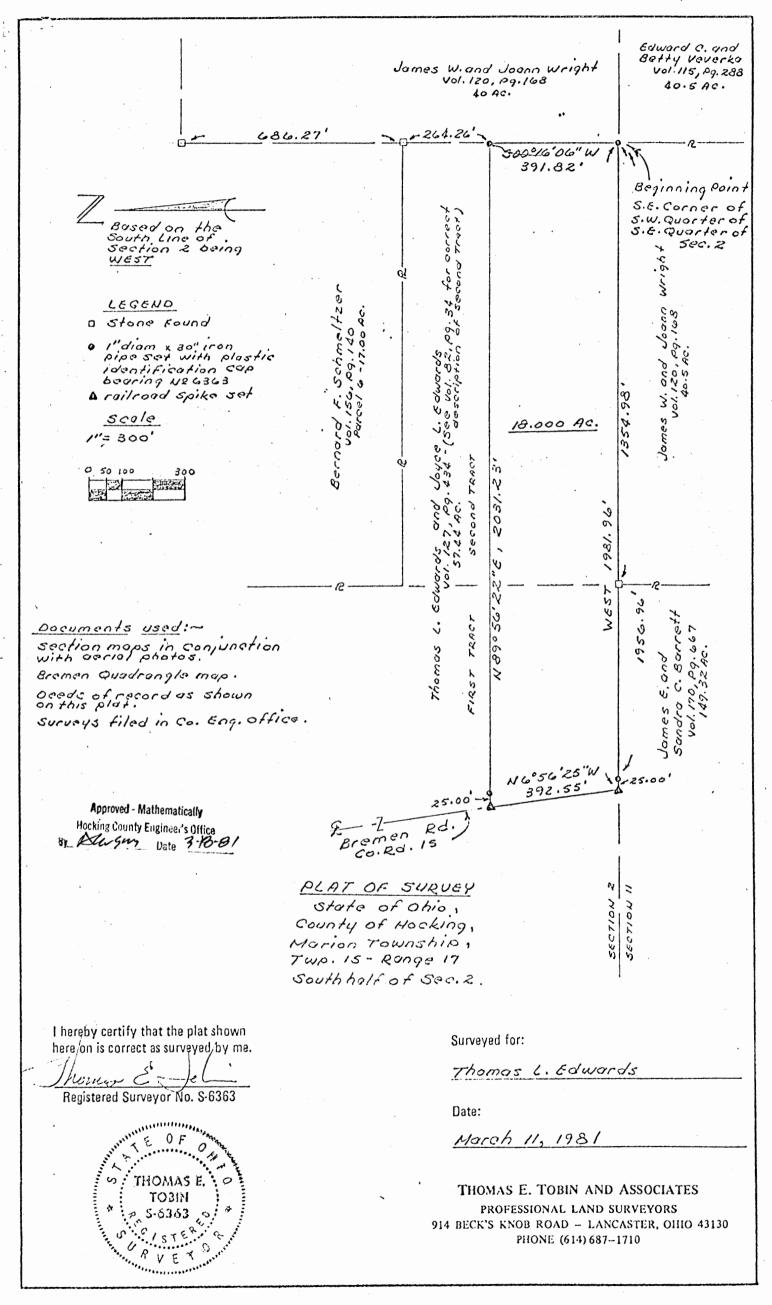
Beginning for reference at a stone at the Southwest corner of Said Section 2; thence with the Section line North 0° 10' East 1319.10 feet more or less to a stone on the quarter Section line; thence with the quarter Section line 89° 53' East 1581.60 feet more or less to an iron pin; thence North 7° 53' East 643.29 feet more or less to a P.K. nail set in the center of the first plank of the West end of a County bridge crossing Rush Creek and being the place of beginning for the centerline description of a proposed relocation of Old Bremen Road (CR-15); thence North 75° 44' West 582.40 feet more or less to the point of ourvature for a circular curve; thence with a curve to the right having a tangent length of 600.0 feet, a central angle of 94° 12', an arc length of 916.70 feet, a radius of 557.57 feet and a chord length of 816.86 feet; thence from the point of tangency North 18° 28' East 490.0 feet more or less to the end of the proposed relocation and passing an iron pin at 441.78 feet which is referenced by an iron pin set on a straight line at 29.0 feet to the west and 19.20 feet to the east; the total length of the proposed improvement being 1989.10 feet more or less.

The above survey was completed under the Supervision of Larry P. Gerstner on February 2, 1978.

FILE APPROVED FOR TRANSFER BY HOCKING TRANSFER (0. ACCENGINEER'S OFFICE DATE Z-9-78

Registered Surveyor 6344

Marion Tup. Sue. 2



Description of 18.000 acres

for

Thomas L. Edwards

Situated in the State of Ohio, County of Hocking, Marion Township, Township 15, Range 17, south half of Section 2.

Being a part of the First Tract and a part of the Second Tract which is described in a deed to Thomas L. Edwards and Joyce L. Edwards and recorded in volume 127, page 434 of the deed records in the Office of the Recorder of Hocking County, Ohio, and being more fully described as follows:

Beginning at a 1" X 30" iron pipe set (with identification cap bearing No. 6363), said point is marking the southeast corner of the southwest quarter of the southeast quarter of the aforementioned Section 2;

thence WEST with the southerly line of said Section 2 a distance of 1981.96 feet to a railroad spike set in the center of Bremen Road (County Road 15), passing over a stone found at 1354.98 feet and a 1" X 30" iron pipe set (with identification cap bearing No. 6363) at 1956.96 feet;

thence North 6° 56' 25" West with the center of Bremen Road (County Road 15) a distance of 392.55 feet to a railroad spike set;

thence North 89° 56' 22" East a distance of 2031.23 feet to a l" X 30" iron pipe set (with identification cap bearing No. 6363) in the easterly line of the southwest quarter of the southeast quarter of section 2, passing over a l" X 30" iron pipe set (with identification cap bearing No. 6363) at 25.00 feet;

thence South 00° 16' 06" West a distance of 391.82 feet to the point of beginning, containing 18.000 acres and being subject to all legal easements and rights-of-way of record.

Bearings are based on the South line of Section 2 being WEST.

For further information see "Plat of Survey" made in conjunction with and considered an integral part of this description.

Description for this parcel is based on a survey made March 11, 1981 by Thomas E. Tobin, Registered Surveyor #6363.

Approved - Mathematically Hocking County Engineer's Office 87 EEC-564 Date 3-18-18/

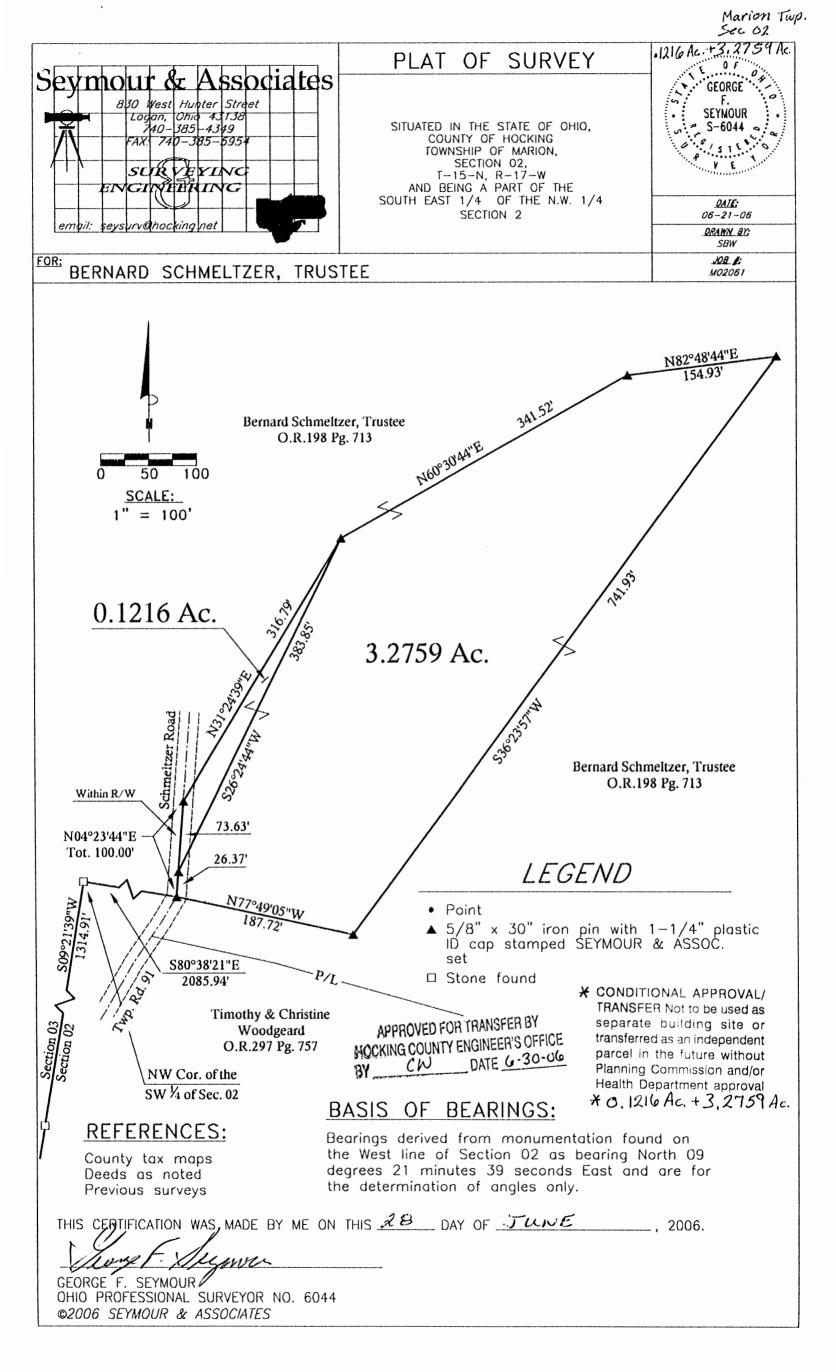


EXHIBIT "A" 3.2759 ACRE TRACT

Being a part of the tract of land that is now or formerly in the name of Bernard Schmeltzer (Trustee), as recorded in Official Record 198 at page 713, Hocking County Recorder's Office, said tract being part of the Southeast quarter of the Northwest quarter of Section 2, T15N, R17W, Marion Township, Hocking County, State of Ohio, and being more particularly described as follows:

Beginning for reference at a stone found on the Grantor's Southwest corner and the west line of Section 2;

Thence along the Grantor's West line, North 09 degrees 21 minutes 39 seconds East a distance of 1,314.91 feet to a stone found marking the Northwest corner of the Southwest quarter of Section 2;

Thence South 80 degrees 38 minutes 21 seconds East a distance of 2,085.94 feet to a $5/8" \times 30"$ iron pin with a 1 1/4" plastic identification cap stamped "Seymour & Associates" set within the right-of-way of Schmeltzer Road (Township Road 91) and the principle place of beginning of the tract herein described;

Thence North 04 degrees 23 minutes 44 seconds East a distance of 26.37 feet to a 5/8" X 30" iron pin with a 1 1/4" plastic identification cap stamped "Seymour & Associates" set in the right-of-way of Schmeltzer Road (Township Road 91);

Thence leaving said road, North 26 degrees 24 minutes 44 seconds East a distance of 383.85 feet to a 5/8" X 30" iron pin with a 1 1/4" plastic identification cap stamped "Seymour & Associates" set;

Thence North 60 degrees 30 minutes 44 seconds East a distance of 341.52 feet to a 5/8" X 30" iron pin with a 1 1/4" plastic identification cap stamped "Seymour & Associates" set;

Thence North 82 degrees 48 minutes 44 seconds East a distance of 154.93 feet to a 5/8" X 30" iron pin with a 1 1/4" plastic identification cap stamped "Seymour & Associates" set;

Thence South 36 degrees 23 minutes 57 seconds West a distance of 741.93 feet to a 5/8" X 30" iron pin with a 1 1/4" plastic identification cap stamped "Seymour & Associates" set;

Thence North 77 degrees 49 minutes 05 seconds West a distance of 187.72 feet to the principle place of beginning 3.2759 acres, more or less, and subject to the right-of-way of Schmeltzer Road (Township Road 91) and subject to all easements of record.

All 5/8" X 30" iron pins with 1 1/4" plastic identification caps set are stamped "Seymour & Associates".

The bearings used in the above described tract were based on the West line of Section 2 as bearing, North 09 degrees 21 minutes 39 seconds East and are for the determination of angles only.

The above described tract was surveyed by George F. Seymour, Ohio Professional Surveyor No. 6044, in June of 2006.

CONDITIONAL APPROVAL/ TRANSFER Not to be used as separate building site or transferred as an independent parcel in the future without Planning Commission and/or Health Department approval

Acquire George F. Seymour, P.S. 6044

HOCKING COUNTY ENGINEER'S OFFICE DATE 6-30-06 CW BEYMOL SEYMOL S-6044 POR POISTERED ONAL SURVEY mal 28-06 Date .É

APPROVED FOR TRANSFER BY

Seymour & Associates 830 W. Hunter St. Logan, Ohio 43138

EXHIBIT "A" 0.1216 ACRE TRACT

Being a part of the tract of land that is now or formerly in the name of Bernard Schmeltzer (Trustee), as recorded in Official Record 198 at page 713, Hocking County Recorder's Office, said tract being part of the Southeast quarter of the Northwest quarter of Section 2, T15N, R17W, Marion Township, Hocking County, State of Ohio, and being more particularly described as follows:

Beginning for reference at a stone found on the Grantor's Southwest corner and the west line of Section 2;

Thence along the Grantor's West line, North 09 degrees 21 minutes 39 seconds East a distance of 1,314.91 feet to a stone found marking the Northwest corner of the Southwest quarter of Section 2;

Thence South 80 degrees 38 minutes 21 seconds East a distance of 2,085.94 feet to a 5/8" X 30" iron pin with a 1 1/4" plastic identification cap stamped "Seymour & Associates" set within the right-of-way of Schmeltzer Road (Township Road 91);

Thence within the right-of-way of Schmeltzer Road (Township Road 91), North 04 degrees 23 minutes 44 seconds East a distance of 26.37 feet to a 5/8" X 30" iron pin with a 1 1/4" plastic identification cap stamped "Seymour & Associates" set for the principle place of beginning of the tract herein described;

Thence continuing within the right-of-way of said road, North 04 degrees 23 minutes 44 seconds East a distance of 73.63 feet to a $5/8" \times 30"$ iron pin with a 1 1/4" plastic identification cap stamped "Seymour & Associates" set;

Thence leaving said road, North 31 degrees 24 minutes 39 seconds East a distance of 316.79 feet to a 5/8" X 30" iron pin with a 1 1/4" plastic identification cap stamped "Seymour & Associates" set;

Thence South 26 degrees 24 minutes 44 seconds West a distance of 383.85 feet to the principle place of beginning containing 0.1216 acres, more or less, and subject to the right-of-way of Schmeltzer Road (Township Road 91) and subject to all easements of record.

This tract is to be held in continuous and contiguous ownership with a 3.2759 acre tract.

All 5/8" X 30" iron pins with 1 1/4" plastic identification caps set are stamped "Seymour & Associates".

The bearings used in the above described tract were based on the West line of Section 2 as bearing, North 09 degrees 21 minutes 39 seconds East and are for the determination of angles only.

The above described tract was surveyed by George F. Seymour, Ohio Professional Surveyor No. 6044, in June of 2006.

APPROVED FOR TRANSFER BY HOCKING COUNTY ENGINEER'S OFFICE DATE 6-30-06 CW BY

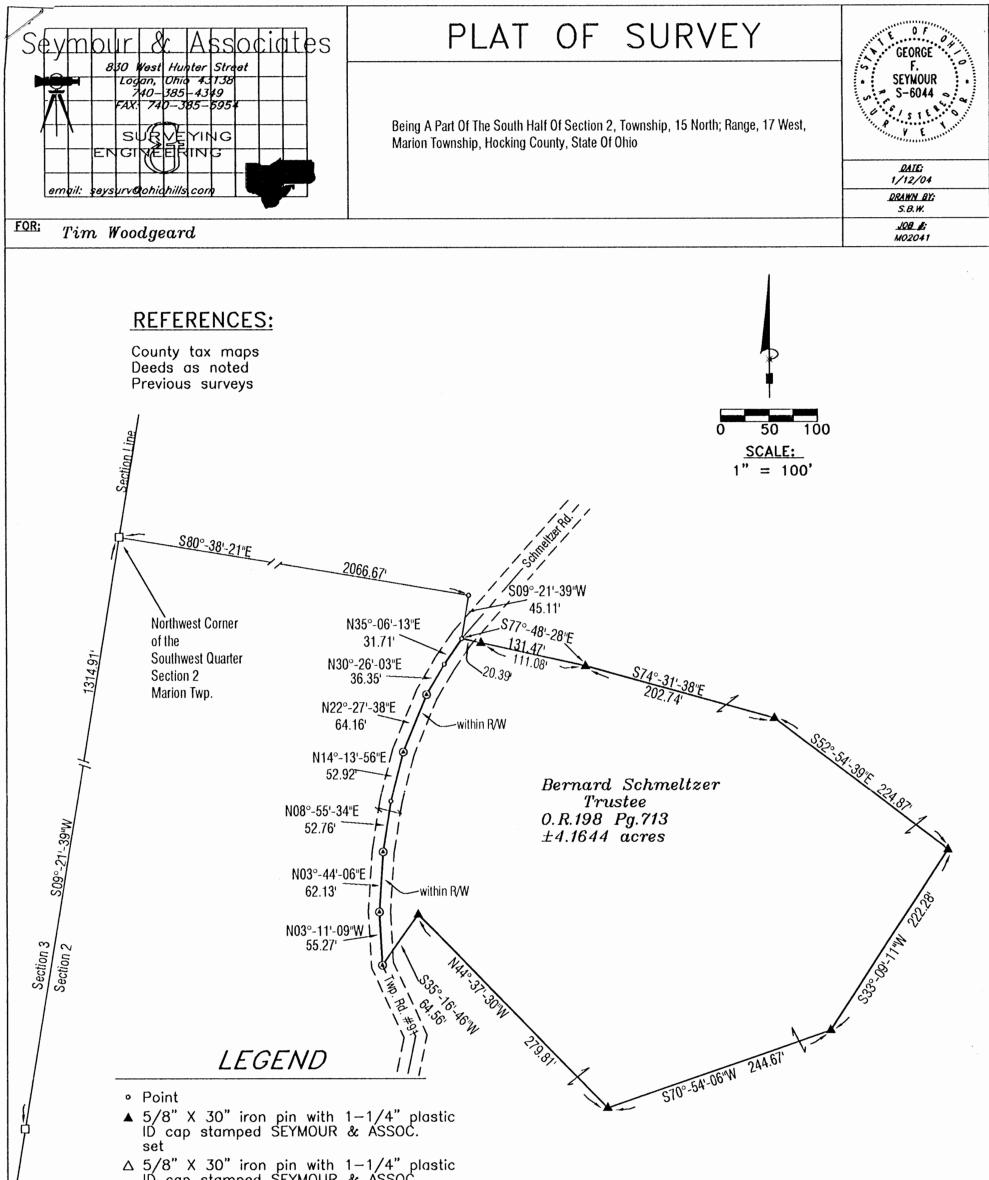
George F. Seymour, P.S. 6044

0 × GEORGE F. SEYMOUR SSIONAL SUR

CONDITIONAL APPROVAL/ TRANSFER Not to be used as separate building site or transferred as an independent parcel in the future without Planning Commission and/or Health Department approval

June 28-06 Date

Seymour & Associat 830 W. Hunter St. Logan, Ohio 43138



- ID cap stamped SEYMOUR & ASSOC. found
- 0 5/8" iron pin with ID cap stamped LPG-6344 found
- ⊙ 5/8" iron pin found
- \otimes 1-1/2" iron pipe found
- MAG nail found
- Ø PK nail found
- □ Stone found
- Railroad spike found

BASIS OF BEARINGS:

Bearings derived from monumentation found on the West line of Section 2 as bearing North 09 degrees 21 minutes 39 seconds East and are for the determination of angles only.

I HEREBY CERTIFY THAT THIS PLAT WAS PREPARED FROM AN ACTUAL FIELD SURVEY OF THE PREMISES IN <u>TANUARY</u> OF 2004 AND FROM EXISTING PUBLIC RECORDS AND THAT SAID PLAT CORRECTLY SHOWS THE LIMITS OF THE PARCEL TO BE CONVEYED.

THIS CERTIFICATION WAS MADE BY ME ON THIS _____ DAY OF ______, 2004.

Ingnour.

GEORGE É. SEYMOUR // OHIO PROFESSIONAL SURVEYOR NO. 6044

©2004 SEYMOUR & ASSOCIATES

Approved - Mathematically Hocking County Engineer's Office

DATE 01-13-04 BY CW

EXHIBIT "A" 4.1644 ACRE TRACT

Being a part of the tract of land that is now or formerly in the name of Bernard Schmeltzer, Trustee, as recorded in Official Record 198 at page 713, Hocking County Recorder's Office, said tract being part of the South half of Section 2, T15N, R17W, Marion Township, Hocking County, State of Ohio, and being more particularly described as follows:

Beginning for reference at a stone found on the Northwest corner of the Southwest quarter of Section 2, T15N, R17W, from which a stone found on the West line of Section 2 bears, South 09 degrees 21 minutes 39 seconds West a distance of 1,314.91 feet;

Thence leaving the West line of Section 2, South 80 degrees 38 minutes 21 seconds East a distance of 2,066.67 feet to a point;

Thence South 09 degrees 21 minutes 39 seconds West a distance of 45.11 feet to a point within the right-of-way of Schmeltzer Road (Township Road 91), said point being the principle place of beginning of the tract herein described;

Thence leaving the right-of-way of said road, and with new lines through the Grantor's land the following seven courses:

- 1. South 77 degrees 48 minutes 28 seconds East, passing through a 5/8" iron pin with a plastic identification cap stamped "Seymour & Associates" set at 20.39 feet, going a total distance of 131.47 feet to a 5/8" iron pin with a plastic identification cap stamped "Seymour & Associates" set:
- 2. South 74 degrees 31 minutes 38 seconds East a distance of 202.74 feet to a 5/8" iron pin with a plastic identification cap stamped "Seymour & Associates" set;
- 3. South 52 degrees 54 minutes 39 seconds East a distance of 224.87 feet to a 5/8" iron pin with a plastic identification cap stamped "Seymour & Associates" set;
- 4. South 33 degrees 09 minutes 11 seconds West a distance of 222.28 feet to a 5/8" iron pin with a plastic identification cap stamped "Seymour & Associates" set;
- 5. South 70 degrees 54 minutes 06 seconds West a distance of 244.67 feet to a 5/8" iron pin with a plastic identification cap stamped "Seymour & Associates" set;
- 6. North 44 degrees 37 minutes 30 seconds West a distance of 279.81 feet to a 5/8" iron pin with a plastic identification cap stamped "Seymour & Associates" set, and;
- 7. South 35 degrees 16 minutes 46 seconds West a distance of 64.56 feet to a MAG nail set within the right-of-way of Schmeltzer Road (Township Road 91);

Thence within the right-of-way of said road, the following seven courses:

- 1. North 03 degrees 11 minutes 09 seconds West a distance of 55.27 feet to a MAG nail set;
- 2. North 03 degrees 44 minutes 06 seconds East a distance of 62.13 feet to a MAG nail set;
- 3. North 08 degrees 55 minutes 34 seconds East a distance of 52.76 feet to a point;
- 4. North 14 degrees 13 minutes 56 seconds East a distance of 52.92 feet to a MAG nail set;
- 5. North 22 degrees 27 minutes 38 seconds East a distance of 64.16 feet to a MAG nail set;
- 6. North 30 degrees 26 minutes 03 seconds East a distance of 36.35 feet to a point, and;
- 7. North 35 degrees 06 minutes 13 seconds East a distance of 31.71 feet to the principle place of beginning 4.1644 acres, more or less, and subject to the right-of-way of Schmeltzer Road (Township Road 91) and all easements of record.

All 5/8" X 30" iron pins with plastic identification caps set are stamped "Seymour & Associates".

The bearings used in the above described tract were derived from monumentation found on the West line of Section 2 as bearing, North 09 degrees 21 minutes 39 seconds East and are for the determination of angles only.

The above described tract was surveyed by George F. Seymour, Ohio Professional Surveyor No. 6044, in January of 2004.

Longe F. Ser George F. Seymour, P.S. 6044

830 W. Hunter St. Logan, Ohio 43138 (740) 385-4349

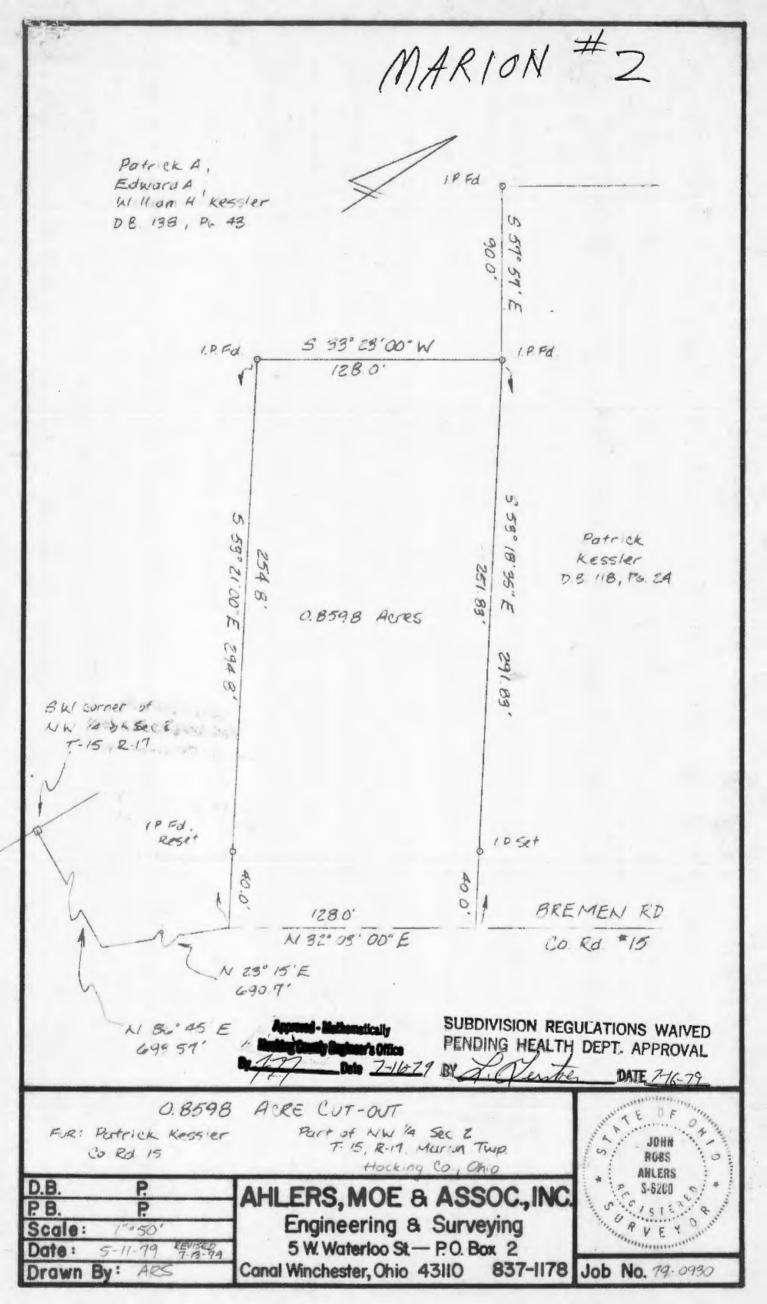
Seymour

& Associates

111111	TE OF OA	1111
5	•	1.1.1.1.1.1.1.1.1.1.1.1.1.1.1.1.1.1.1.
	GEORGE F. SEYMOUR S-6044	
PROX - PROX		
11111	SONAL SUR	E Or a

Approved - Mathematically Hooking County Engineer's Office

BY CW DATE 01-13-04 January 12 04 Date



Ahlers, Moe and Assoc., Inc. Engineering and surveying 5 West Waterlod St. PO BOX 2 CANAL WINCHESTER OHIO 43110 (614) 837-1178

July 13, 1979

Description of a 0.8598 Acre Cut-Out for Patrick Kessler

Situated in the Northwest Quarter of Section 2, Iownship 15, Range 17, Marion Township, Hocking County, Ohio, being a part of a 3.13 Acre parcel described in Volume 118, Page 24 of the Hocking County Records, being further described as follows:

Commencing at the Southwest corner of the Northwest Quarter of Section 2; thence, N 86°45'00" E, 693.57 feet to a point; thence, N 23°15'00" E, 690.7 feet (590.7 feet per said deed) to a point in the center of Bremen Road (Co. Rd. 15), the TRUE PLACE OF BEGINNING; thence, N 53°21'00" W, 294.80 feet to an iron pin, passing an iron pin at 40.00 feet; thence, N 33°23'00" E, 128.00 feet to an iron pin; thence, S 53°18'35" E, 291.83 feet to a point in the center of Bremen Rd., passing an iron pin at 251.83 feet; thence, S 32°03'00" W, 128.00 feet to the true place of beginning.

Containing 0.8598 Acres of Land.

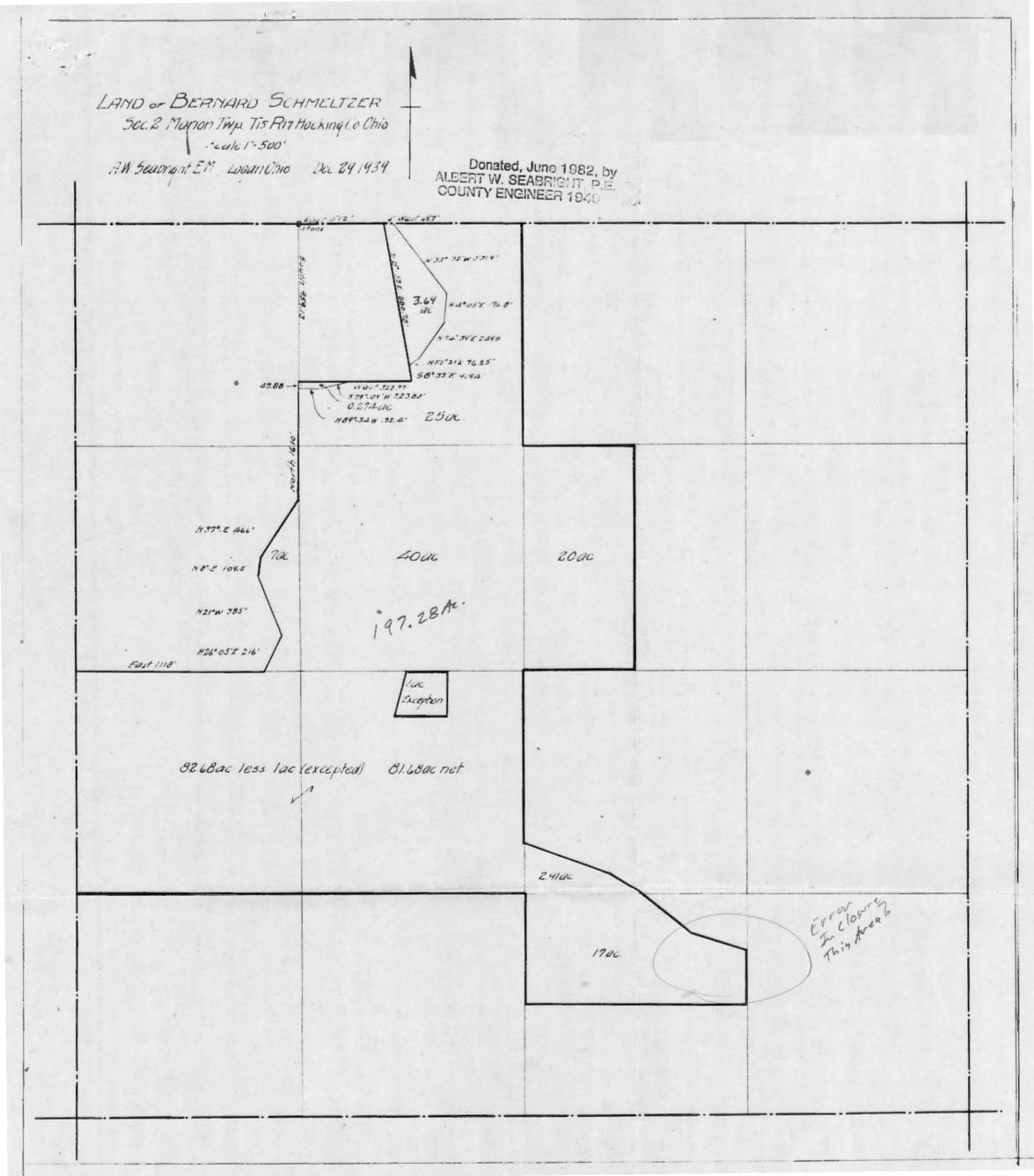
Subject to all legal conditions, easements, and rights-of-way of record.

This description prepared by Ahlers, Moe and Assoc., Inc., based on an actual survey by same on May 8, 1979.

John R, Ahlers, P.S. #6200

Approved - Mathematically Hocking County Engineer's Office Date ____6~

SUBDIVISION REGULATIONS WAIVED PENDING HEALTH DEPT. APPROVAL DATE 7-16-29



Marian -2 Line Stranghtening . 274Ac. Bildh & Schmittlyn der 2 Namm Tur 3.69Ac. 197.28Ac.

Billle & Sechneltyn. Tegning at a point on the West line of the NE's of the NW's. of der D Tit R 17 which abardonel clannel works and west line, and point lies South 959.13 ft of the store of the NW cov of the Daid NE's of the NW's Ser 2; three North on said west line 47.88'; three East 350.62 ft; there S17°.09'W 22.3.83 ft; three N 89°.34'W 132.4 ft the beginning, containing 0.274 decs.

Schmelty & Bishelle Beginning at a points in the abandonal clanned of Rush Creek, said point his south 959.13 ft and East 350.62 ft from the store planted at the NW cov of the NEG of the NW & of Section 2 Tis Rin Hocking lowing Stated of this; there Eest 322. 97 ft to the contro of the present clannel goard Rush Creek; thousand the center of the sand meant clamed N 8°-33'W 91,94/1th the intersettion of the said present clanned with the said abandoned clannel of River heck; three with the cand abandoned clannel (bouted 55°-21'W 53.75 ft, these centuring with the good abundered clannel 5 17°-09'W 270.27 ft to the Kegning, untaining 0.214 acres.

Donated, June 1982, by ALBERT W. SEABRIGHT, P.E., P.C. COUNTY ENGINEER 1949 - 1964

Description Remard Schneltzen Land der 2 Marin Tup. Being a part of Section & TIS R 19 Marin Tup Horking landy who, beginning at a ptime on the north line of said Section 2, sand point benjow the center line of the new clarmed fluch beek and East snift from The stone at the north dest corner of the north cast 1/4 of the north west 1/4 of said Section 2, there will the said north line of said section 2 831. 76 ff to the with east conver of the said north east of the met west of said retion, there will the east line of said month wat's fithe moth west "& routh 20 chains; there east 10 chains, thus south 20 chains to the east and west help restand line, there west 10 clams to the center of pained Section 2; there will the most and routh half rention line, searth 15.27 chains to the center of the boundy wood; theme with the shind center line of paid long word the following courses and dulances; South 69 % deapers East, 8.26 chores; theme. South 59 denois East 2.85 laws; Theme South 50 - degrees East. 58 chains to the mothelline of the conthe west of the south east " of pard declion 2, themes continuing with the said renters long of County wood, Loweth 50 5 degrees East 5. 59 Mains theme South 12 /2 degrees East 2. 21 chains to the East lines of said smith went 1/4 of sand south east 1's dection 2; theme with the Carthine of adid with wed "and south east "ad letter 2, South 6.12 clams there West 20. To chans to the said month and south half section line; there work the Said month and south half restern lines 10 chains to the couth east come of a cid month and south half restern lines 10 chains to the couth east come of the north half of the south best 1/4 of deatern 2, there with the south line of rend wouth lass of the south west if of Section 2, West 40. 12 chains to tile west lines graid letter 2; theme with the what lines of acid bitter is, North 20 chains Bitle much west unner of the south west " of the north west" & Seiten 2, there with The routes line of said southwest for the wethwest 1/9 feetines, Cast 1118 ft the restering the abundoned channel of said Ried Creek, there with the restering the abundoned channel, the following courses, huith 2.6 deges a said rester line of the abundoned channel, the following courses, huith 2.6 deges

and 5 minute. 216 ft; themes North 21 dequees West 385ft; theme houth 8 dequees East, 109.5 ft; Theme houth 37 degrees East 466 ft; thethe east line of acid moth west of of the moth west of Section 2, there with the card east lines of the south west of y the north west of deatern 2 moth 290 ft to the control and grithed west convery the said north cast & of the with west a dettion 2, three and continuing North 260,87 pt; there are three East 6 73, 59 pt to the sature love of the new channel of Reach Creek, there with the said new channel June Ring heck N 8 degrees and 33 memories East 972.72 ft to the place of beginning containing 198. 28 ac.", excepting thington 1 acces more or less returned in the month which by the courts west to and along the month line of said moth east's of the south west's of hubor 2, Meany 191,28 acres more of los.

and learning the same while the of the county everal

Donated, June 1982, by ALBERT W. SEABRIGHT, P.E., P.C. COUNTY ENGINEER 1949 - 1964

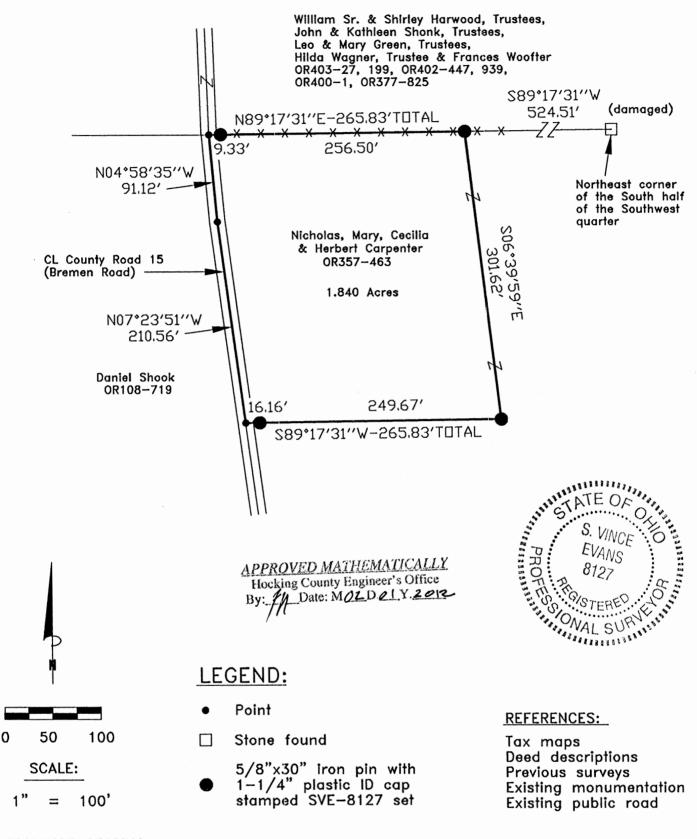
Description, to Trait * 8 Bernard Schmeltys.

Hart & Stal John Being a part of the NE "and NW& Section 2 Tis Rin that lies between the old and new clamels of Rush Greek, being more particularly described as follows - beginning at a point in the center of the new clarmed of Rush Creek. and with muth line of sand Section 2, said point lies 512 fileant of the straiplanted at the NW covof the NE's of the NW's of sand dection 2; them withthe said center line of the new channel of Rush Cuch, 58°-33'E 880.78 1/ to the intresition of the said our clannel and the said ild clannel of Rush heck, there with the center of the said old channel The followy comments and distances, NSJ-21E 76.25 ft; N34°- 39 15 2.49.8 St; N4°-05 = 196.8 11. N33-32:W 531.9 11-15 The said north lins of section 2, Things with the said North Kned leitem 2; West 69.7 ft. tothe beginning, writing 3.69a.

Donated, June 1982, by ALBERT W. SEABRIGHT, P.E., P.C COUNTY ENGINEER 1949 - 196

(Jun X

Situated in Marion Township, Hocking County, Ohio; being part of the South half of the Southwest quarter of Section 2, Township 15, Range 17.



REFERENCE BEARING:

The North line of the South half of the Southwest quarter as South 89 degrees 17 minutes 31 seconds West.

Bearings are based upon an assumed meridian and are to denote angles only.

CERTIFICATION:

I hereby certify that an actual survey was made under my supervision of the premises shown hereon on the 8th day of July, 2009 and that the plat is a correct representation of the premises as described by said survey.

F. Lis Curs Registered Surveyor No. 8127

Survey by:

S. Vince Evans Surveying - S. Vince Evans P.S. 8127 64103 Woodgeard Road, Creola, Ohio 45622 Phone (740) 380–3884 FAX (740) 596–5831

SURVEY DESCRIPTION OF A 1.840 ACRE TRACT FOR NICK CARPENTER

Situated in Marion Township, Hocking County, Ohio; being part of the South half of the Southwest quarter of Section 2, Township 15, Range 17; and being more particularly described as follows:

Being part of a 42.92 acre tract as described in Volume OR357, Page 463, to Nicholas, Mary, Cecilia & Herbert Carpenter.

Commencing at a Damaged Stone found at the Northeast corner of the South half of the Southwest quarter;

Thence with the North line of the South half of the Southwest quarter, South 89 degrees 17 minutes 31 seconds West a distance of 524.51 feet to a 5/8" iron pin set and being the point of **Beginning** of the tract of land to be described;

Thence leaving the North line of the South half of the Southwest quarter, South 06 degrees 39 minutes 59 seconds East a distance of 301.62 feet to a 5/8" iron pin set;

Thence South 89 degrees 17 minutes 31 seconds West a distance of 265.83 feet to Point in the centerline of County Road 15 (Bremen Road), passing a 5/8" iron pin set at a distance of 249.67 feet;

Thence with the centerline of County Road 15 (Bremen Road), North 07 degrees 23 minutes 51 seconds West a distance of 210.56 feet to a Point;

Thence with the centerline of County Road 15 (Bremen Road), North 04 degrees 58 minutes 35 seconds West a distance of 91.12 feet to a Point on the North line of the South half of the Southwest quarter;

Thence leaving the centerline of County Road 15 (Bremen Road), North 89 degrees 17 minutes 31 seconds East a distance of 265.83 feet, passing a 5/8" iron pin set at a distance of 9.33 feet to the point of beginning and containing 1.840 acres, more or less, subject to the public easement of County Road 15 (Bremen Road) and any other public or private easements of record.

The above 1.840 acre survey was based upon information obtained from tax maps, deed descriptions, previous surveys, existing monumentation, and an existing public road. The reference bearing for this survey is the North line of the South half of the Southwest quarter as South 89 degrees 17 minutes 31 seconds West. Bearings are based upon an assumed meridian and are to denote angles only.

All iron pins set by this survey are 5/8" by 30" and are capped by a 1-1/4" plastic identification cap stamped "SVE-8127".

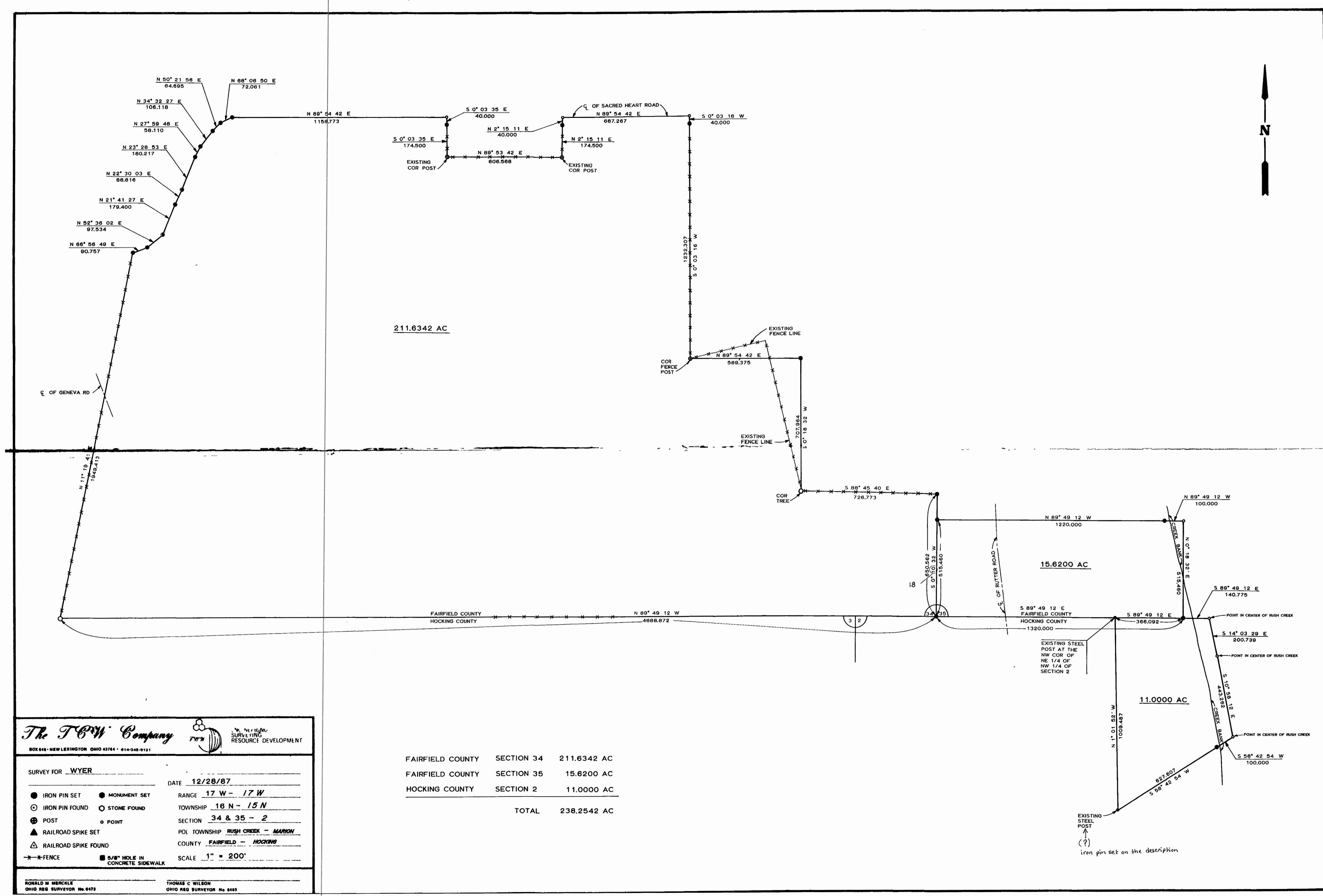
The above described property was surveyed by S. Vince Evans, Ohio Registered Surveyor No.8127, on January 30, 2012.

S. Vince Evans P. S. 8127

Survey by: S. Vince Evans Surveying S. Vince Evans P. S. 8127 64103 Woodgeard Road Creola, Ohio 45622 Phone (740) 380-3884 FAX (740) 596-5831

APPROVED MATHEMATICALLY Hocking County Engineer's Office By: 21 Date; M. 02D. 01. Y 2012





	TOTAL	238.2542 AC
JNTY	SECTION 2	11.0000 AC
DUNTY	SECTION 35	15.6200 AC
DUNTY	SECTION 34	211.6342 AC

Being a part of the Northeast Quarter of the Northwest Quarter of Section 2, Township 15 North, Range 17 West, Marion Township, Hocking County, and more particularly described as follows:

Beginning at an existing steel post at the Northwest corner of the Northeast Quarter of the Northwest Quarter of Section 2; thence South 89° 49' 12" East 506.867 feet to a point in the center of Rush Creek, passing an iron pin set at 366.092 feet; thence South 14° 03' 29" East 200.739 feet to a point in the center of Rush Creek; thence South 10° 58' 12" East 443.262 feet to a point in the center of Rush Creek; thence South 58° 42' 54" West 727.607 feet to an iron pin set, passing an iron pin set at 100.000 feet; thence 1° 10' 52" West 1009.487 feet to the place of beginning. The tract as surveyed contains 11.000 acres, more or less, subject to all highways and easements of record.

The bearings in the above description are based on the North line of the Northeast Quarter of the Northwest Quarter of Section 2 bearing South 89° 49' 12" East.

Iron pins set are 5/8 inch rebar, 30 inches long, with plastic identification caps set flush with the ground.

T. Chris Wilson, Ohio Reg. Surveyor No. 6465. Date: December 28, 1987.

(?) existing steel post (by survey plat)

TRACT NAME: 211. 6342 Ac. DESCRIPTION: DISTANCE UNITS: Feet POINT OF BEGINNING: N=257.40804', E=1099.93507'

TYPE		DIRECTION		DISTANCE	NORTHING	EASTING	DESCRIPTION
LINE	N	89°49'12"	W	4688.872'	272.13854'	-3588.91379'	
LINE	N	11°19'41"	Е	1949.413'	2183.57424'	-3205.99782'	
LINE	N	66°56'49"	E	90.757'	2219.11317'	-3122.48844'	
LINE	N	52°36'02"	E	97.534'	2278.35221'	-3045.00543	
LINE	N	21°41'27"	Е	179.400'	2445.04920'	-2978.699531	
LINE	N	22°30'03"	Е	88.816'	2527.10399'	-2944.70992'	
LINE	N	23°28'53"	Е	180.217'	2692.39714'	-2872.90225'	
LINE	N	27°59'48"	E	58.110'	2743.70682'	-2845.62424'	
LINE	N	34°32'27"	Е	106.118'	2831.11858'	-2785.45603'	
LINE	N	50°21'56"	Е	64.695'	2872.38669'	-2735.63248'	
LINE	N	68°06'50"	E	72.061'	2899.24835'	-2668.76516'	
LINE	N	89°54'42"	Е	1158.773'	2901.03484'	-1509.99353'	
LINE	S	00°03'35"	Е	40.000'	2861.03486'	-1509.95184'	
LINE	S	00°03'35"	E	174.500'	2686.53495'	-1509.76995'	
LINE	N	89°53'42"	E	606.568'	2687.64655'	-903.20297'	
LINE	N	02°15'11"	Е	174.500'	2862.01165'	-896.34283'	
LINE	N	02°15'11"	Е	40.000'	2901.98073'	-894.77031'	
LINE	N	89°54'42"	E	687.267'	2903.04029'	-207.50413'	
LINE	S	00°03'16"	W	40.000'	2863.04031'	-207.54213'	
LINE	S	00°03'16"	W	1232.307'	1630.73387'	-208.71312'	
LINE	N	89°54 '42"	Е	589.375'	1631.64251'	380.66118'	
LINE	S	00°18'32"	W	707.964	923.68880'	376.84448'	
LINE	S	88°45'40"	E	726.773'	907.97523'	1103.44759'	
LINE	S	00° <mark>18'</mark> 32"	W	135.102'	772.87520'	1102.71924'	
LINE	S	00 <mark>°18'</mark> 32"	W	515.460'	257.42269'	1099.94034'	

Area: 9,218,816 Sq. Feet, 211.635 Acres (Un-balanced) Perimeter: 14404.582' Closing line: S 19°46'43" W, 0.016' Error in closure: 1:925555

TRACT NAME: 211.6342 Ac. DESCRIPTION: DISTANCE UNITS: Feet POINT OF BEGINNING: N=2145.64399', E=5716.69129'

TYPE		DIRECTION		DISTANCE	NORTHING	EASTING	DESCRIPTION
					~		
LINE	N	89°49'12"	W	4688.872'	2160.37449'	1027.84242'	
LINE	N	11°19'41"	Е	1949.413'	4071.81018'	1410.75839'	
LINE	N	66°56'49"	Е	90.757'	4107.34911'	1494.26777'	
LINE	N	52°36'02"	E	97.534'	4166.58816'	1571.75078'	
LINE	N	21°41'27"	E	179.400'	4333.28515'	1638.05668'	
LINE	N	22°30'03"	E	88.816'	4415.33994'	1672.04629'	
LINE	N	23°28'53"	E	180.217'	4580.63309'	1743.85396'	
LINE	N	27°59'48"	E	58.110'	4631.94276'	1771.13197'	
LINE	N	34°32'27"	E	106.118'	4719.35453'	1831.30018'	
LINE	N	50°21'56"	E	64.695'	4760.62263'	1881.12373'	
LINE	N	68°06'50"	E	72.061'	4787.48430'	1947.99105'	
LINE	N	89°54'42"	Е	1158.773'	4789.27078'	3106.76268'	
LINE	S	00°03'35"	Е	40.000'	4749.27081'	3106.80437'	
LINE	S	00°03'35"	Е	174.500'	4574.77090'	3106.98626'	
LINE	N	89°53'42"	E	606.568'	4575.88249'	3713.55324'	
LINE	N	02°15'11"	E	174.500'	4750.24760'	3720.41338'	
LINE	N	02°15'11"	E	40.000'	4790.21667'	3721.98590'	
LINE	N	89°54'42"	Е	687.267'	4791.27624'	4409.25209'	
LINE	S	00°03'16"	W	40.000'	4751.27626'	4409.21408'	
LINE	S	00°03'16"	W	1232.307'	3518.96981'	4408.04310'	
LINE	N	89°54'42"	Е	589.375'	3519.87846'	4997.41740'	
LINE	S	00°18'32"	W	707.964'	2811.92474'	4993.60069'	
LINE	S	88°45'40"	E	726.773'	2796.21118'	5720.20380'	
LINE	S	00°10'32"	W	135.102'	2661.10982'	5719.78984'	
LINE	S	00 <mark>°10'</mark> 32"	W	515.460'	2145.65223'	5718.21047'	

Area: 9,219,308 Sq. Feet, 211.646 Acres (Un-balanced) Perimeter: 14404.582' Closing line: S 89°41'21" W, 1.519' Error in closure: 1:9482

Being a part of the Southwest Quarter of Section 35, Township 16 North, Range 17 West, Rush Creek Township, Fairfield County, and more particularly described as follows: Beginning at an iron pin set at the Southwest corner of Section 35; thence South 89° 49' 12" East 1320.000 feet along the South line of Section 35 to an iron pin set, passing a steel post found at 953.908 feet; thence North 0° 18' 32" East 515.460 feet to a point in Rush Creek; thence North 89° 49' 12" West 1320.000 feet to an iron pin set, passing an iron pin set at 100.000 feet; thence South 0° 10' 32" West 515.480 feet along the West line of Section 35 to the place of beginning. The tract as surveyed contains 15.6200 acres, more or less, subject to all highways and easements of record.

The bearings in the above description are based on the South line of Section 35 bearing South 89° 49' 12" East.

Iron pins set are 5/8 inch rebar, 30 inches long, with plastic identification caps set flush with the ground.

T. Chris Wilson, Ohio Reg. Surveyor No. 6465. Dated: December 28, 1987

* Should be 18', see closure sheets attached.

Bhould be 515.460 feet, see survey plat

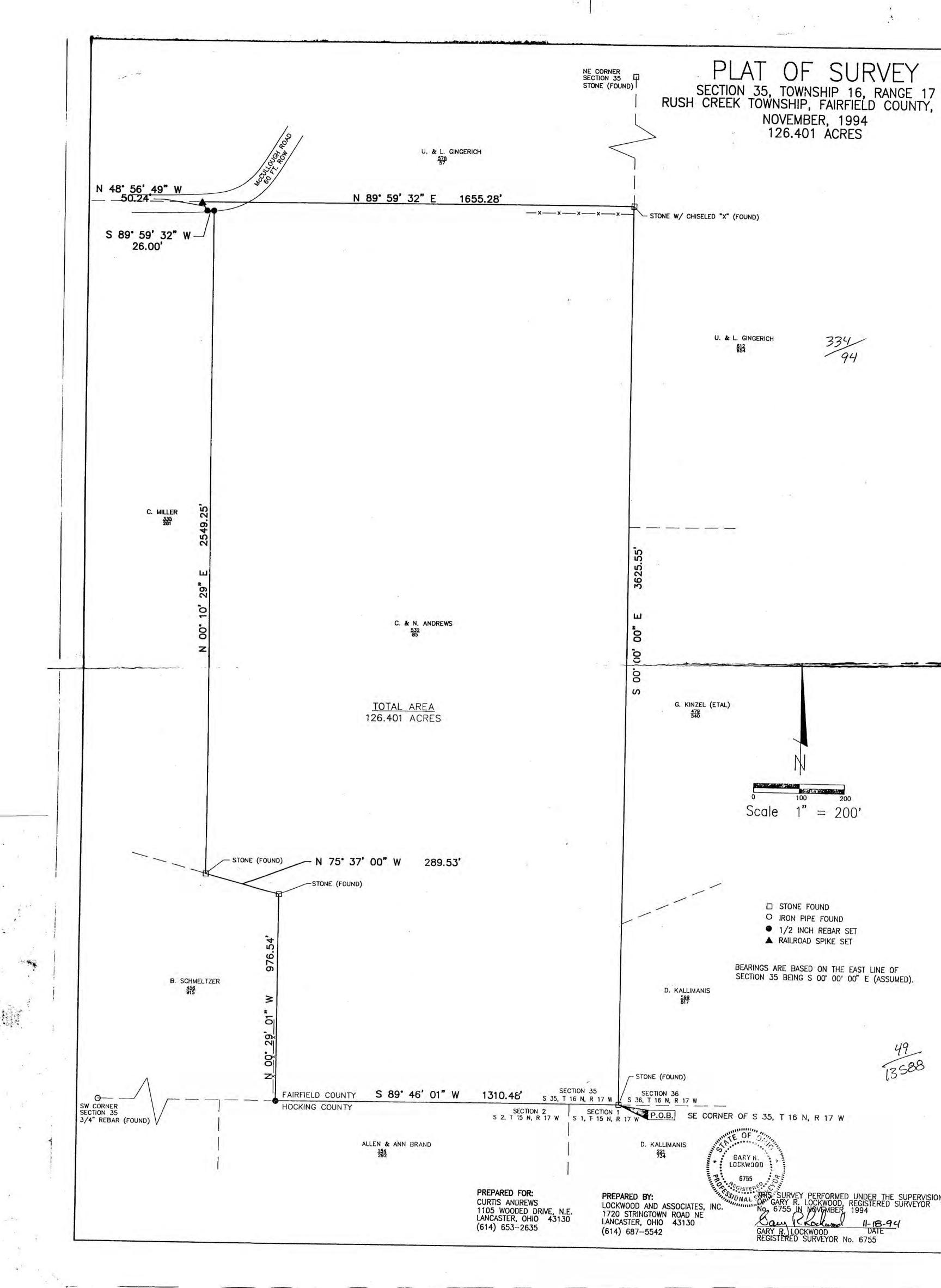
TRACT NAME: 15.6200 Ac. DESCRIPTION: DISTANCE UNITS: Feet POINT OF BEGINNING: N=2027.46365', E=-491.12128'

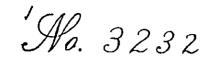
TYPE		DIRECTION		DISTANCE	NORTHING	EASTING	DESCRIPTION
	344 4						
LINE	N	00° <mark>10'</mark> 32"	E	515.460'	2542.92123'	-489.54190'	
LINE	S	89°49'12"	Е	1220.000'	2539.08850'	730.45208'	
LINE	S	89°49'12"	Е	100.000'	2538.77434'	830.45159'	
LINE	S	00°18'32"	W	515.460'	2023.32183'	827.67269'	
LINE	N	89°49'12"	W	366.092'	2024.47194'	461.58250'	
LINE	N	89°49'12"	W	953.908'	2027.46873'	-492.32080'	

Area: 680,096 Sq. Feet, 15.613 Acres (Un-balanced) Perimeter: 3670.920' Closing line: S 89°45'28" E, 1.200' Error in closure: 1:3060 TRACT NAME: 15.6200 Ac. DESCRIPTION: DISTANCE UNITS: Feet POINT OF BEGINNING: N=2027.46365', E=-491.12128'

TYPE		DIRECTION		DISTANCE	NORTHING	EASTING	DESCRIPTION
LINE	N	00 <mark>°18'3</mark> 2"	Е	515.460'	2542.91616'	-488.34238'	
LINE	S	89°49'12"	Е	1220.000'	2539.08343'	731.65160'	
LINE	S	89°49'12"	Е	100.000'	2538.76927'	831.65111'	
LINE	S	00°18'32"	W	515.460'	2023.31676'	828.87221'	
LINE	N	89°49'12"	W	366.092'	2024.46687'	462.78202'	
LINE	N	89°49'12"	W	953.908'	2027.46365'	-491.12128'	

Area: 680,405 Sq. Feet, 15.620 Acres Perimeter: 3670.920' Closing line: N 00°00'00" E, 0.000' Error in closure: 1:0





At the request of the County Commissioners and F.P. Strayer. made a survey of a part of the S.W. quarter of section (35) Township/16) Range(17), for the improvement of the Rushville and Logan Road September 6, 1901. T.M.Spangler

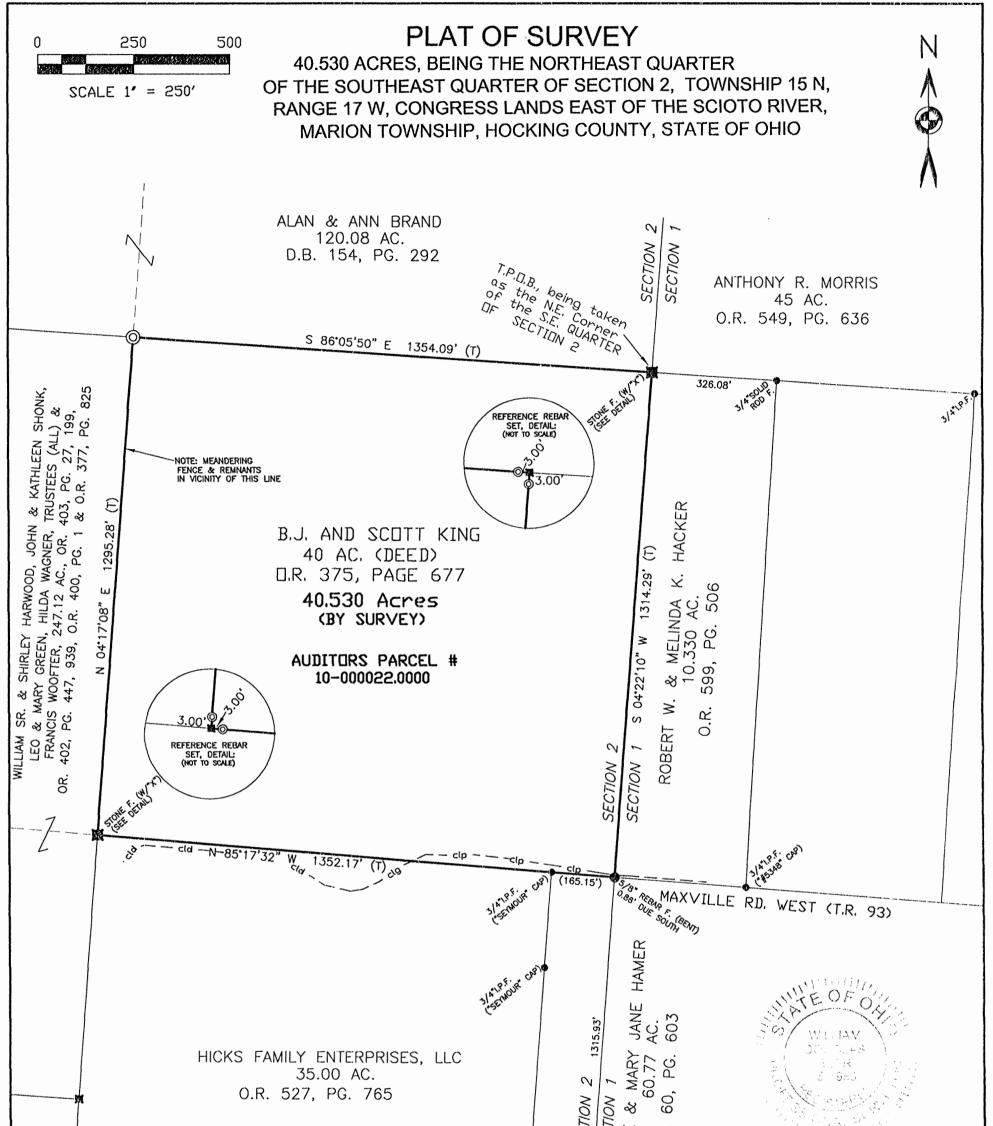
F.P. Strayer and Ruben Welty chainmen

Scale 2 chains = linch

•

•

Line .53 ch. stone come Fairfield Co. County Line 11. 81 ch. Hucking Co.



GEORGE SECT SEC7 0.R. · † APPROVED MATHEMATICALLY Hocking County Engineer's Office By: FN Date: M. 8 D. 11 Y. 2017 LEGEND: KORNELIA WRIGHT 696 CW = IRON PIN FOUND (3/4" or 5/8" REBAR as NOFED)= 5/8", 30" LONG, REBAR (W/ "B.L. SURVEYING, P.S. #7980",1.25" DIAM. PLASTIC CAP) SET 0 AC. PG. 6 Tax Maps 0 Numerous Adjoining Surveys (Recorded) 5.00 🕱 = STONE FOUND Monuments as shown on Survey = CENTERLINE of PAVEMENT Deeds as noted on Survey 197, = CENTERLINE of GRAVEL **Occupation Evidence** clg = CENTERLINE of DIRT --- cld clp = TOTAL LENGTH OF LINE MEASURED (T) è I hereby certify that this boundary survey was prepared from an actual NOTE: THIS SURVEY WAS PERFORMED WITHOUT THE BENEFIT OF A TITLE field survey conducted in May and June of 2017 and to the best of our SEARCH, SURVEY IS NOT INTENDED TO DEPICT ALL EASEMENTS THAT MAY BE APPURTENANT TO SUBJECT PROPERTY. Ο knowledge and belief is correct and that this plat was prepared in accordance with Ohio Administrative Code Chapter 4733-37 "Standards for Boundary Surveys". All monumentation is found or to be set as shown. All deed references refer to the Hocking County Recorder's Office, Hocking County, Ohio. Bearings are based on N 85° 17' 32" W, as shown hereon for the southerly line of the above 40 acre tract (40.530 acres by survey), as derived from GPS BENCHMARK LAND SURVEYING 3501 MANILA DRIVE William D. Beer observations, utilizing ODOT VRS and being based on the Ohio State Plane WESTERVILLE, OH (614) 794-9609 ~ Office bmlsurveying@yahoo.com Revised Date Coordinate System (South Zone), NAD '83 with an NSRS adjustment). Registered Professional Surveyor No. 7980

July 22, 2017, Revised July 28, 2017

DESCRIPTION OF A 40.530 ACRE TRACT

Situated in the Township of Marion, County of Hocking, State of Ohio, the Northeast Quarter of the Southeast Quarter of Section 2, Township 15 North, Range 17 West, Congress Lands East of the Scioto, being all of that 40 acre tract conveyed to B.J. and Scott King, Trustees in Official Record 375, Page 677, being 40.530 acres total (by Survey) and being more particularly described as:

Beginning at a stone found (with an "x" chisel mark) at the northeasterly corner of said 40 acres, said stone taken to be the northeast corner of the southeast quarter of said Section 2, the same being the southeasterly corner of that 120.08 acre tract conveyed to Alan and Ann Brand in Deed Book 154, Page 292, the southwesterly corner of that 45 acre tract conveyed to Anthony R. Morris in O.R. 549, Page 636 and the northwesterly corner of that 10.330 acre tract conveyed to Robert W. and Melinda K. Hacker in O.R. 599, Page 506;

Thence, from said TRUE PLACE OF BEGINNING, South 04°22'10" West, passing a rebar set for reference at a distance of 3.00 feet, a total distance of 1314.29 feet to the southeasterly corner of said 40 acres, the same being the southwesterly corner of said 10.330 acres, the northwesterly corner of that 60.77 acre tract of land conveyed to George and Mary Jane Hamer in O.R. 60, Page 603, the northeasterly corner of that 5.00 acre tract of land conveyed to Kornelia Wright in O.R. 197, Page 696, said point being referenced by a 5/8-inch rebar found 0.86 feet due south (and bent), said rebar being in the southerly side of the (meandering) pavement of Maxville Road West (T.R. 93), said corner being in the centerline of said Maxville Road West right-of-way;

Thence, North 85°17'32" West, with the southerly line of said 40 acres, with said centerline, with the northerly lines of said 5.00 acres and that 35.00 acre tract of land conveyed to the Hicks Family Enterprises, LLC in O.R. 527, Page 765, passing a ³/₄-inch iron pipe found (with "Seymour" cap) at a distance of 165.15 feet, passing a rebar set for reference at a distance of 1349.17 feet, a total distance of 1352.17 feet to a stone found (with an "x" chisel mark) at the southwesterly corner of said 40 acres, the same being the northwesterly corner of said 35.00 acres and being in the easterly line of that 247.12 acre tract conveyed to: William Sr. and Shirley Harwood, John and Kathleen Shonk, Leo and Mary Green, Hilda Wagner, Trustees (all); and Francis Woofter in: O.R. 403, Page 27, 199, O.R. 402, Page 447, 939, O.R. 400, Page 1 and O.R. 377, Page 825,

Thence; North 04°17'08" East, with the westerly line of said 40 acres and with an easterly line of said 247.12 acres, passing a rebar set for reference at a distance of 3.00 feet, a total distance of 1295.28 feet to a rebar set at the northwesterly corner of said 40 acres, the same being a northerly corner of said 247.12 acres and being in the southerly line of said 120.08 acres (Brand tract);

Thence; South 86°05'50" East, with the northerly line of said 40 acres and with the southerly line of said 120.08 acres, passing a rebar set for reference at a distance of 1351.09 feet, a total distance of 1354.09 feet to the TRUE PLACE OF BEGINNING.

Page Two (40.530 acres)

Containing 40.530 acres of land, subject to all easements, restrictions, and rights-of-way of record.

All rebars set are 5/8 inch, 30 inches long rebar (with "B.L. Surveying, P.S. #7980", 1.25 inch diameter plastic cap).

Bearings are based on North 85°17'32" West, as obtained by GPS observations for the southerly line of said 40 acre tract, based on Ohio State Plane Coordinate System, NAD '83 (with an NSRS adjustment) utilizing ODOT VRS.

This legal description is based upon an actual field survey, performed by and under the direct supervision of William D. Beer, P.S. #7980 in May and June of 2017.

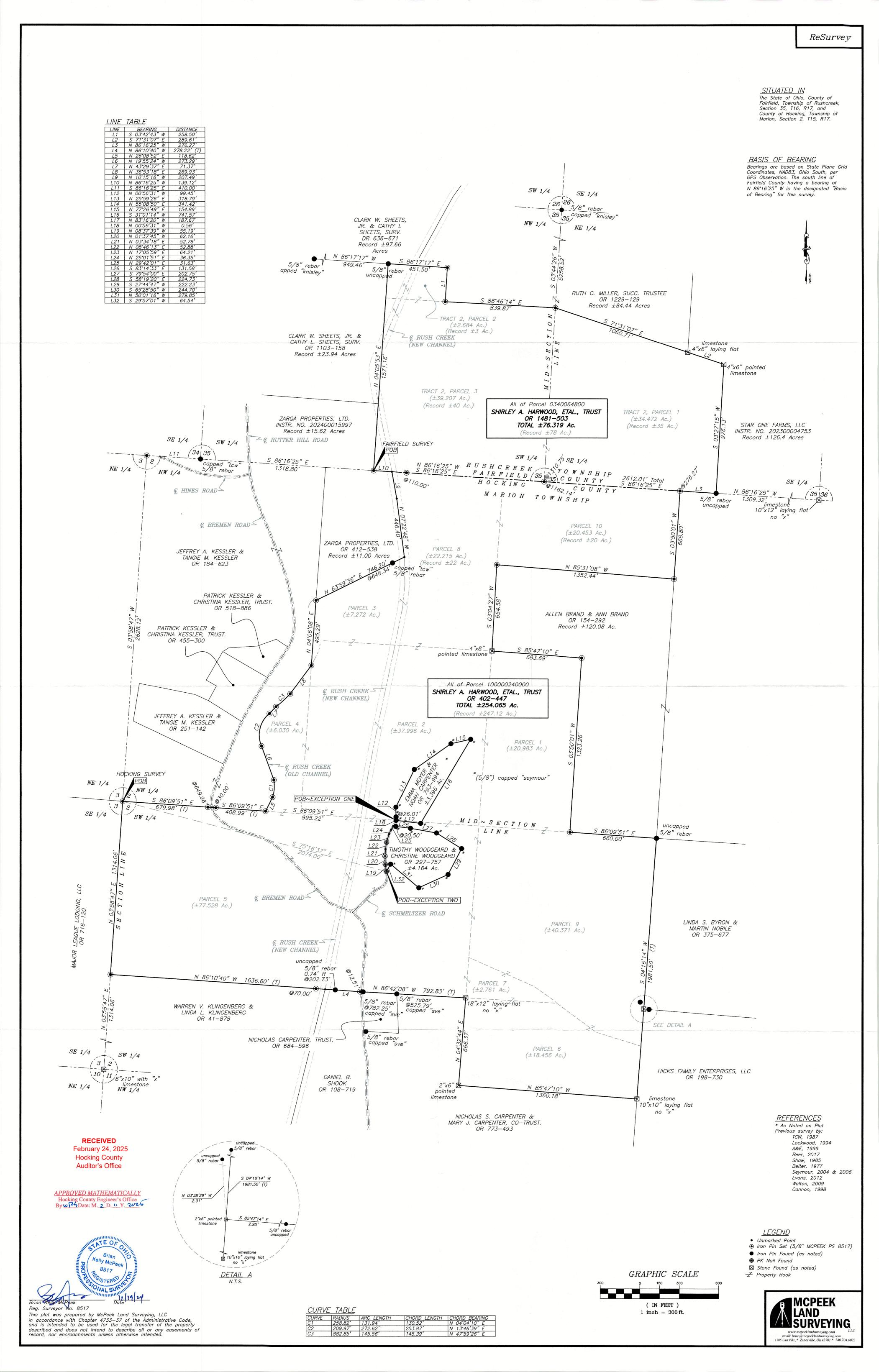
All deed references are to records of the Recorder's Office, Hocking County, Ohio.



Alund Au 1/31/11

William D. BeerDateRegistered Professional Surveyor No. 7980

APPROVED MATHEMATICALLY Hocking County Engineer's Office By: FN Date: M. & D. II. Y. 2017 CW





email: brian@mcpeeklandsurveying.com 1705 East Pike,* Zanesville, Oh 43701 * 740.704.6073

Shirley A. Harwood, Etal., Trust OR 402-447 All of: 100000240000 +/-254.065 Ac.

Situated in the State of Ohio, County of Hocking, Township of Marion, Section 2, T15, R17, being all of the lands now owned by Shirley A. Harwood, Etal., Trust as recorded in OR 402-447 (Parcel No.: 10000024000), more fully described as follows.

Beginning at an iron pin set at the northwest corner of the southwest quarter of said Section 2, thence with the mid-section the following two (2) courses:

- 1. S 86°09'51" E a distance of 679.98 feet to a point in the center of Breman Road, passing an iron pin set at 649.98 feet;
- S 86°09'51" E a distance of 408.99 feet to an iron pin set at the southeast corner of the lands now owned by Jeffrey A. Kessler & Tangie M. Kessler (OR 184-623), passing an iron pin set at 30.00 feet;

thence with the common line of said Kessler's lands and said Harwood, Etal., Trust's lands the following eight (8) courses:

- 1. N 26°08'52" E a distance of 118.62 feet to an iron pin set;
- 2. with a curve turning to the left with an arc length of 131.94 feet, with a radius of 258.82 feet, with a chord bearing of N 04°04'10" E, with a chord length of 130.52 feet to an iron pin set;
- 3. N 19°55'24" W a distance of 273.29 feet to an iron pin set;
- 4. with a curve turning to the right with an arc length of 272.62 feet, with a radius of 209.97 feet,
- with a chord bearing of N 13°46'39" E, with a chord length of 253.87 feet to an iron pin set;
- 5. N 43°29'37" E a distance of 71.37 feet to an iron pin set;
- 6. with a curve turning to the left with an arc length of 145.56 feet, with a radius of 882.85 feet, with a chord bearing of N 47°59'26" E, with a chord length of 145.39 feet to an iron pin set;
- 7. N 36°53'18" E a distance of 269.93 feet to an iron pin set;
- 8. N 04°06'08" E a distance of 495.29 feet to an iron pin set at the southwest corner of the lands now owned by Zarqa Properties, Ltd. (OR 412-538);

thence with the common line of said Harwood, Etal., Trust and Zarqa Properties, Ltd., the following three (3) courses:

- 1. N 63°59'36" E a distance of 746.20 feet to a point in the center of Rush Creek, passing an iron pin found (5/8" capped "tcw") at 646.34 feet;
- 2. with the center of said creek, N 07°22'48" W a distance of 446.40 feet to a point;
- 3. with the center of said creek, N 10°15'16" W a distance of 207.49 feet to a point on the north line of said Section 2, also being the common line of Hocking County and Fairfield County;

thence with said section line, S 86°16'25" E a distance of 2196.62 feet to an iron pin set at the northwest corner of the lands now owned by Allen Brand & Ann Brand (OR 154-292), passing an iron pins set at 110.00 feet and 1162.14 feet;

thence with the common line of said Brand & Brand and said Harwood, Etal., Trust's lands the following six (6) courses:

- 1. S 03°50'01" W a distance of 668.80 feet to an iron pin set;
- 2. N 85°31'08" W a distance of 1352.44 feet to an iron pin set;
- 3. S 03°04'27" W a distance of 654.58 feet to a stone found (4"x8" pointed limestone);
- 4. S 85°47'10" E a distance of 683.69 feet to an iron pin set;
- 5. S 03°50'01" W a distance of 1323.26 feet to an iron pin set;
- 6. S 86°09'51" E a distance of 660.00 feet to an iron pin found (5/8" uncapped) at the northwest corner of the lands now owned by Linda S. Byron & Martin Nobile (OR 375-677);

thence with the east line of said Harwood, Etal., Trust's lands S 04°16'14" W a distance of 1981.50 feet to a stone found (10"x10" limestone laying flat, no "x") at the northeast corner of the lands now owned by Nicholas S. Carpenter & Mary J. Carpenter, Co-Trust. (OR 773-493), passing a stone found (2"x6" pointed limestone) at 1295.30 feet that is referenced by and iron pin found (5/8") that bears, N 03°38'29" W a distance of 2.91 feet and an iron pin found (5/8") that bears, S 85°47'14" E a distance of 2.95 feet;

thence with the common line of said Carpenter, Co-Trust's lands and onto the north line of the lands now owned by Nicholas Carpenter, Trust. (OR 684-596) the following three (3) courses:

- 1. N 85°47'10" W a distance of 1360.18 feet to a stone found (2"x6" pointed limestone);
- 2. N 04°32'44" E a distance of 666.37 feet to a stone found (18"x12" limestone laying flat, no "x");
- 3. N 86°42'08" W a distance of 792.83 feet to a point in the center of said Bremen Road, being the northeast corner of the lands now owned by Daniel B. Shook (OR 108-719), passing iron pins found (5/8" capped sve) at 525.79 feet and 782.25 feet;

thence with the north line of said Shook's lands, N 86°10'40" W a distance of 278.22 feet to a point in the

center of said Rush Creek, being the northeast corner of the lands now owned by Warren V. Klingenberg & Linda L. Klingenberg (OR 41-878), passing an iron pin set at 12.51 feet and an iron pin found (5/8" uncapped) at 202.73 feet, right of line 0.74 feet;

thence with the north line of said Klingenberg's lands, N 86°10'40" W a distance of 1636.60 feet to an iron pin found on the west line of said Section 2, passing an iron pin set at 70.00 feet;

thence with the west line of said section, N 03°58'47" E a distance of 1314.06 feet to the place of beginning, containing a total of 261.625 acres, more or less.

EXCEPTING therefrom the above described 261.625 acre parcel is a parcel of land +/-3.396 acres conveyed to Emma Moyer & Noah Carpenter (OR 763-994) that is described as surveyed:

Beginning at an iron pin set at the northwest corner of the southwest quarter of said Section 2, thence S 86°09'51" E a distance of 2084.19 feet to a point to the principal place of beginning;

thence with the perimeter of said Carpenter's lands the following seven (7) courses:

- 1. N 00°56'31" W a distance of 99.45 feet to an iron pin found (5/8" capped seymour), passing an iron pin found (5/8" capped seymour) at 26.01 feet;
- 2. N 25°59'26" E a distance of 316.79 feet to an iron pin found (5/8" capped seymour);
- 3. N 55°08'50" E a distance of 341.42 feet to an iron pin found (5/8" capped seymour);
- 4. N 77°26'49" E a distance of 154.89 feet to an iron pin found (5/8" capped seymour);
- 5. S 31°01'14" W a distance of 741.57 feet to an iron pin found (5/8" capped seymour);
- 6. N 83°16'20" W a distance of 187.67 feet to an iron pin found (5/8" capped seymour);
- 7. N 00°56'31" W a distance of 0.56 to the place of beginning of said exception containing 3.396 acres more or less.

Also EXCEPTING therefrom the above described 261.625 acre parcel is a parcel of land +/-4.164 acres conveyed to Timothy Woodgeard & Christine Woodgeard (OR 297-757) that is described as surveyed:

Beginning at an iron pin set at the northwest corner of the southwest quarter of said Section 2, thence S 75°16'37" E a distance of 2074.00 feet to a pk nail found in the center of Schmeltzer Road, the principal place of beginning;

thence with the perimeter of said Woodgeard's lands the following fourteen (14) courses:

- 1. N 08°37'39" W a distance of 55.19 feet to a pk nail found;
- 2. N 01°37'45" W a distance of 62.16 feet to a pk nail found ;
- 3. N 03°34'18" E a distance of 52.76 feet to a point;
- 4. N 08°46'13" E a distance of 52.88 feet to a pk nail found;
- 5. N 17°05'59" E a distance of 64.21 feet to a point;
- 6. N 25°01'51" E a distance of 36.35 feet to a point;
- 7. N 29°42'01" E a distance of 31.63 feet to a point;

Auditor's Office

- 8. S 83°14'33" E a distance of 131.58 feet to an iron pin found (5/8" capped seymour), passing an iron pin found (5/8" capped seymour) at 20.50 feet;
- 9. S 79°54'00" E a distance of 202.75 feet to an iron pin found (5/8" capped seymour);
- 10. S 58°19'20" E a distance of 224.73 feet to an iron pin found (5/8" capped seymour);
- 11. S 27°44'47" W a distance of 222.23 feet to an iron pin found (5/8" capped seymour);
- 12. S 65°28'50" W a distance of 244.70 feet to an iron pin found (5/8" capped seymour);
- 13. N 50°01'16" W a distance of 279.85 feet to an iron pin found (5/8" capped seymour);
- 14. S 29°57'01" W a distance of 64.54 feet to the place of beginning of said exception containing 4.164 acres more or less.

After exceptions, containing a total of 254.065 acres more or less, subject to all legal highways and easements of record.

All bearings described herein are based on the Ohio State Plane Grid Coordinates, NAD83, Ohio South per GPS Observation. The south line of Farfield County having a bearing of N 86°16'25" W is the designated "Basis of Bearing" for this survey.

All iron pins set are 5/8 inch by 30 inch steel rebar with plastic identification caps marked MCPEEK PS8517.

The above described 254.065 acre parcel is based on a field survey made by Brian K. McPeek, PS 8517 of McPeek Land Surveying, LLC on December 19th, 2025.

2025. EOFOHIO Date 12/19/24 Brian Brian Kelly McReek, PS 8517 Kelly McPee 8517 SSIONA The second second RECEIVED February 24, 2025 **Hocking County**

APPROVED MATHEMATICALLY Hocking County Engineer's Office By: WCS Date: M. 2 D. 11 Y. 2025