Survey of a 2.00 Acre Tract Part of Section 26, Township 15, Range 17 Township of Marion, County of Hocking, State of Ohio

Deed Reference: Deed Volume 215, Page 359 & Deed Volume 126, Page 695 For: Michael & Debra Dorris Basis of Bearing: the South line of References: Section 26 as North 90' 00'00" East Roberta Walls County Tax Maps Deed Volume 215 Record Surveys from County Engineers Map Room Page 359 Existing Field Monumentation Prior Deed: Existing Roadway Deed Volume 126 Public Deed Records As Noted Leaend: Page 695 Rebar or Solid Iron Pin Found N 90'00'00" E 304.23" Roberta Walls O Rebar with Plastic ID Cap # 7527 Set Deed Volume 215 Page 359 Roberta Walls Deed Volume 215 Prior Deed Page 359 Deed Volume 126 87120 SF. Prior Deed: 2.00 AC. 1004 500, 3001 Deed Volume 126 Page 695 Rebar set. 1 inch = 100 feet N 9000F00" W Existing Gravel Driveway to Walls residence 76.85 Mann Rd. (Twp. Rd. # 104) Traveled Pavement Mann Rd. (Twp Rd. # 104) 132.26 Section 26 304.23 Section 35 1277.26* N 90'00'00" Begin Description/, Repar found at Rebar with Rebar with cap found base of stone cap found SW corner of the True Point of Beginning C. Souders SE quarter Section 26 Deed Volume 211 Page 537 T. & M. Norris OR14-890 I certify that this drawing represents an actual field survey performed under my direct supervision in July, 1995. Approved Mathematically H.& R. Souders Deed Volume 83 DUNNING Page 592 Dunning Land Surveying SUBDIVISION REGULATIONS WARRED 3080 Bauman Hill Rd. PENDING HEALTH DEPT APPEAL (AL Lancaster, Ohio 43130 R-30-95 Gary Lee Dinning (614) 653-4772 * Fax (614) 653-4776 Ohio Registered Land Surveyor # 7527

Dunning Land Surveying

Description of a 2.00 acre tract

Situated in the State of Ohio, County of Hocking, Township of Marion; a part of Section 26, Township 15, Range 17, also a part of land conveyed to Roberta Walls in Deed Volume 215, Page 359 and Deed Volume 126, Page 695, said premises being more particularly described as follows:

Beginning for reference at a rebar found at the base of a stone at the southwest corner of the southeast quarter of said Section 26; said rebar also being the southwesterly corner of an 18.50 acre tract conveyed to Roberta Walls in Deed Volume 215, Page 359, said 18.50 acres also being reference in Deed Volume 126, Page 695

thence along the south line of said section North 90 degrees 00 minutes 00 seconds East a distance of 76.85 feet to a rebar set south of the traveled pavement of Mann Rd. (Twp. Rd. # 104), said rebar being the True Point of Beginning for the herein described tract;

thence North 17 degrees 20 minutes 36 seconds East a distance of 300.00 feet to a rebar set;

thence North 90 degrees 00 minutes 00 seconds East a distance of 304.23 feet to a rebar set;

thence South 17 degrees 20 minutes 36 seconds West a distance of 300.00 feet to a rebar set in the South line of said Section 26, also being the north line of Section 35, said rebar is south of the present traveled pavement of Mann Rd. (Township Rd. # 104) passing a rebar set on line at 103.46 feet;

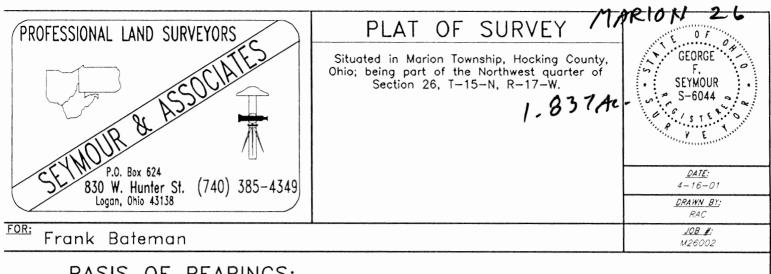
thence along the south line of Section 26, North 90 degrees 00 minutes 00 seconds West a distance of 304.23 feet to the True Point of Beginning, passing a rebar found on line at 132.26 feet;

Containing 2.00 acres more or less and subject to all legal conditions and easements of record. The basis of bearing for this description is the South line of Section 26 as North 90 degrees 00 minutes 00 seconds East per previous survey and deed record. This description is based on an actual field survey performed by Gary Lee Dunning, Ohio Registered Land Surveyor # 7527 in July, 1995 and considered an integral part hereof. All deed references are to the public deed records of Hocking County.

Approved Mathematically
Hocking County Engineer's office
By FFN Date B-30-45

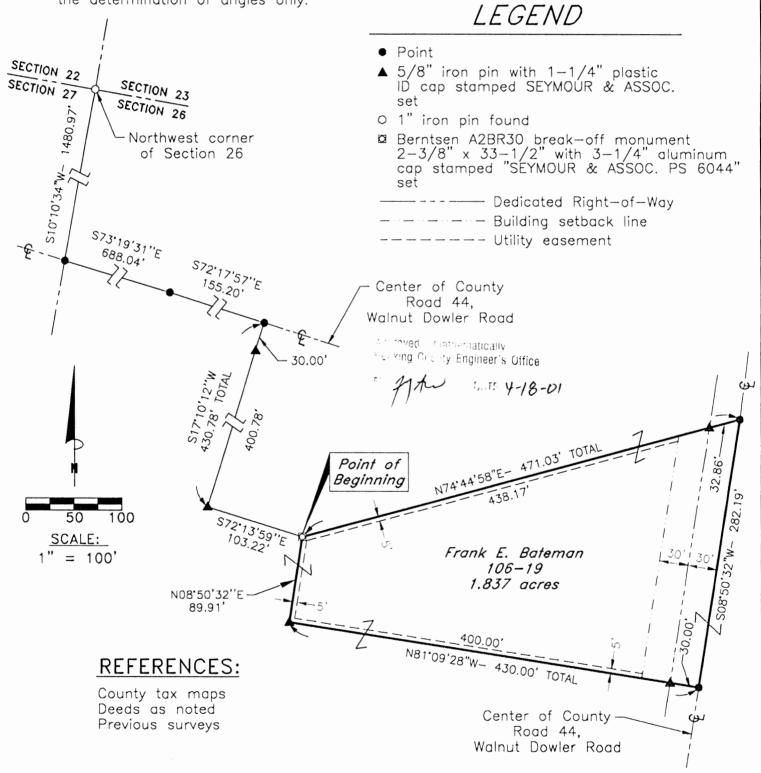
SUBDIVISION REGULATIONS WAIVED PENDING MEALTH TO THE THE B-30-95

3080 Bauman hill Rd. 43130 * Phone (614) 653-4772 * Fax (614) 653-4776



BASIS OF BEARINGS:

Bearings derived from monumentation found on the West line of Section 26 as bearing South 10 degrees 10 minutes 34 seconds West and are for the determination of angles only.



HEREBY CERTIFY THAT THIS PLAT WAS PREPARED FROM AN ACTUAL FIELD SURVEY OF THE PREMISES IN \cancel{HUGUST} OF 2000 and from existing public records and that said plat correctly shows the limits of the parcel to be conveyed.

THIS CERTIFICATION WAS MADE BY ME ON THIS 16 DAY OF APRIL , 2001.

SEYMOUR P

OHIO PROFESSIONAL SURVEYOR NO. 6044

morn

©2001 SEYMOUR & ASSOCIATES

Being a part of the tract of land that is now or formerly in the name of Frank E. Bateman as recorded in Deed Book 106 at page 19, Hocking County Recorder's Office, said tract being situated in the Northwest quarter of Section 26, T15N, R17W, Marion Township, Hocking County, State of Ohio, and being more particularly described as follows:

Beginning for reference at a 1" iron pin found on the Northwest corner of Section 26;

Thence along the West line of Section 26, South 10 degrees 10 minutes 34 seconds West a distance of 1,480.97 feet to a point;

Thence leaving said section line, South 73 degrees 19 minutes 31 seconds East a distance of 688.04 feet to a point;

Thence South 72 degrees 17 minutes 57 seconds East a distance of 155.20 feet to a point;

Thence South 17 degrees 10 minutes 12 seconds West, passing through a 5/8" X 30" iron pin with a plastic identification cap set at 30.00 feet, going a total distance of 430.78 feet to a 5/8" X 30" iron pin with a plastic identification cap set;

Thence South 72 degrees 13 minutes 59 seconds East a distance of 103.22 feet to a Berntsen A2BR30 break-off monument 2-3/8" X 33-1/2" with 3-1/4" aluminum cap stamped "Seymour & Associates, P.S. 6044" set for the principle place of beginning of the tract herein described;

Thence North 74 degrees 44 minutes 58 seconds East, passing through a 5/8" X 30" iron pin with a plastic identification cap set at 438.17 feet, going a total distance of 471.03 feet to a point in the center of Walnut Dowler Road, County Road 44;

Thence along the center of County Road 44, South 08 degrees 50 minutes 32 seconds West a distance of 282.19 feet to a point;

Thence leaving the center of said road, North 81 degrees 09 minutes 28 seconds West, passing through a 5/8" X 30" iron pin with a plastic identification cap set at 30.00 feet, going a total distance of 430.00 feet to a 5/8" X 30" iron pin with a plastic identification cap set;

Thence North 08 degrees 50 minutes 32 seconds East a distance of 89.91 feet to the principle place of beginning containing 1.837 acres, more or less, and subject to the dedicated right-of-way of County Road 44 and all easements and set back lines as shown on the attached plat and made a part hereof.

All 5/8" X 30" iron pins with plastic identification caps set are stamped "Seymour & Associates".

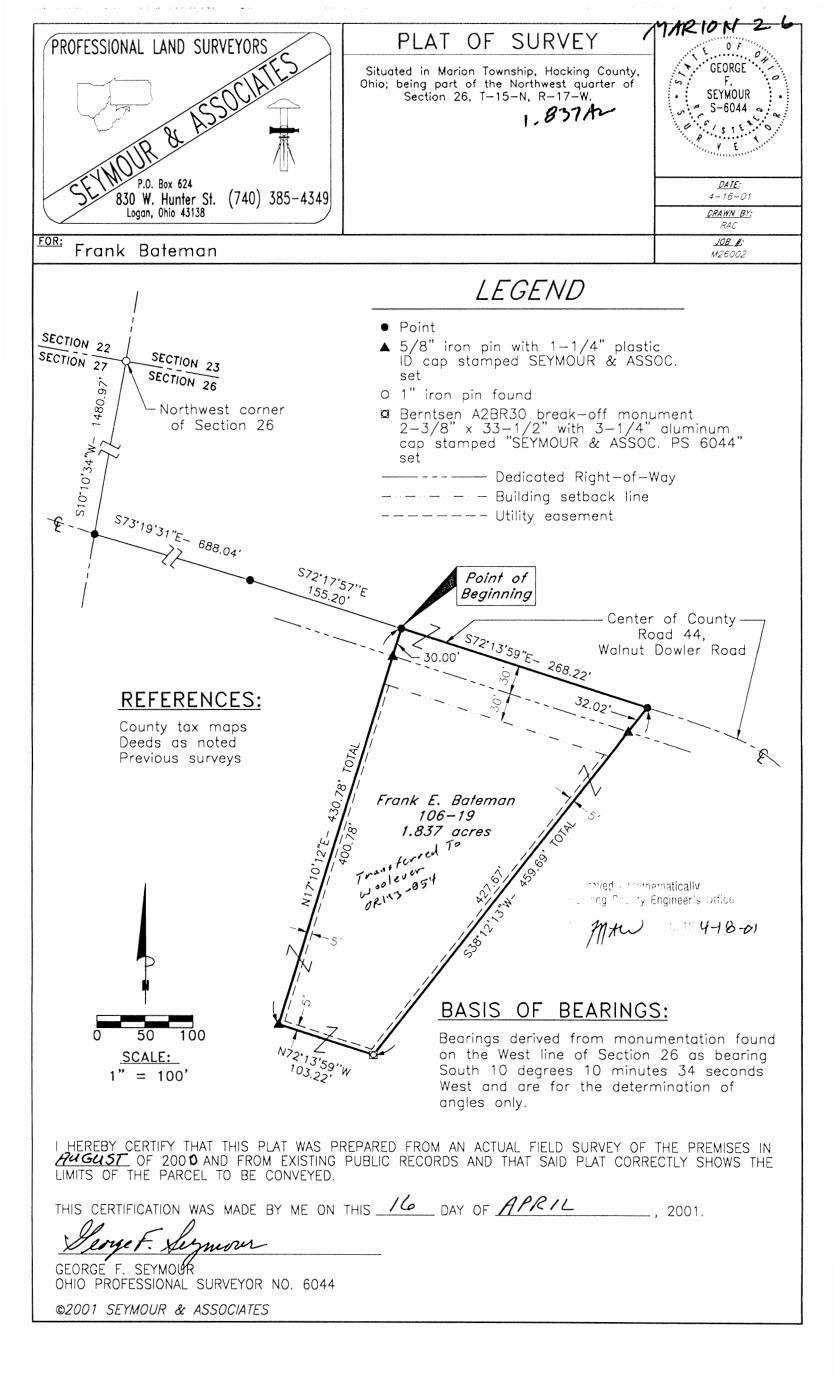
The bearings used in the above described tract were based on monumentation found on the west line of Section 26 as bearing, South 10 degrees 10 minutes 34 seconds West and are for the determination of angles only.

The above described tract was surveyed by George F. Seymour, Ohio Professional Surveyor No. 6044, in August of 2000.

An roved - Mathematically \$\mathfrak{F}\$ Eucking County Engineer's Office

* PONDING TRACT RECORDED as a FUTURE SUBDIV.





Being a part of the tract of land that is now or formerly in the name of Frank E. Bateman as recorded in Deed Book 106 at page 19, Hocking County Recorder's Office, said tract being situated in the Northwest quarter of Section 26, T15N, R17W, Marion Township, Hocking County, State of Ohio, and being more particularly described as follows:

Beginning for reference at a 1" iron pin found on the Northwest corner of Section 26;

Thence along the West line of Section 26, South 10 degrees 10 minutes 34 seconds West a distance of 1,480.97 feet to a point;

Thence leaving said section line, South 73 degrees 19 minutes 31 seconds East a distance of 688.04 feet to a point;

Thence South 72 degrees 17 minutes 57 seconds East a distance of 155.20 feet to a point being the principle place of beginning of the tract herein described, said point being in the center of Walnut Dowler Road, County Road 44;

Thence continuing along the center of said road, South 72 degrees 13 minutes 59 seconds East a distance of 268.22 feet to a point;

Thence leaving the center of said road, and with a new line through the grantor's land, South 38 degrees 12 minutes 13 seconds West, passing through a 5/8" X 30" iron pin with a plastic identification cap set at 32.02 feet, going a total distance of 459.69 feet to a Berntsen A2BR30 break-off monument 2-3/8" X 33-1/2" with 3-1/4" aluminum cap stamped "Seymour & Associates, P.S. 6044" set;


Thence North 72 degrees 13 minutes 59 seconds West a distance of 103.22 feet to a 5/8" X 30" iron pin with a plastic identification cap set;

Thence North 17 degrees 10 minutes 12 seconds East, passing through a 5/8" X 30" iron pin with a plastic identification cap set at 400.78 feet, going a total distance of 430.78 feet to the principle place of beginning containing 1.837 acres, more or less, and subject to the dedicated right-of-way of County Road 44 and all easements and set back lines as shown on the attached plat and made a part hereof.

All 5/8" X 30" iron pins with plastic identification caps set are stamped "Seymour & Associates".

The bearings used in the above described tract were based on monumentation found on the west line of Section 26 as bearing, South 10 degrees 10 minutes 34 seconds West and are for the determination of angles only.

The above described tract was surveyed by George F. Seymour, Ohio Professional Surveyor No. 6044, in August of 2000.





5

PLAT SHOWING

SURVEY OF A 10.1099 ACRE TRACT

FOR THOMAS AND BEVERLY TRAVIS

150

200

100

BEING PART OF A 21.84 ACRE TRACT

D.V. 196, PG. 161, IN THE SOUTHWEST

REAL ESTATE DESCRIPTION WORKSHEET

FROM:	Thomas and Beverly	Travis

TO:

The following real estate situated in the County of Hocking-in-the State of Ohio and in the Township of Marion and being bounded and described as follows;

Being part of a 21.84 acre tract, D. V. 196, page 161, in the southwest quarter of Section 26, T15, R17, Congress Lands, and being more particularly described as follows;

Beginning at a stone found on the South line of Section 26, said stone marking the most Southwesterly corner of a 4.22 acre tract, D.V. 90, 578, and being the principal place of beginning of the tract herein to be described;

Thence North 89 degrees 38 minutes 15 seconds West 642.82 feet with the South line of said Section 26 line to a iron pipe found;

Thence North 0 degrees 00 minutes 00 seconds East 210.40'leaving said South line of Section 26 to a 5/8" rebar set with plastic I.D. cap;

Thence North 85 degrees 35 minutes 08 seconds East 751.74 feet to a 5/8" rebar set with plastic I.D. cap;

'Thence South 14 degrees 05 minutes 57 seconds East 198.20 feet to an iron found, passing a 5/8" rebar found at 85.37 feet;

Thence South 83 degrees 48 minutes 00 seconds West 139.80 feet to iron pipe found;

Thence South 13 degrees 50 minutes 00 seconds West 66.94 feet to the principal place of beginning, containing 4.1099 acres

Basis of Bearings: 1957 Survey by Paul Dumond

This description was prepared from an actual survey performed by James R. Cartwright, Ohio Registered Surveyor # 7486.

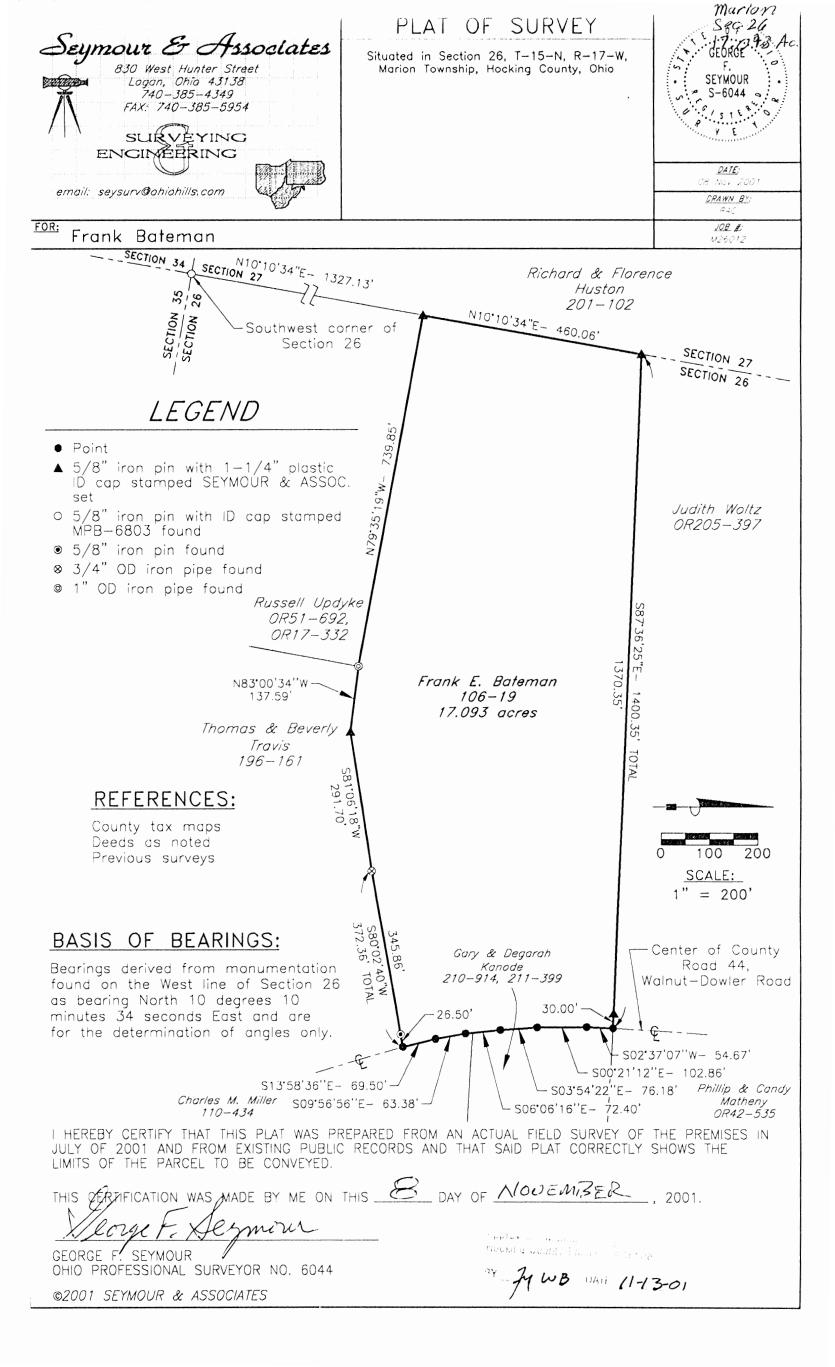
1119d - Mathematically

Ju Ht DATE 2-/2-01

CONDITIONAL APPROVAL/ TRANSFER Not to be used as separate building site or transferred as an independent parcel in the future without Planning Commission and/or Health Department approval

MED CAPTINDICHT DATE

OHIO REGISTERED SURVEYOR # 7486



Being a part of the tract of land that is now or formerly in the name of Frank E. Bateman, as recorded in Deed Book 106 at page 19, Hocking County Recorder's Office, said tract being a part of the Southwest quarter of Section 26, T15N, R17W, Marion Township, Hocking County, State of Ohio, and being more particularly described as follows:

Beginning at a 5/8" X 30" iron pin with a plastic identification cap set on the West line of Section 26 from which an iron pin with a plastic identification cap stamped "MPB-6803" found at the Southwest corner of Section 26, bears, South 10 degrees 10 minutes 34 seconds West a distance of 1,327.13 feet;

Thence along the West line of Section 26, North 10 degrees 10 minutes 34 seconds East a distance of 460.06 feet to a 5/8" X 30" iron pin with a plastic identification cap set on the Southwest corner of a tract as recorded in Official Record 205 at page 397;

Thence leaving the West line of Section 26, and along the South line of said tract, South 87 degrees 36 minutes 25 seconds East, passing through a 5/8" X 30" iron pin with a plastic identification cap set at 1,370.35 feet, going a total distance of 1,400.35 feet to a point in the center of Walnut-Dowler Road, County Road 44, and the Southeast corner of the tract as recorded in Official Record 205 at page 397;

Thence along the center of County Road 44, the following six courses:

- 1. South 02 minutes 37 minutes 07 seconds West a distance of 54.67 feet to a point;
- 2. South 00 degrees 21 minutes 12 seconds East a distance of 102.86 feet to a point;
- 3. South 03 degrees 54 minutes 22 seconds East a distance of 76.18 feet to a point;
- 4. South 06 degrees 06 minutes 16 seconds East a distance of 72.40 feet to a point;
- 5. South 09 minutes 56 minutes 56 seconds East a distance of 63.38 feet to a point, and;
- 6. South 13 degrees 58 minutes 36 seconds East a distance of 69.50 feet to a point;

Thence leaving the center of County Road 44, and along the grantor's South line, South 80 degrees 02 minutes 40 seconds West, passing through a 5/8" iron pin found at 26.50 feet, going a total distance of 372.36 feet to a ¾" iron pipe found;

Thence continuing along the grantor's South line, South 81 degrees 06 minutes 18 seconds West a distance of 291.70 feet to a 5/8" X 30" iron pin with a plastic identification cap set;


Thence continuing along the grantor's South line, North 83 degrees 00 minutes 34 seconds West a distance of 137.59 feet to a 1" iron pipe found;

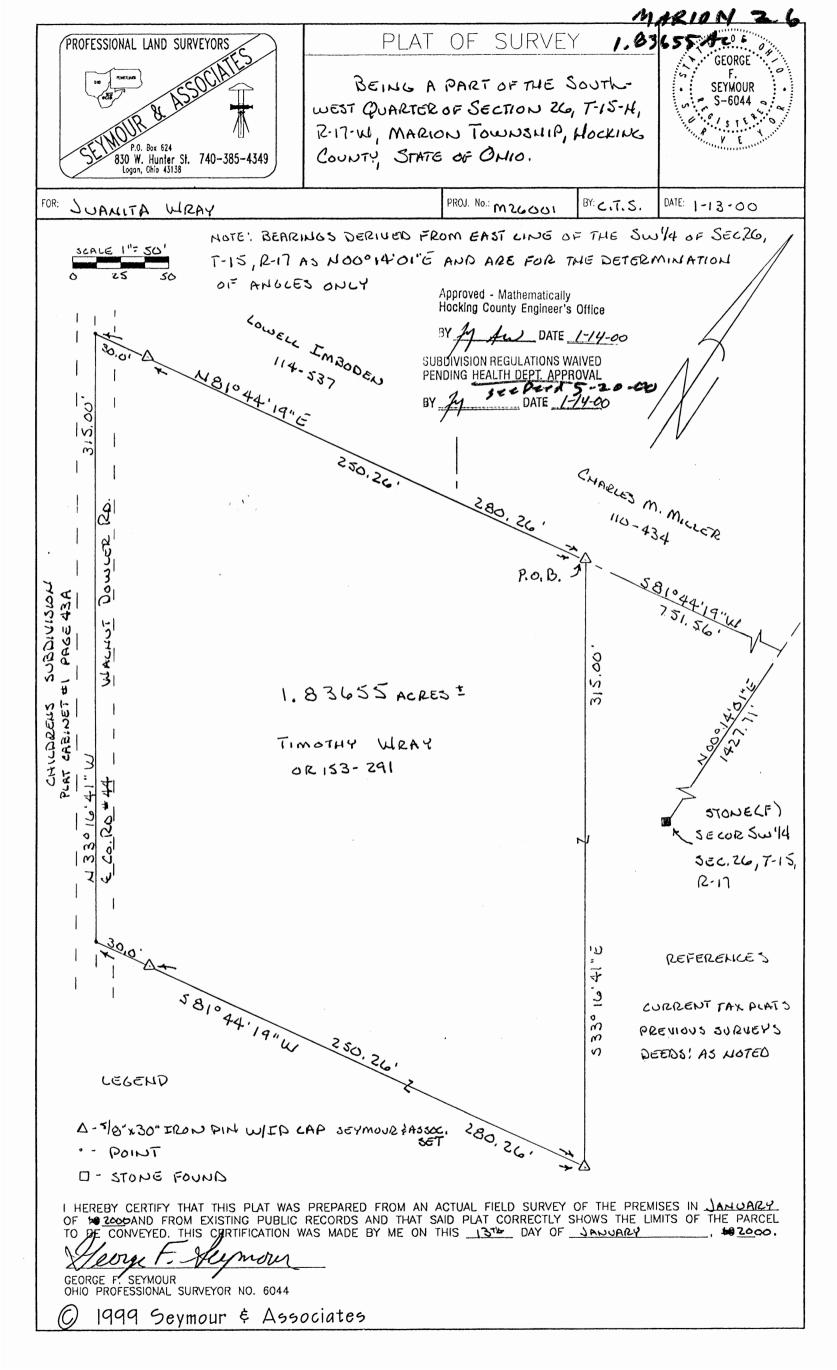
Thence continuing along said line, North 79 degrees 35 minutes 19 seconds West a distance of 739.85 feet to the point of beginning containing 17.093 acres, more or less, and subject to the right-of-way of County Road 44 and all easements of record.

All 5/8" X 30" iron pins with plastic identification caps set are stamped "Seymour & Associates".

The bearings used in the above described tract were based on monumentation found on the West line of Section 26 as bearing, North 10 degrees 10 minutes 34 seconds East and are for the determination of angles only.

The above described tract was surveyed by George F. Seymour, Ohio Professional Surveyor No. 6044, in July of 2001.





Being a part of the tract of land that is now or formerly in the name of Tomothy Wray as recorded in Official Record 153 at page 291, Hocking County Recorder's Office, said tract being situated in the southwest quarter of Section 26, T15N, R17W, Marion Township, Hocking County, State of Ohio, and being more particularly described as follows:

Beginning for reference at a stone found on the southeast corner of the southwest quarter of Section 26, T15N, R17W;

Thence North 00 degrees 14 minutes 01 seconds East a distance of 1,427.71 feet to a point;

Thence along the grantor's north line, South 81 degrees 44 minutes 19 seconds West a distance of 751.56 feet to a 5/8" X 30" iron pin with a plastic identification cap set for the principle place of beginning of the tract herein described;

Thence leaving the grantor's north line, South 33 degrees 16 minutes 41 seconds East a distance of 315.00 feet to a 5/8" X 30" iron pin with a plastic identification cap set;

Thence South 81 degrees 44 minutes 19 seconds West passing through a 5/8" X 30" iron pin with a plastic identification cap set at 250.26 feet, going a total distance of 280.26 feet to a point in the center of Walnut-Dowler Road, County Road 44;

Thence along the center of said road, North 33 degrees 16 minutes 41 seconds West a distance of 315.00 feet to a point being the grantor's northwest corner;

Thence leaving the center of said road, and along the grantor's north line, North 81 degrees 44 minutes 19 seconds East passing through a 5/8" X 30" iron pin with a plastic identification cap set at 30.00 feet, going a total distance of 280.26 feet to the point of beginning containing 1.83655 acres, more or less, and subject to the right-of-way of County Road 44 and all easements of record.

All 5/8" X 30" iron pins with plastic identification caps set are stamped "Seymour & Associates".

The bearings used in the above described tract were based on the east line of the southwest quarter of Section 26 as bearing, North 00 degrees 14 minutes 01 seconds East and are for the determination of angles only.

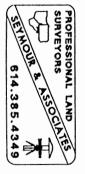
The above described tract was surveyed by George F. Seymour, Ohio Professional Surveyor No. 6044, in January of 2000.

approved - Mathematically Hocking County Engineer's Office

1 tw DATE 174-00

JUBDIVISION REGULATIONS WAIVED

BY A GEODATE 1-14-00



Sec. 26 0,8072 Ac. BEING A PART OF THE RELA OF SEC. 26, MARTON TOUR, TITEL, QUITW, HORIXCO, OLIO BY LO CLIPPE BAY ENVIRONDE CONTO STOWN CAST INS OF TEX Pursu's SC" A'ZI"W RESERVACES: CONTY YOU DATE SUEVISYS OF RECURS DESON CAS MONEY E. SM. KUPMER VOL. 213, 86,34 ングな、プランシングでのアスタン人 02.96,56,681 VIX. 151, 5C. 433 .8072 Ac F. OF YOU. 8.563) 24.71 MAZZIFIA (ceases: 1"=vas) 0= 5/2 (2) WET WORE "CEX' CF) W/1/4" F. BACEMAN ECON-SERIN CENTURE dos CHE VOL. 202 96,563 @ = 45 200 Com com cop = @ Approved - Mathematically CAD 500000 "5-6650" Hocking County Engineer's Office 0 = 78" - 2001 PIN(2) W/2" BY JULIE DATE 11-16-04 devine do de muse CONDITIONAL APPROVAL/ 5-6241" TRANSFER Not to be used as separate building site or D. TAYLOR transferred as an independent parcel in the future without 08.173.56.323 Planning Commission and/or OR. 197, 96, 673 Health Department approval SE COR OF THE 12 OF WE NEW OF SEC. 26, TISU RITH のなく、つけるうししとというとのできるので مديج , C. _ (1/~16.0a) OHO RELEVENCES ONO ののかっつく人として

Morion Tup.

DESCRIPTION OF SURVEY FOR MR. DAVE TAYLOR

Being a part of the tract of land described in Vol. 202, Pg. 563, Hocking Co. Deed Records, situated in the E 1/2 of the NE 1/4 of Sec. 26, Marion Twp., T-15N, R-17W, Hocking Co., Ohio and being more particularly described as follows:

Beginning at a point on the east line of Sec. 26 from which a 5/8" iron pin with a 2"aluminum I.D. cap stamped "S-6044" found on the SE corner of said E 1/2 of the NE 1/4 bears S 6 degrees 14' 21" W a distance of 319.55 ft.;

Thence, with a new line, N 70 degrees 20' 32" W, passing an iron pin set at 4.58 ft., going a total distance of 214.71 ft. to an iron pin found on the southeasterly corner of the 6.9205 Ac. tract described in O. R. Vol. 96, Pg. 681;

Thence, with the east line of said 6.9205 Ac. tract, N 27 degrees 59' 33" E, passing an iron pin found at 200.27 ft., going a total distance of 218.28 ft. to a point in the center of Twp. Rd. No. 32;

Thence, with the centerline of said Twp. road, S 56 degrees 42' 48" E a distance of 143.66 ft. to a point on the east line of Sec. 26;

Thence, with said east line, S 6 degrees 14' 21" W, passing an iron pin set at 20.00 ft., going a total distance of 187.23 ft. to the place of beginning, containing 0.8072 acre, more or less, and being subject to the right-of-way of Twp. Rd. 32 and all valid easements.

Cited bearings are based on the east line of Sec. 26 and running S 6 degrees 14' 21" W.

All iron pins described as being set are 5/8" X 30" with a 1 1/4" I.D. cap stamped "M.P.B. S-6803".

All iron pins described as being found, unless otherwise noted, are 5/8" with a 1 1/4" I.D. cap stamped "S-6650".

The above description is the result of an actual survey made by Michael P. Berry, Ohio Registered Surveyor No. 6803, on November 13, 2004.

Approved - Mathematically Hocking County Engineer's Office

BY 97 WB WATE 11-16-01

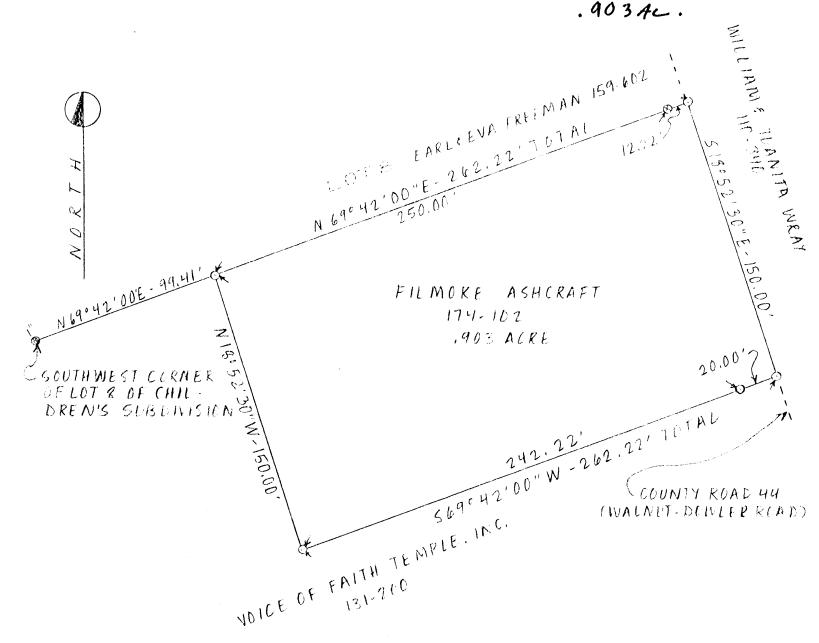
CONDITIONAL APPROVAL/ TRANSFER Not to be used as separate building site or transferred as an independent parcel in the future without Planning Commission and/or Health Department approval

Michael P. Berky

SURVEY PLAT OF .903 ACRE TRACT FOR FILMORE ASHCRAFT

Situated in Marion Township, Hocking County, Ohio; being part of the Southwest quarter of Section 26, Township 15, Range 17.

**ARION 26



 $\frac{\text{SCALE}}{1" = 50!}$

LEGEND

- Iron pipe found
- ⊗ 5/8" Iron pin found
 - 5/8" Iron pin with 1¼" plastic I.D. cap set

REFERENCES

Tax maps
Deed descriptions
Previous surveys
Existing monumentation
Platted subdivision
Existing public road

Registered Surveyor No. 6344

REFERENCE BEARING

South line of Lot 8 of Childrens Subdivision as N 69042'00" $\rm E_{\bullet}$

I hereby certify that an actual survey was made under my supervision of the premises shown hereon on the 2nd of October 1985 and that the plat is a correct representation of the premises as described by said survey.

LARRY P.
GERSTNER
S 6 3 4 4

Approved - Mathematically
Hocking County Engineer's and
By FV Data 10-2-85

Survey by:

EARTH WORKS - Surveying, Engineering & Construction 119 West Main Street, Logan, Ohio 43138 385-4260

Situated in Marion Township, Hocking County, Ohio; being part of the Southwest quarter of Section 26, Township 15, Range 17; and being more particularly described as follows:

Commencing for reference at a 1" iron pipe found at the Southwest corner of Lot 8 of the Childrens Subdivision as recorded in Plat Book C, Page 22, Hocking County Recorder's Office; thence with the South line of said Lot 8 North 69 degrees 42 minutes 00 seconds East a distance of 99.41 feet to a 5/8" iron pin set and being the point of Beginning of the tract of land to be described; thence continuing with the South line of said Lot 8 North 69 degrees 42 minutes 00 seconds East a distance of 262.22 feet to a 5/8" iron pin set in the center of County Road 44, Walnut-Dowler Road, and passing a 5/8" iron pin found at the Southeast corner of said Childrens Subdivision at a distance of 250.00 feet; thence with the center of said County Road 44 South 18 degrees 52 minutes 30 seconds East a distance of 150.00 feet to a 5/8" iron pin set; thence leaving said County Road 44 South 69 degrees 42 minutes 00 seconds West a distance of 262.22 feet to a 5/8" iron pin set and passing a 5/8" iron pin set at a distance of 20.00 feet; thence North 18 degrees 52 minutes 30 seconds West a distance of 150.00 feet to the point of beginning containing .903 acres more or less, subject to the public easement of said County Road 44 and any private easements of record.

The above .903 acre survey is intended to describe all of a tract of land deeded to Filmore Ashcraft, deed reference Volume 174, Page 102, Hocking County Recorder's Office. This survey was based upon information obtained from tax maps, deed descriptions, previous surveys, existing monumentation, a platted subdivision and an existing public road. The reference bearing for this survey is the South line of Lot 8 of Childrens Subdivision as North 69 degrees 42 minutes 00 seconds East. All iron pins set by this survey are capped by a 1-1/4" plastic identification cap. The above described property was surveyed by Larry P. Gerstner, Ohio Registered Surveyor No. 6344, on October 2, 1985.



Survey by:

EARTH WORKS - Surveying, Engineering, and Construction 119 West Main Street, Logan, Ohio 43138 385-4260

Approved - Mathematically Hocking County Engineer

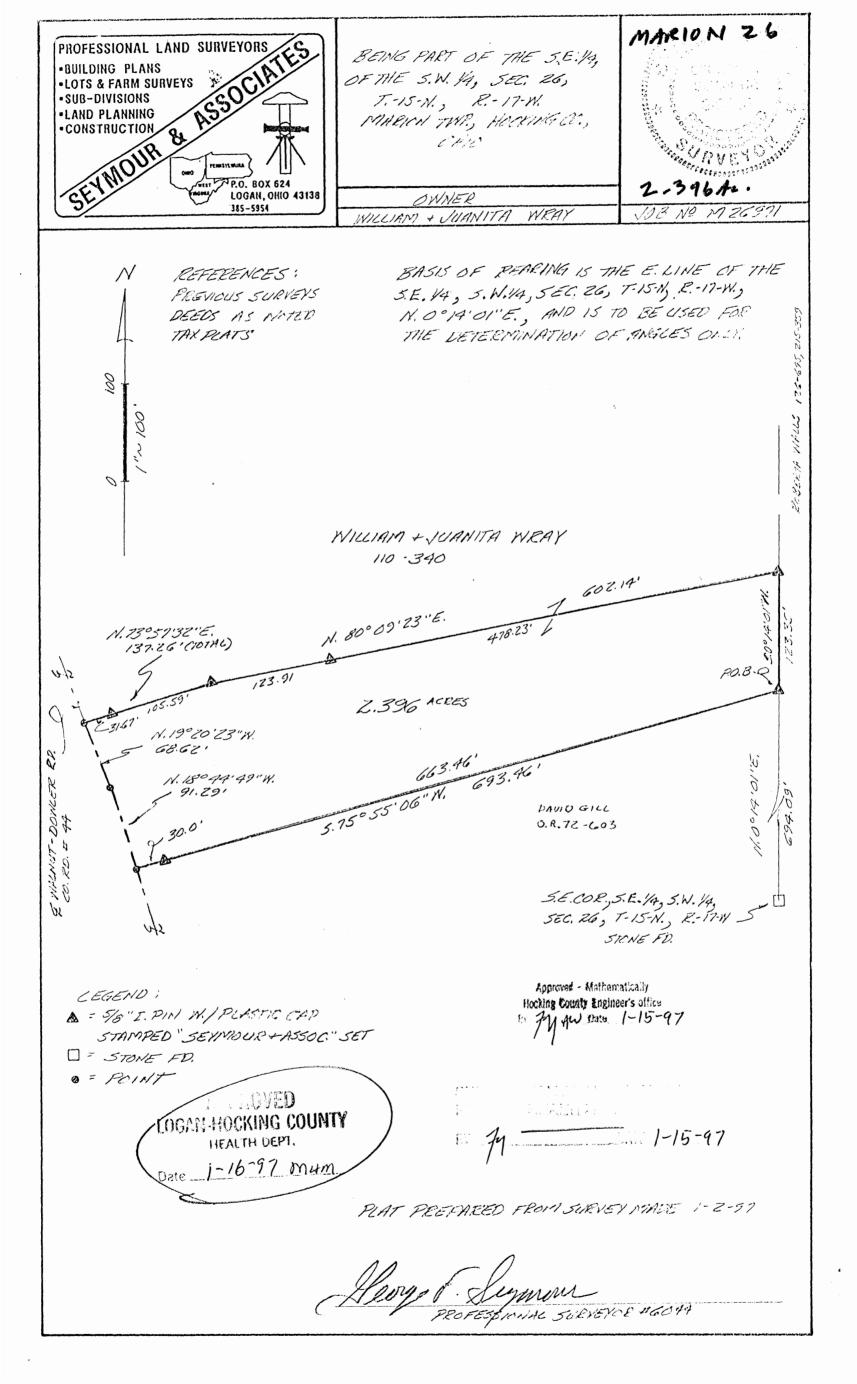
By A FN Date 10-2-85

THIS PAGE LEFT BLANK

INTENTIONALLY

THIS PAGE LEFT BLANK

INTENTIONALLY



Being a part of the tract of land that is now or formerly in the name of William and Juanita Wray as recorded in Deed Book 110 at page 340, Hocking County Recorder's Office, said tract being part of the southeast quarter of the southwest quarter of Section 26, T15N, R17W, Marion Township, Hocking County, State of Ohio, and being more particularly described as follows:

Beginning at a 5/8" X 30" iron pin with a plastic identification cap set on the grantor's southeast corner and the east line of the southeast quarter of the southwest quarter of Section 26 from which a stone found on the southeast corner of the southeast quarter of the southwest quarter bears South 00 degrees 14 minutes 01 second West a distance of 694.09 feet;

Thence leaving the east line of the southeast quarter of the southwest quarter and along the grantor's south line, South 75 degrees 55 minutes 06 seconds West, passing through a 5/8" X 30" iron pin with a plastic identification cap set at 663.46 feet, going a total distance of 693.46 feet to a point in the center of County Road 44 and the grantor's southwest corner;

Thence along the center of said road and the grantor's west line the following two courses:

- 1. North 18 degrees 44 minutes 49 seconds West a distance of 91.29 feet to a point, and;
- 2. North 19 degrees 20 minutes 23 seconds West a distance of 68.62 feet to a point;

Thence leaving the center of said road and the grantor's west line and with a new line through the grantor's land the following two courses:

- 1. North 73 degrees 57 minutes 32 seconds East, passing through a 5/8" X 30" iron pin with a plastic identification cap set at 31.67 feet, going a total distance of 137.26 feet to a 5/8" X 30" iron pin with a plastic identification cap set, and;
- plastic identification cap set, and;

 North 80 degrees 09 minutes 23 seconds East, passing through a 5/8" X 30" iron pin with a plastic identification cap set at 123.91 feet, going a total distance of 602.14 feet to a 5/8" X 30" iron pin with a plastic identification cap set on the grantor's east line and the east line of the southeast quarter of the southwest quarter;

Thence along the grantor's east line and the east line of the southeast quarter of the southwest quarter, South 00 degrees 14 minutes 01 second West a distance of 123.35 feet to the place of beginning, containing 2.396 acres, more or less, and subject to the right of way of County Road 44 and all easements of record.

All 5/8" X 30" iron pins with plastic identification caps set are stamped "Seymour & Associates".


The bearings used in the above described tract were based on the east line of the southeast quarter of the southwest quarter of Section 26 as bearing North 00 degrees 14 minutes 01 second East and are for the determination of angles only.

The above described tract was surveyed by George F. Seymour, Ohio Professional Surveyor No. 6044, January 2, 1997.

TOCKN-HOCKING COUNTY

SEMMOUR & ASSOCIATES

Approved - Mathematically
Hocking County Engineers office
by Jy Jw Date 1-15-97



SURVEY PLAT OF 1.625 ACRE TRACT FOR VOICE OF FAITH TEMPLE, INCORP. Situated in Marion Township, Hocking County, Ohio; being part of the Southwest quarter of Section 26, Township 15, Range 17.

**ARION 26 MARION 1.625Ac. SOUTHWEST CORNER OF LOT 8 OF CHILDREN'S SUBDIVISION-EFFREY AT WANA ELLINAER 172-504 NORTH SCALE 1" = 501 LEGEND • Iron pipe found © Iron pin with 134" plastic I.D. cap set REFERENCES LILMERE ASHCRAFT Tax maps 174-162 Deed descriptions, Previous surveys Existing monumentation Platted subdivision YOICE OF FAITH TEMPLE Existing public INCORPORATED road 131 - 200 REFERENCE BEARING N 1.625 ACRE South line of Lot? 8 of Childrens 16 Subdivision as N69042'00"E. EARL STUH FREEMAN COUNTY ROAD 44 CWALNUT-DOWLER ROADOS 518°57'30"E. 704.81' WILLIAM & JUANITA WRAY I hereby certify that an actual survey was made under my supervison of the premises shown hereon on the 2nd of October 1985 and that the plat is a correct representation of the premises as described by said, survey. 0 F

Approved - Mathematically
Hocking County Engineer's office
By FXI Date 10-1-85

Survey by:

LARRY P.

GERSTNER

S-6344

EARTH WORKS - Surveying, Engineering & Construction 119 West Main Street, Logan, Ohio 43138 385-4260

Registered Surveyor No. 6344

Situated in Marion Township, Hocking County, Ohio; being part of the Southwest quarter of Section 26, Township 15, Range 17; and being more particularly described as follows:

Beginning at a 1" iron pipe found at the Southwest corner of Lot 8 of the Childrens Subdivision as recorded in Plat Book C, Page 22, Hocking County Recorder's Office; thence with the South line of said Lot 8 North 69 degrees 42 minutes 00 seconds. East a distance of 99.41 feet to a 5/8" iron pin set; therice leaving said Lot 8 South 18 degrees 52 minutes 30 seconds East a distance of 150.00 feet to a 5/8" iron pin set; thence North 69 degrees 42 minutes 00 seconds East a distance of 262.22 feet to a 5/8" iron pin set in the center of County Road 44, Walnut-Dowler Road, and passing a 5/8" iron pin set at a distance of 242.22 feet; thence with the center of said County Road 44 South 18 degrees 52 minutes 30 seconds East a distance of 204.81 feet to a 5/8" iron pin set; thence leaving said County Road 44 South 84 degrees 01 minutes 40 seconds West a distance of 309.02 feet to a 7/8" iron pipe found and passing a 7/8" iron pipe found at a distance of 33.51 feet; thence. North 57 degrees 24 minutes 37 seconds West a distance of 101.51 feet to a 5/8" iron pin set; thence North 18 degrees 01 minutes 30 seconds West a distance of 197.43 feet to the point of beginning containing 1.625 acres more or less, subject to the public easement of said County Road 44 and any private easements of record.

The above 1.625 acre survey is intended to describe Tract 1 of the land deeded to Voice of Faith Temple, Inc., deed reference Volume 131, Page 200, Hocking County Recorder's Office. This survey was based upon information obtained from tax maps, deed descriptions, previous surveys, existing monumentation, a platted subdivision and an existing public road. The reference bearing for this survey is the South line of Lot 8 of Childrens Subdivision as North 69 degrees 42 minutes 00 seconds East. All iron pins set by this survey are capped by a 1-1/4" plastic identification cap. The above described property was surveyed by Larry P. Gerstner, Ohio Registered Surveyor No. 6344, on October 2, 1985.



Survey by:

EARTH WORKS - Surveying, Engineering, and Construction 119 West Main Street, Logan, Ohio 43138 335-4260

Approved - Mathematically
Hocking County Engineer's office
By FR Date 10-2-85

OLD X4" PIPE (F) EARL FREEMAN 275.00 N 84° 02' E BEGIN 145.45 .1656 ACRES N 84°02'E NEW 34"PIRE (1) 5- ROD(5) (5/2. ROD(S) 279.99 EDRA 145.45 NELSON CARL MCGOMERY 1 % Ros (5) PART OF THE SOUTHEAST QUARTER OF THE SOUTHWEST QUARTER OF SECTION 26, TISN, RITW, MARION TOWNSHIP, HOCKING COUNTY OHIO SURJEY MADE FOR EARL FREEMAN I HEREBY CERTIFY THAT AN ACTUAL SURVEY WAS MADE UNDER MY SUPERVISION OF THE PREMISES SHOWN HEREON ON THE 10TH DAY OF NOJEMBER 1976; THAT THE PLAT IS A CORRECT REPRESEN THION OF THE PRÉMISES AS DETERMINED BY SAND SURVEY. STENS ON THE S.W. CERNER OF THE S.E. KY OF THE 5. W. MY OF SECTION 26, TISN, RITW GEORGE F. SEYMOUR + ASSC. P.O. BOX 26 LOGAN, OHIO 385-4349 HOCKING COUNTY ENGINEER'S OFFICE MCGGMERY TO FREEMAN

SEC. 26 MARION TWO

Consulting Engineers & Surveyors WILLIAM R. SHAW, P.E., P.S. 615 WALHONDING AVE. GEORGE F. SEYMOUR, P.S. 614 - 385-4349 LOGAN, OHIO 43138 BEING A PART OF THE WEST HALF OF THE NORTHEAST QUARTER OF SECTION 26, T-15-N, B-17-W, MARION TOWNSHIP, HOCKING COUNTY, OHIO IRON PEN BEARS 57°08'17"E 110.82 BEFERENCES: BASIS OF BEARINGS: 1880 PLAT RECORDS MAGNETIC MORTH COUNTY TAX MAPS U.S.G.S. TOPO MAPS SCALE: 1'-100 OF IRON PIN SET WITH ALUM I.D. CAP O. 5/3 IRON PIN SET DEEDS: 8 - PK. NATK SET 141-754 (+) · CORNER TREE FOUND 124-183 124-889 122-375 160.08 N 48°52'25"E N86°52'33"E N.76° 32 31 E 5.0001 ACRES Approved - Mathematically N 32° 42' 35" W BICHARD & BETTY WEINENSTEIN 141-754 I hereby certify that an actual survey was made under my supervision of the premises shown hereon on the 200 SEYMOUR DEAD 24 WHITE DAK® ____, 19<u>87</u> ; and that the plat is a correct S.F. CORNER OF S.W. My OF NE 14, SEC. 24 A representation of the processes so mained by said survey. Ffurther certify that there are no enorgacimments either way across any boundary line except ps shown hereon/

Consulting Engineers & Surveyors

WILLIAM R. SHAW, P.E., P.S GEORGE F. SEYMOUR, P.S PHONE 614 - 385-4349 615 WALHONDING AVE

Description of Survey for Richard Weinenstein

Being a part of the northeast quarter of Section 26, T15N, R17W, Marion Township, Hocking County, State of Ohio, and more particularly described as follows:

Beginning at a 5/8" iron pin with a 2" aluminum identification cap set on the east line of the west half of the northeast quarter of Section 26, T15N, R17W, from which a 24" dead white oak tree found on the southeast corner of said west half bears South 7° 17' 25" West a distance of 660.27 feet;

Thence leaving the east line of the west half of the northeast quarter, North 82° 42° 35° West a distance of 545.46 feet to a $5/8^{\circ}$ iron pin with a 2° aluminum identification cap set in the center of the power line right of way;

Thence with the center of the power line easement, North 8° 07° 50" West a distance of 115.36 feet to a 5/8" iron pin with a 2" aluminum identification cap set on the south side of an oil well road;

Thence along the south and east side of the oil well road the following seven courses:

- (1)North 73° 59' 11" East a distance of 209.21 feet to a 5/8" iron pin with a 2" aluminum identification cap set,
- (2)North 86° 52' 33" East a distance of 160.08 feet to a 5/8" iron pin with a 2" aluminum identification cap set,
- (3)North 76° 32' 31" East a distance of 40.10 feet to a point,
- (4)North 48° 52' 25" East a distance of 72.73 feet to a 5/8" iron pin with a 2" aluminum identification cap set,
- (5)North 6° 34' 25" East a distance of 69.66 feet to a 5/8" iron pin with a 2" aluminum identification cap set,
- (6)North 9° 59' 17" West a distance of 251.18 feet to a 5/8" iron pin with a 2" aluminum identification cap set, and
- (7)North 6° 44' 58" East, passing through a 5/8" iron pin with a 2" aluminum identification cap set at 256.69 feet, going a total distance of 277.18 feet to a point in the center of Township Road 32;

Thence with the center of said road the following four courses: (1)South 48° 24' 37" East a distance of 142.38 feet to a 5/8" iron pin set,

- (2) South 38° 32° 50" East a distance of 93.53 feet to a P.K. nail set,
- (3) South 27° 45° 51" East a distance of 51.77 feet to a P.K. nail set,
- (4)South 9° 08' 17" East a distance of 15.61 feet to a P.K. nail set on the eastaline of the west shalf of the northeast quarter of said section from which a 5/8" iron pin set in the center of said road bears South 9° 08' 17" East a distance of 16.82 feet;

(continued)

Consulting	Engineers	ε	Surveyors
------------	-----------	---------------	-----------

WILLIAM R. SHAW, P.E., P.S. GEORGE F. SEYMOUR, P.S. PHONE 614 - 385-4349 615 WALHONDING AVE. LOGAN, OHIO 43138

Description of Survey for Richard Weinenstein (continued)

Thence leaving the center of Township Road 32 and with the east line of the west half of the northeast quarter, South 7° 17' 25" West, passing through a 5/8" iron pin with a 2" aluminum identification cap set at 135.36 feet, going a total distance of 675.44 feet to the place of beginning, containing 5.0001 acres, more or less, subject to the power line easement and the right of way of Township Road 32.

The basis for the bearings used in the above described tract are magnetic.

The above described tract was surveyed by George F. Seymour, Ohio Registered Surveyor No. 6044, March 2, 1981.

Approved - Mathematically

Hocking County Engineer's Office

BLED LLC Date 20 El

Consulting Engineers & Surveyors

WILLIAM R. SHAW, P.E., P.S GEORGE F. SEYMOUR, P.S.

PHONE 614 - 385-4349 615 WALHONDING AVE. LOGAN. OHIO 43138

PLAT SHOWING THE DIVISION OF LOT NO.6 OF CHILDREN'S SUBDIVISION, SEC. 26 MARSON TWP, J-15N, R-17W

the state of the s

HOCKING CO., OHTO

& WALMUT RO. 8/1/ SAN - 1 50.00 1950 515 BE TRANSFERRED TO LEGASS X. LEGASTA (TO BE TRANSFERED TO EAST & FIX FAXE EARL FEVA FAXE FREEKAM SCALE: 1"= 50" . I ZAON PIN (F) 350.83 TRACT NO. 2 O. 394 ACRES TRACT NO. 1 0.394 ACKES NOTE: BEARINGS USED NERE TAKEN PROM RECORDED IN PLAT MON "C" PAGE 12 PIONES X HANKS 0,40

Approved - Mathematically Hocking County Engineer's Office Den 941 Date 12-30-00

SUBDIVISION REGULATIONS WAIVED

10, 5TH NJ 31 IN COR. LOTE OF

"CHILDRENS SUBDIVISION"

SW COR LOT 6 OF CHILDREN'S SUBDIVISION

I hereby certify that an estual survey was made under my supervision of the premises shown hereon on the 22 day of December , 1980; and that the plat large corrects representation of the promises as determined by add survey. I further certify that there are no encroschmants either way across

any boundary line except as shown hereon.

Consulting Engineers & Surveyors

WILLIAM R. SHAW, P.E., P.S. GEORGE F. SEYMOUR, P.S.

PHONE 614 - 385-4349 615 WALHONDING AVE. LOGAN, OHIO 43138

Description of Survey of a .394 acre tract from Jeffrey G. & Julia A. Mundy to Earl & Eva Faye Freeman

Being a part of Lot 6 in the Childrens Subdivision situate in Section 26, T15N, R17W, Marion Township, Hocking County, State of Ohio, and more particularly described as follows:

Beginning at an iron pin found on the southwest corner of
Lot 6 of the Childrens Subdivision as recorded in Plat Book "C", at
page 22, Hocking County Recorder's Office;

NKA Plat Cabinet!

Thence with the west line of Lot 6, North 31° 35' West a distance of 50.00 feet to a 5/8" iron pin with a 2" aluminum identification cap;

Thence leaving the west line of Lot 6, North 69° 42' East a distance of 350.00 feet to a 5/8" iron pin with a 2" aluminum identification cap set on the east line of Lot 6;

Thence with the east line of Lot 6, South 31° 35' East a distance of 50.00 feet to an iron pin found on the southeast corner of Lot 6;

Thence with the south line of Lot 6, South 69° 42' West a distance of 350.00 feet to the place of beginning, containing .394 acre, more or less, subject to all easements and right of ways of record.

The above described tract was surveyed by George F. Seymour, Ohio Registered Surveyor No. 6044, December 29, 1980.

어마물에 가는 사람들에 바로 사람들이 있는 것이 생각을 됐습니다. 생각하는 사람들은 그는 사람들은 사람들이 사람들이 되었다.

Approved - Mathematically
Hocking County Engineer's Office

PER SA1 Date 12 30-80

SUBDIVISION REGULATIONS WAIVED 米

BY Keer DATE 12-30-80

* NOT TO BE USED As a separate building site on temperatured as an in dependent paner in the future

Consulting Engineers & Surveyors

WILLIAM R. SHAW, P.E., P.S. GEORGE F. SEYMOUR, P.S. PHONE 614 - 385-4349 615 WALHONDING AVE.

Description of Survey of a *394 acreatract from Jeffrey G. & Julia A. Mundy to Thomas N. Travis

Being a part of Lot 6 in the Childrens Subdivision situate in Section 26, T15N, R17W, Marion Township, Hocking County, State of Ohio, and more particularly described as follows:

Beginning at an iron pin found on the northwest corner of Lot 6 of the Childrens Subdivision as recorded in Plat Book "C" at page 22, Hocking County Recorder's Office;

Thence with the north line of Lot 6, North 69° 42' East a distance of 350.00 feet to an iron pin found on the northeast corner of Lot 6;

Thence with the east line of Lot 6, South 31° 35' East a distance of 50.00 feet to a 5/8" iron pin with a 2" aluminum identification cap;

Thence leaving the east line of Lot 6, South 69° 42' West a distance of 350.00 feet to a 5/8" iron pin with a 2" aluminum identification cap set on the west line of Lot 6;

Thence with the west line of Lot 6, North 31° 35' West a distance of 50.00 feet to the place of beginning, containing .394 acre, more or less, subject to all easements and right of ways of record.

The above described tract was surveyed by George F. Seymour, Ohio Registered Surveyor No. 6044, December 29, 1980.

Leoget. Leymon

Approved - Mathematically
Hocking County Engineer's Office
By Dec 500 Date 12-30-00

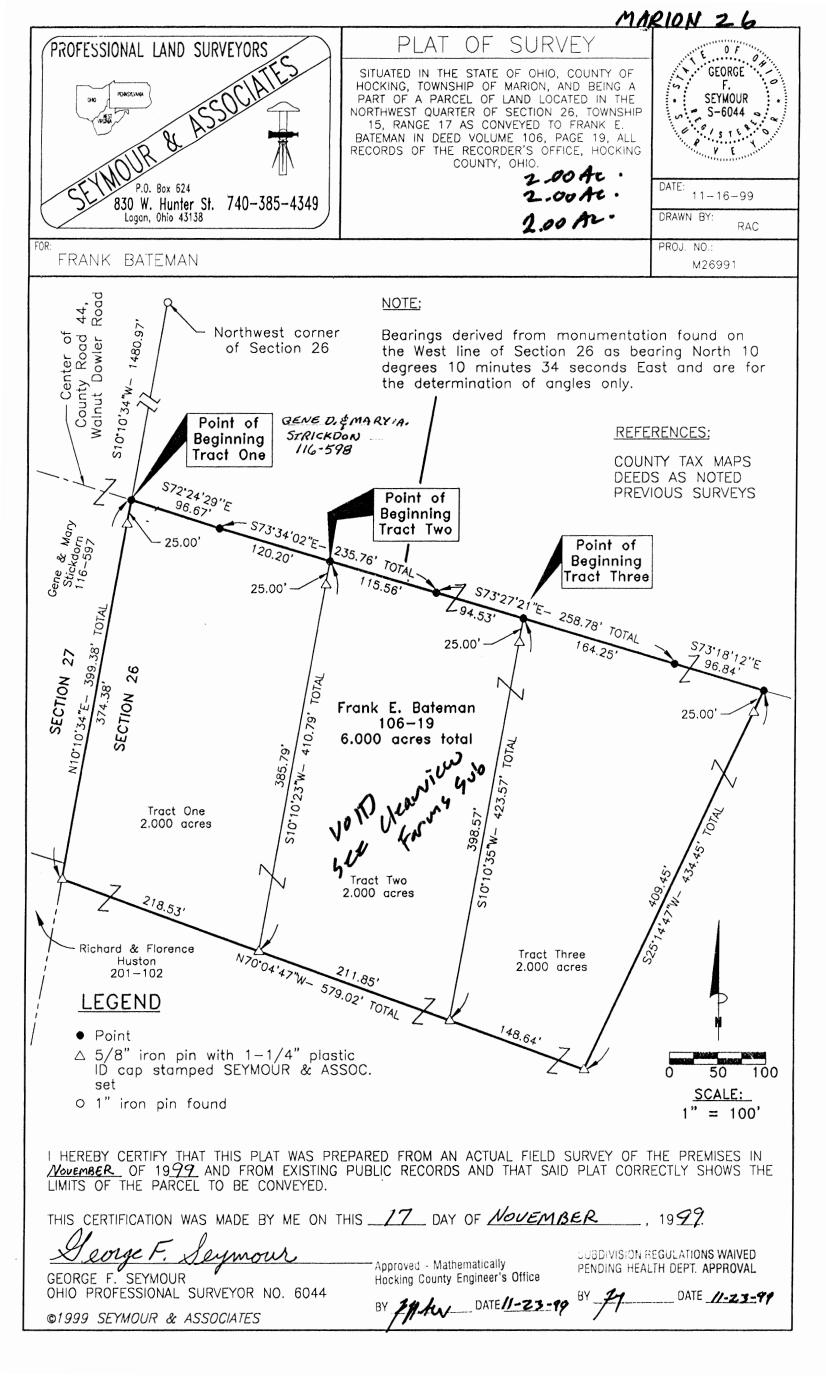
SUBDIVISION REGULATIONS WAIVED *

BY ACL DATE 12-30-80

** NOT TO BE used as a separate

building site on transferred as an

independent parcel in the future.



Being a part of the tract of land that is now or formerly in the name of Frank E. Bateman as recorded in Deed Book 106 at page 19, Hocking County Recorder's Office, said tract being situated in the northwest quarter of Section 26, T15N, R17W, Marion Township, Hocking County, State of Ohio, and being more particularly described as follows:

Beginning for reference at an iron pin found on the northwest corner of Section 26, T15N, R17W;

Thence along the west line of Section 26, South 10 degrees 10 minutes 34 seconds West a distance of 1,480.97 feet to a point in the center of Walnut-Dowler Road, County Road 44;

Thence leaving the west line of said section, and along the center of County Road 44, the following three courses:

- 1. South 72 degrees 24 minutes 29 seconds East a distance of 96.67 feet to a point;
- 2. South 73 degrees 34 minutes 02 seconds East a distance of 235.76 feet to a point, and;
- 3. South 73 degrees 27 minutes 21 seconds East a distance of 94.53 feet to a point being the principle place of beginning of the tract herein described;

Thence continuing along the center of County Road 44, the following two courses:

- 1. South 73 degrees 27 minutes 21 seconds East a distance of 164.25 feet to a point, and;
- 2. South 73 degrees 18 minutes 12 seconds East a distance of 96.84 feet to a point;

Thence leaving the center of said road, and with a new line through the grantor's land, South 25 degrees 14 minutes 47 seconds West passing through a 5/8" X 30" iron pin with a plastic identification cap set at 25.00 feet, going a total distance of 434.45 feet to a 5/8" X 30" iron pin with a plastic identification cap set;

Thence continuing with a new line, North 70 degrees 04 minutes 47 seconds West a distance of 148.64 feet to a 5/8" X 30" iron pin with a plastic identification cap set;

Thence continuing with a new line, North 10 degrees 10 minutes 35 seconds East passing through a 5/8" X 30" iron pin with a plastic identification cap set at 398.57 feet, going a total distance of 423.57 feet to the principle point of beginning containing 2.00 acres, more or less, and subject to the right-of-way of County Road 44 and all easements of record.

All 5/8" X 30" iron pins with plastic identification caps set are stamped "Seymour & Associates".

The bearings used in the above described tract were based on monumentation found on the west line of Section 26 as bearing, North 10 degrees 10 minutes 34 seconds East and are for the determination of angles only.

The above described tract was surveyed by George F. Seymour, Ohio Professional Surveyor No. 6044, in November of 1999.

Approved - Mathematically Hocking County Engineer's Office

BY 79 few DATE 11-22-99

SUBDIVISION REGULATIONS WAIVED PENDING HEALTH DEPT. APPROVAL

BY MAN DATE 11-22-99

PROFESSIONAL LAND
SURVEYORS
SURVEYORS
SEYMOUR & ASSOCIATES
SEYMOUR & ASSOCIATES
SEYMOUR & ASSOCIATES

Being a part of the tract of land that is now or formerly in the name of Frank E. Bateman as recorded in Deed Book 106 at page 19, Hocking County Recorder's Office, said tract being situated in the northwest quarter of Section 26, T15N, R17W, Marion Township, Hocking County, State of Ohio, and being more particularly described as follows:

Beginning for reference at an iron pin found on the northwest corner of Section 26, T15N, R17W;

Thence along the west line of Section 26, South 10 degrees 10 minutes 34 seconds West a distance of 1,480.97 feet to a point in the center of Walnut-Dowler Road, County Road 44;

Thence along the center of said road, the following two courses:

- 1. South 72 degrees 24 minutes 29 seconds East a distance of 96.67 feet to a point, and;
- 2. South 73 degrees 34 minutes 02 seconds East a distance of 120.20 feet to a point being the principle place of beginning of the tract herein described;

Thence continuing along the center of County Road 44, the following two courses:

- 1. South 73 degrees 34 minutes 02 seconds East a distance of 115.56 feet to a point, and;
- 2. South 73 degrees 27 minutes 21 seconds East a distance of 94.53 feet to a point;

Thence leaving the center of said road, South 10 degrees 10 minutes 35 seconds West passing through a 5/8" X 30" iron pin with a plastic identification cap set at 25.00 feet, going a total distance of 423.57 feet to a 5/8" X 30" iron pin with a plastic identification cap set;

Thence continuing with a new line, North 70 degrees 04 minutes 47 seconds West a distance of 211.85 feet to a 5/8" X 30" iron pin with a plastic identification cap set;

Thence continuing with a new line, North 10 degrees 10 minutes 23 seconds East passing through a 5/8" X 30" iron pin with a plastic identification cap set at 385.79 feet, going a total distance of 410.79 feet to the principle point of beginning containing 2.00 acres, more or less, and subject to the right-of-way of County Road 44 and all easements of record.

All 5/8" X 30" iron pins with plastic identification caps set are stamped "Seymour & Associates".

The bearings used in the above described tract were based on monumentation found on the west line of Section 26 as bearing, North 10 degrees 10 minutes 34 seconds East and are for the determination of angles only.

The above described tract was surveyed by George F. Seymour, Ohio Professional Surveyor No. 6044, in November of 1999.

Approved - Mathematically Hocking County Engineer's Office

BY M DATE 11-22-99
SUBDIVISION REGULATIONS WAIVED

PENDING HEALTH DEPT. APPROVAL

1 AW DATE 11-22-99

VOID



Being a part of the tract of land that is now or formerly in the name of Frank E. Bateman as recorded in Deed Book 106 at page 19, Hocking County Recorder's Office, said tract being situated in the northwest quarter of Section 26, T15N, R17W, Marion Township, Hocking County, State of Ohio, and being more particularly described as follows:

Beginning at a point on the west line of Section 26, T15N, R17W, from which an iron pin found on the northwest corner of Section 26 bears, North 10 degrees 10 minutes 34 seconds East a distance of 1,480.97 feet, said point of beginning being in the center of Walnut-Dowler Road, County Road 44;

Thence leaving the west line of Section 26, and along the center of said road, the following two courses:

- 1. South 72 degrees 24 minutes 29 seconds East a distance of 96.67 feet to a point, and;
- 2. South 73 degrees 34 minutes 02 seconds East a distance of 120.20 feet to a point;

Thence leaving the center of said road, and with a new line, South 10 degrees 10 minutes 23 seconds West passing through a 5/8" X 30" iron pin with a plastic identification cap set at 25.00 feet, going a total distance of 410.79 feet to a 5/8" X 30" iron pin with a plastic identification cap set;

Thence continuing with a new line, North 70 degrees 04 minutes 47 seconds West a distance of 218.53 feet to a 5/8" X 30" iron pin with a plastic identification cap set on the west line of Section 26 and the grantor's west line;

Thence along the west line of Section 26, North 10 degrees 10 minutes 34 seconds East passing through a 5/8" X 30" iron pin with a plastic identification cap set at 374.38 feet, going a total distance of 399.38 feet to the point of beginning containing 2.00 acres, more or less, and subject to the right-of-way of County Road 44 and all easements of record.

All 5/8" X 30" iron pins with plastic identification caps set are stamped "Seymour & Associates".

The bearings used in the above described tract were based on monumentation found on the west line of Section 26 as bearing, North 10 degrees 10 minutes 34 seconds East and are for the determination of angles only.

The above described tract was surveyed by George F. Seymour, Ohio Professional Surveyor No. 6044, in November of 1999.

Approved - Mathematically Hocking County Engineer's Office

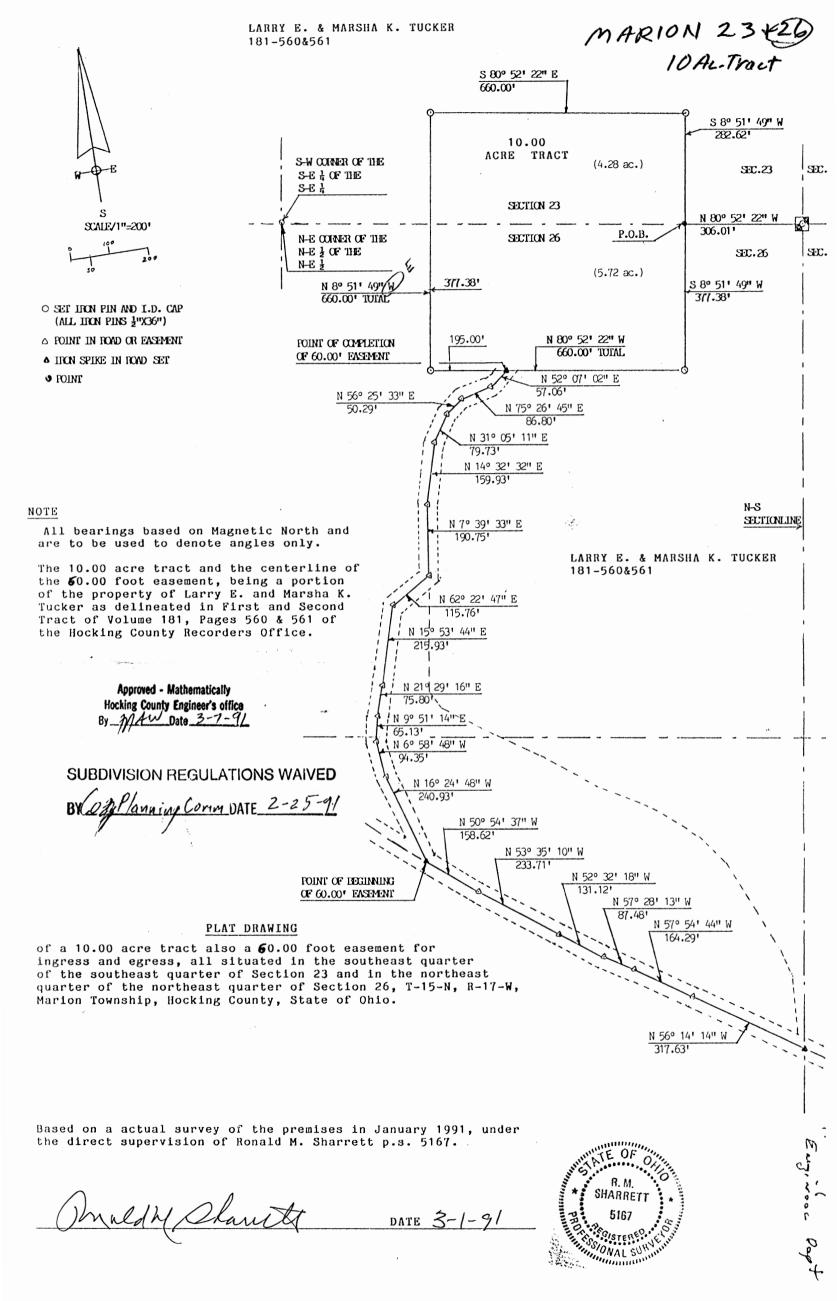
BY 11-22-99

SUBDIVISION REGULATIONS WAIVED PENDING HEALTH DEPT. APPROVAL

BY ________ DATE 11-22-99

10/C)





R. M. SHARRETT & ASSOCIATES

LEGAL DESCRIPTION

10.00 ACRE TRACT

Being situated in the southeast quarter of the southeast quarter of Section 23 and in the northeast quarter of the northeast quarter of Section 26, T-15-N, R-17-W, Marion Township, Hocking County, State of Ohio and being more particularly described as follows;

Beginning at a iron pin set at the northeast corner of the northeast quarter of the northeast quarter of Section 26;

Thence, with thenorthline of Section 26, North 80° 52' 22" West, a distance of 306.01 feet to a point, being on the eastline of the 10.00 acre tract, slso being the **PLACE OF BEGINNING** of this survey;

thence, leaving the northline of Section 26 and with the following five (5) courses and distances being the propertyline of the 10.00 acre tract, South 8° 51' 49" West, a distance of 377.38 feet to a set iron pin;

South 8° 51' 49" West, a distance of 377.38 feet to a set iron pin; thence, North 80° 52' 22" West, a distance of 660.00 feet to a set iron pin;

thence, North 8° 51' 49" East, a distance of 660.00 feet to a set iron pin, passing the southline of Section 23 at 377.38 feet;

thence, South 80° 52' 22" East, a distance of 660.00 feet to a set iron pin:

thence, South 8° 51' 49" West, a distance of 282.62 feet to the **PLACE OF BEGINNING**, containing 10.00 acres more or less, having 5.72 acres in Section 26 and 4.28 acres in Section 23, all being subject to all legal easements and right-of-ways.

LEGAL DESCRIPTION FOR INGRESS AND EGRESS

Legal description of the centerline of a 60.00 foot easement, for the purpose of ingress and egress to the aforedescribed 10.00 acre tract.

Being situated in the southeast and the northeast quarters of the northeast quarter of Section 26, T-15-N, R-17-W, Marion Township, Hocking County, State of Ohio and being more particularly described as follows;

Beginning at a set iron spike, located at the intersection of the eastline of Section 26 and the centerline of Logan Horn's Mill Road (Township Road No. 32);

Thence, leaving the eastline of Section 26 and with the centerline of the aforementioned roadway, the following six (6) courses and distaces, North 56° 14' 14" West, a distance of 317.63 feet to a point; thence, North 57° 54' 44" West, a distance of 164.29 feet to a point;

thence, North 57° 54' 44" West, a distance of 164.29 feet to a point; thence, North 57° 28' 13" West, a distance of 87.48 feet to a point; thence, North 52° 32' 18" West, a distance of 131.12 feet to a point; thence, North 52° 32' 18" West, a distance of 131.12 feet to a point;

thence, North 53° 35' 10" West, a distance of 233.71 feet to a point; thence, North 50° 54' 37" West, a distance of 158.62 feet to a set iron spike, being the **POINT OF BEGINNING** of the centerline of the 60.00 foot easement;

thence, leaving the centerline of Logan Horn's Mill Road and with the following twelve (12) courses and distaces, (across a 49.742 acre tract, being a part of a 146.253 acre tract) North 16° 24' 48" West, a distance of 240.93 feet to a point;

thence, North 6° 58' 48" West, a distance of 94.35 feet to a point; thence, North 9° 51' 14" East, a distance of 65.13 feet to a point; thence, North 21° 29' 16" East, a distance of 75.80 feet to a point; thence, North 15° 53' 44" East, a distance of 215.93 feet to a point; thence, North 62° 22' 47" East, a distance of 115.76 feet to a point; thence, North 7° 39' 33" East, a distance of 190. 75 feet to a point; thence, North 14° 32' 32" East, a distance of 159.93 feet to a point; thence, North 31° 05' 11" East, a distance of 79.73 feet to a point; thence, North 56° 25' 33" East, a distance of 50.29 feet to a point; thence, North 75° 26' 45" East, a distance of 86.80 feet to a point;

thence, North 52° 07' 02" East, a distance of 57.06 feet to a set iron spike, being on the southline of the 10.00 acre tract, slso being at the POINT OF COMPLETION of the centerline of the 60.00 foot easement.

The 10.00 acre tract and the centerline of the 60.00 foot easement, being a portion of the property of Larry E. and Marsha K. Tucker as delineated in First and Second Tract of Volume 181, Pages 560 and 561 of the Hocking County Recorders Office.

All bearings based on Magnetic North and are to be used to denote angles only. All set iron pins are $\frac{1}{2}$ " in Diameter, by 36" in length, with surveyors I.D. cap.

Based on a actual survey of the premises in January 1991, under the direct supervision of Ronald M. Sharrett p.s. 5167.

Sharitt

Approved - Mathematically

Hocking County Engineer's office

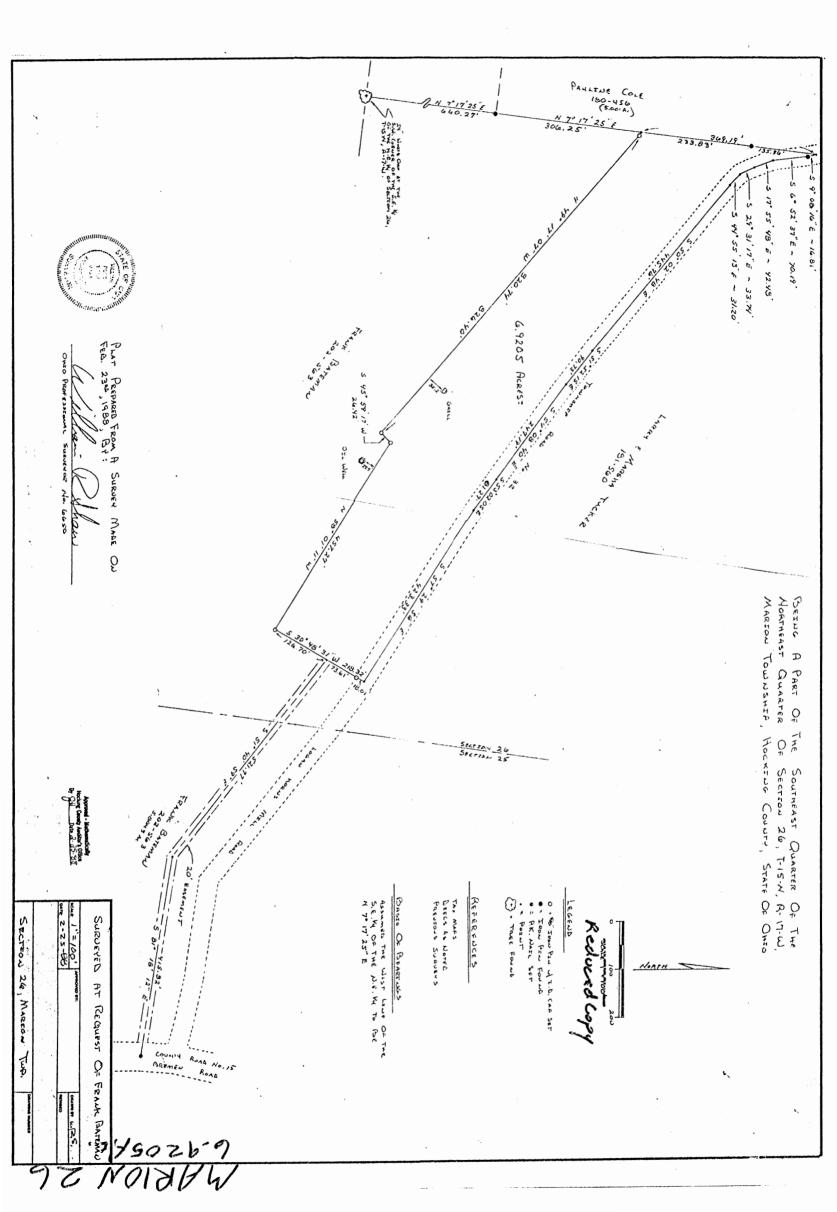
By Date 3-7-9/

SUBDIVISION REGULATIONS WAIVED

BY Co Planning Comm DATE 2-25-91

R. M.
SHARRETT
5167
5167
SHARRED CONTROLL
SURVEY
SHARRETT

DATE



William R. Shaw & Associates, Inc.

CONSULTING ENGINEERS & SURVEYORS WILLIAM R. SHAW, P.E., P.S.

63 WEST MAIN STREET LOGAN OHIO 43138 (614) 385-4349

Description of Survey for Frank Bateman

Being a part of a 27.32 acre tract of land last transferred to Frank E. Bateman as recorded in Deed Book 202 at page 563, Hocking County Recorder's Office, said tract being a part of the southeast quarter of the northeast quarter of Section 26, T-15-N, R-17-W, Marion Township, Hocking County, State of Ohio, and being more particularly described as follows:

Beginning for reference at a dead 24" white oak tree found at the southwest corner of the southeast quarter of the northeast quarter of Section 26, T-15-N, R-17-W;

Thence with the quarter quarter section line, North 7° 17' 25" East, passing an iron pin found at the southeast corner of a 5.001 acre tract recorded in Deed Book 180 at page 456 at 660.27 feet, going a total distance of 966.52 feet to a point, said point being the principal place of beginning for the tract herein described;

Thence continuing with the quarter quarter section line, North 7° 17' 25" East, passing an iron pin found at 233.83 feet, going a total distance of 369.19 feet to a point in the centerline of Township Road No. 32;

Thence with the centerline of said road, the following ten courses:

- 1) South 9°08'16" East a distance of 16.81 feet to an iron pin found,
- 2) South 6°52' 37" East a distance of 70.19 feet to a point,
- 3) South 17° 55' 48" East a distance of 42.48 feet to a point,
- 4) South 29° 31' 17" East a distance of 33.74 feet to a coint.
- 5) South 44 55' 13" East a distance of 31.20 feet to a point,
- 6) South 50° 02' 48" East a distance of 445.76 feet to a
- 7) South 51° 52' 15" East a distance of 90.75 feet to a point,
- 8) South 54° 08' 40" East a distance of 247.19 feet to a point,
- 9) South 53° 02' 05" East a distance of 81.27 feet to a point, and
- 10) South 57° 29' 56" East a distance of 423.33 feet to a point;

Thence leaving the centerline of said road, South 30° 48' 31" West, passing a 5/8" iron pin with I.D. cap set at 18.01 feet, going a total distance of 218.32 feet to a 5/8" iron pin with I.D. cap set;

Thence North 58 01' 11" West a distance of 457.27 feet to a 5/8" iron pin with I.D. cap set;

Thence South 45° 59' 17" West a distance of 26.42 feet to a 5/8" iron pin with I.D. cap set;

Thence North 49° 17' 07" West, passing a 5/8" iron pin with I.D. cap set at 820.74 feet, going a total distance of 826.40 feet to the principal place of beginning, containing 6.9205 acres, more or less, subject to the right of way of Township Road No. 32 and all easements of record.

Also included with the above described tract is an easement across a portion of said 27.32 acre tract in Section 26 and a 5.8043 acre tract in Section 25, both tracts recorded in Deed Book 202 at page 563, said easement being 20 feet in width, the centerline being more particularly described as follows:

EGIT

Beginning at a point on the west line of the above described 6.9205 acre tract, the southeast corner of said tract bears South 30° 48' 31" West a distance of 126.70 feet;

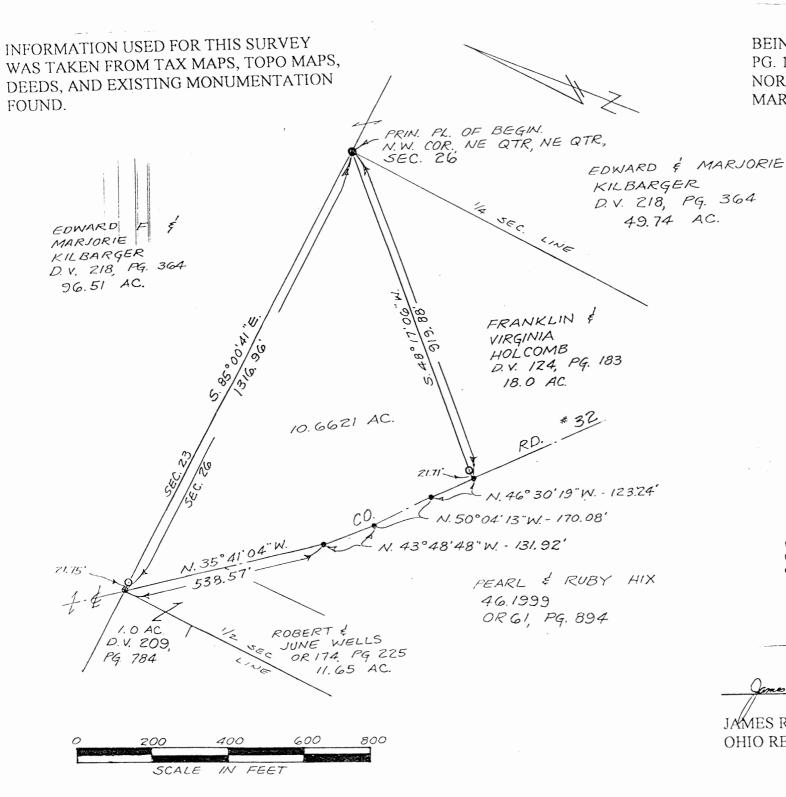
Thence South 51° 40' 59" East a distance of 521.77 feet to a point;

Thence South 81° 18' 12" East a distance of 415.82 feet to a PK nail set in the centerline of County Road 15, said PK nail being the terminus of the easement herein described.

The bearings used in the above description assumed the west line of the southeast quarter of the northeast quarter to be North 7° 17' 25" East and are to be used for the determination of angles only.

The above description was prepared from a survey made on February 23rd, 1988, by William R. Shaw, Ohio Professional Surveyor No. 6650.

 William Phon



BEING PART OF A 18.00 ACRE TRACT, D.V. 124, PG. 183, IN THE NORTHWEST QUARTER OF THE NORTHEAST QUARTER OF SECTION 26, T15, R17, MARION TP., HOCKING CO.

Approved - Mathematically
Hocking County Engineer's Office

BY 74 1 H DATE 9-27-00

BASIS OF BEARINGS: 2000 MAGNETIC

PLAT SHOWING SURVEY OF A 10.6621 ACRE TRACT FOR CHARLES A. JR. AND JANICE S. AMNAH SECTION 26, T15, R17, MARION TP. HOCKING CO., STATE OF OHIO

● F IRON PIN FOUND

O = 5/8" REBAR SET WITH PLASTIC I.D. CAP

8-30.00

● ² P.K. NAIL SET

JAMES R. CARTWRIGHT OHIO REGISTERED SURVEYOR #7486



REAL ESTATE DESCRIPTION WORKSHEET

FROM: FRANKLIN AND VIRGINIA HOLCOMB

TO: CHARLES A., JR. AND JANICE S. AMNAH

The following real estate situated in the County of Hocking in the State of Ohio and in the Township of Marion and being bound and described as follows:

Being part of a 18.00 acre tract, D.V.124, pg. 183, in the Northwest quarter of the Northeast quarter of Section 26, T15, R17, Congress Lands, and being more particularly described as follows;

Beginning at a iron pin found, said iron pin marking the Northeast corner of said 18.00 acre tract, D.V. 124, pg. 183, and marking the Northwest corner of the Northeast quarter of the Northeast quarter of said Section 26, said iron pin also marking the principal place of beginning of the tract herein to be described;

Thence South 48 degrees 17 minutes 06 seconds West 919.88 feet to a P.K. nail set in the centerline of County Road #32, passing a 5/8" rebar set with plastic I.D. cap at 898.17 feet;

Thence North 46 degrees 30 minutes 19 seconds West 123.24 feet in the centerline of said County Road #32 to a P. K. nail set;

Thence North 50 degrees 04 minutes 13 seconds West 170.08 feet in the centerline of said County Road #32 to a P.K. nail set;

Thence North 43 degrees 48 minutes 48 seconds West 131.92 feet in the centerline of said County Road #32 to a P.K. nail set;

Thence North 35 degrees 41 minutes 04 seconds West 538.57 feet in the centerline of said County Road #32 to a P.K. nail set;

Thence South 85 degrees 00 minutes 41 seconds East 1316.96 feet in the North line of of said Section 26, leaving the centerline of said County Road #32, to the principal place of beginning, passing a 5/8" rebar set with plastic I.D. cap at 21.75 feet, containing 10.6621 acres.

Basis of Bearings: 2000 magnetic

This description was prepared from an actual survey performed by James R.

Cartwright, Ohio Registered Surveyor #7486. 8 - 30 - 2000

Approved - Mathematically Hocking County Engineer's Office

JU 1# DATE 9-27-00

•

VAMES R. CARTWRIGHT DATE

	PLAT OF SURVEY	OF Francisco
Seymour & Associates	Marion Tup.	GEORGE
830 West Hunter Street Logan, Ohio 43138	SITUATED IN THE STATE OF OHIO, 15,4198, COUNTY OF HOCKING.	SEYMOUR .
740-385-4349 FAX: 740-385-5954		3-0044
SURVEYING	TOWNSHIP OF MARION, BEING A PART OF THE NW 1/4	V E
ENGINEERING	OF SECTION 26 T-15-N, R-17-W	
		<u>DATE;</u> 6/22/04
email: seysur@hocking.net		DRAWN BY: SLC
FOR: Frank Bateman		<u>J08 ∦:</u> M26041
Nicholas Jr. & Eloise Del Matto		
NW COR. OF 535.24'		
NW COR. OF 535.24		
SECTION 26	+SECTION :	7
SECTION 23 SECTION 23 SECTION 23		
0 100 200		
SCALE		
1" = 200'	/	
1" = 200'	1	and a div
Glenn Fetherolf / Part of	the lands of Approved - Matha	ingineer's Office
D.V. 216, Pg. 553 D.V. 116, Pg. 99 D.V. D.V.	nk Bateman	DATE 7-14-04
15.4	106, Pg. 19 / BY WARRING AND STATE OF THE ST	
D.V. 116, Pg. 99 D.V. 106, Pg. 19 D.V. 106, Pg. 19 15.4148 Acres		
N /	1	
/	13 perce	DENCES.
	1,9	RENCES:
/		as noted
<i> </i>	Lió	s surveys
	BASIS OF Bearings derived fr	DEADINGS.
288.90°	Begrings derived fr	BEARINGS: rom monumentation
N77.03'36"W	found on the West	: line of Section
found on the West line of Section 26 as bearing North 10 degrees 10 minutes 34 seconds East and are for the determination of angles only.		
for the determination of angles only.		
0177 Gene & 7 7 8 8 8 8 8 8 8 8 8 8 8 8 8 8 8 8 8	l LEC	GEND
に が に が は に が に に に に に に に に に に に に に	• Point	
$/$ OR 174-559 $\sqrt[4]{}$		
plastic ID cap stamped SEYMOUR & ASSOC. set		
	⊗ 1" iron pin four	
	8.50' 29.92'\	
Gerald & Tonya Powell N73:10'31"W TRAVELED PORTION OF C.R. 44		
OR 274-696 $\frac{N/3 \cdot 19 \cdot 31 \cdot W}{\sqrt{\sqrt{319 \cdot 31 \cdot W}}}$ WALNUT-DOWLER ROAD		
I HEREBY CERTIFY THAT THIS PLAT WAS PREPARED FROM AN ACTUAL FIELD SURVEY OF THE		
PREMISES IN OF 2004 AND FROM EXISTING PUBLIC RECORDS AND THAT SAID		
PLAT CORRECTLY SHOWS THE LIMITS OF THE PARCEL TO BE CONVEYED.		
THIS CERTIFICATION WAS MADE BY ME ON THIS		
Leonger. Summe		
GEORGE F. SEYMOUR OHIO PROFESSIONAL SURVEYOR NO. 6044		
©2004 SEYMOUR & ASSOCIATES		

EXHIBIT "A" 15.4148 ACRE TRACT

Being a part of the tract of land that is now or formerly in the name of Frank Bateman, as recorded in Deed Book 106 at page 19, Hocking County Recorder's Office, said tract being situated in the Northwest quarter of Section 26, T15N, R17W, Marion Township, Hocking County, State of Ohio, and being more particularly described as follows:

Beginning at a 1" iron pin found and taken to be the Northwest corner of Section 26, T15N, R17W;

Thence along the North line of Section 26, South 79 degrees 10 minutes 43 seconds East a distance of 535.24 feet to a 5/8" X 30" iron pin with a 1 1/4" plastic identification cap stamped "Seymour & Associates" set;

Thence South 10 degrees 10 minutes 34 seconds West, passing through a 5/8" X 30" iron pin with a 1 1/4" plastic identification cap stamped "Seymour & Associates" set at 1,505.99 feet, going a total distance of 1,535.91 feet to a point in the center of the traveled portion of Walnut-Dowler Road (County Road 44);

Thence along the center of the traveled portion of said road, North 73 degrees 19 minutes 31 seconds West a distance of 252.44 feet to a point;

Thence leaving the center of the traveled portion said road, North 10 degrees 40 minutes 22 seconds East, passing through a 5/8" X 30" iron pin with a 1 1/4" plastic identification cap stamped "Seymour & Associates" set at 18.50 feet, going a total distance of 483.30 feet to a 5/8" X 30" iron pin with a 1 1/4" plastic identification cap stamped "Seymour & Associates" set;

Thence North 77 degrees 03 minutes 36 seconds West a distance of 288.90 feet to a 5/8" X 30" iron pin with a 1 1/4" plastic identification cap stamped "Seymour & Associates" set on the West line of Section 26 and the Grantor's West line;

Thence along the West line of Section 26, North 10 degrees 10 minutes 34 seconds East a distance of 1,016.15 feet to the point of beginning containing 15.4148 acres, more or less, and subject to the right-of-way of Walnut-Dowler Road (County Road 44) and all easements of record.

The bearings used in the above described tract were based on monumentation found on the West line of Section 26 as bearing, North 10 degrees 10 minutes 34 seconds East and are for the determination of angles only.

The above described tract was surveyed by George F. Seymour, Ohio Professional Surveyor No. 6044, in June of 2004.

GOSTERED STRUCT

5

George F. Seymour, P.S. 6044

Approved - Mathematically Hocking County Engineer's Office

1 CW DATE 7-14-04

Seymour & Associates 830 W. Hunter St. Logan, Ohio 43138 (740) 385-4349

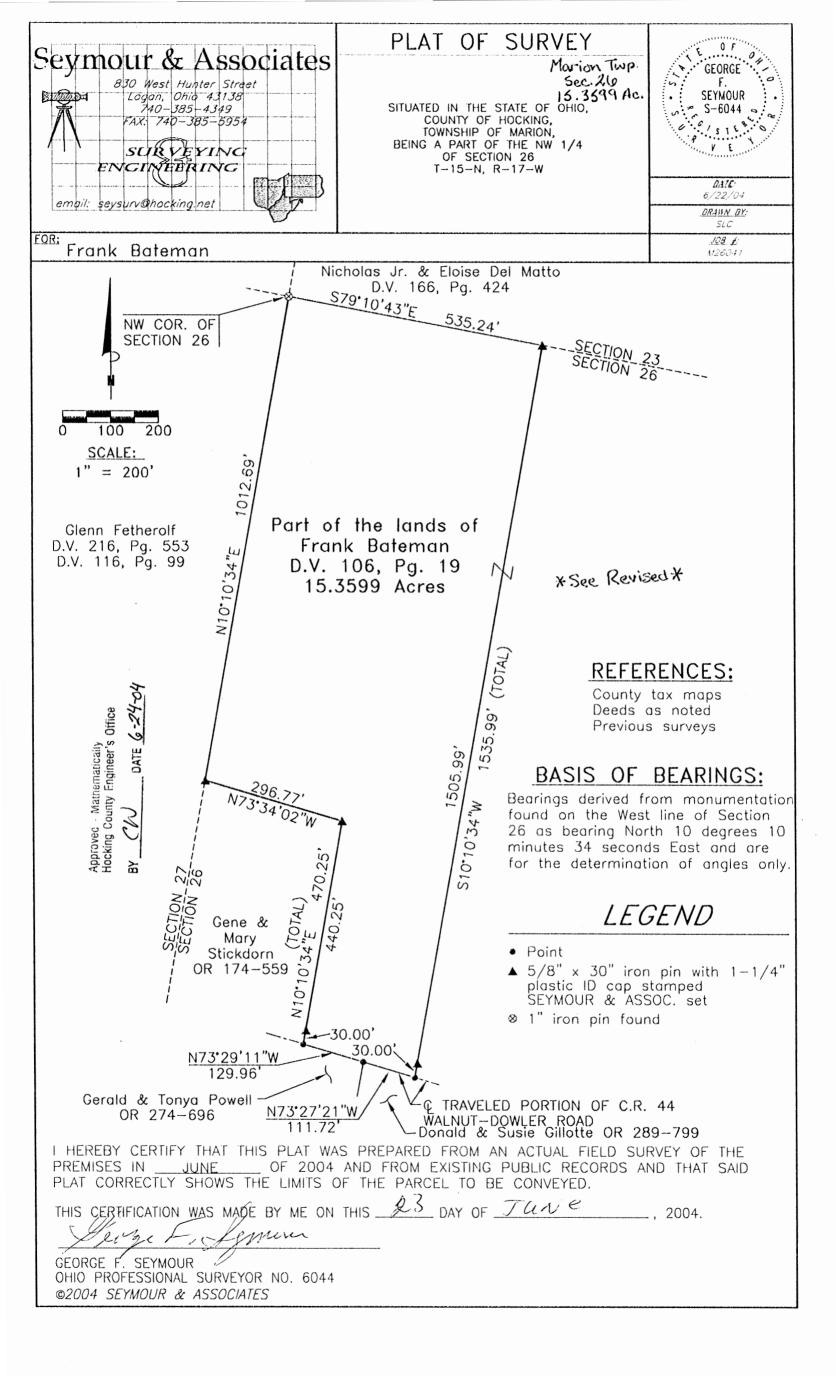


EXHIBIT "A" **15.3599 ACRE TRACT**

Being a part of the tract of land that is now or formerly in the name of Frank Bateman, as recorded in Deed Book 106 at page 19, Hocking County Recorder's Office, said tract being situated in the Northwest quarter of Section 26, T15N, R17W, Marion Township, Hocking County, State of Ohio, and being more particularly described as follows:

Beginning at a 1" iron pin found and taken to be the Northwest corner of Section 26, T15N, R17W;

Thence along the North line of Section 26, South 79 degrees 10 minutes 43 seconds East a distance of 535.24 feet to a 5/8" X 30" iron pin with a 1 1/4" plastic identification cap stamped "Seymour & Associates" set;

Thence South 10 degrees 10 minutes 34 seconds West, passing through a 5/8" X 30" iron pin with a 1 1/4" plastic identification cap stamped "Seymour & Associates" set at 1,505.99 feet, going a total distance of 1,535.99 feet to a point in the center of the traveled portion of Walnut-Dowler Road (County Road 44);

Thence along the center of the traveled portion of said road, the following two courses:

- 1. North 73 degrees 27 minutes 21 seconds West a distance of 111.72 feet to a point, and;
- 2. North 73 degrees 29 minutes 11 seconds West a distance of 129.96 feet to a point;

Thence leaving the center of the traveled portion said road, North 10 degrees 10 minutes 34 seconds East, passing through a 5/8" X 30" iron pin with a 1 1/4" plastic identification cap stamped "Seymour & Associates" set at 30.00 feet, going a total distance of 470.25 feet to a 5/8" X 30" iron pin with a 1 1/4" plastic identification cap stamped "Seymour & Associates" set;

Thence North 73 degrees 34 minutes 02 seconds West a distance of 296.77 feet to a 5/8" X 30" iron pin with a 1 1/4" plastic identification cap stamped "Seymour & Associates" set on the West line of Section 26 and the Grantor's West line;

Thence along the West line of Section 26, North 10 degrees 10 minutes 34 seconds East a distance of 1,012.69 feet to the point of beginning containing 15.3599 acres, more or less, and subject to the right-of-way of Walnut-Dowler Road (County Road 44) and all easements of record.

The bearings used in the above described tract were based on monumentation found on the West line of Section 26 as bearing, North 10 degrees 10 minutes 34 seconds East and are for the determination of angles only.

The above described tract was surveyed by George F. Seymour, Ohio Professional Surveyor No. 6044, in June of 2004.

SEYMOUR

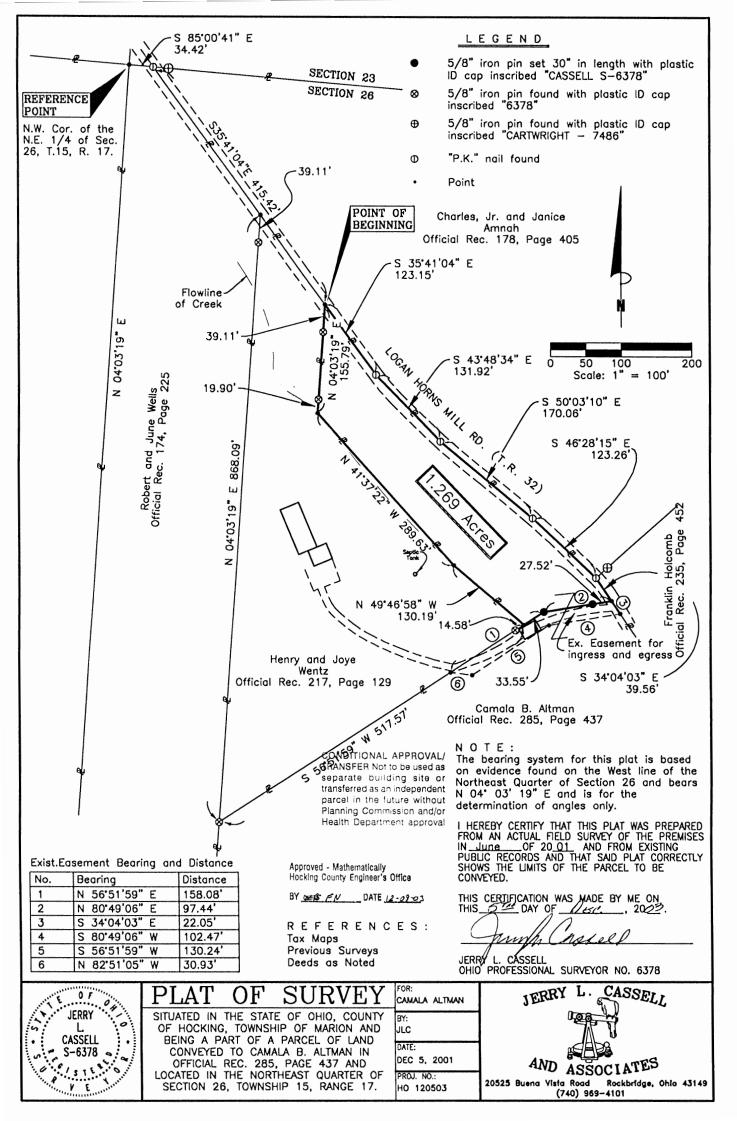
ONAL SURVE

Approved - Mathematically

Hocking County Engineer's Office

CW

DATE 6-24-04



DESCRIPTION OF A 1.269 ACRE PARCEL

Situated in the State of Ohio, County of Hocking, Township of Marion and being a part of a parcel of land conveyed to Camala B. Altman (hereinafter referred to as "Grantor") in Official Record 285, Page 437 and located in the Northeast Quarter of Section 26, Township 15, Range 17 and being more particularly described as follows:

Commencing for reference at the Northwest corner of the Northeast Quarter of Section 26, Township 15, Range 17;

Thence S 85° 00' 41" E along the North line of Section 26 a distance of 34.42 feet to a "PK" nail found, said "PK" nail being in the center of Logan Horns Mill Road (Township Road 32), the Easterly property corner of a parcel of land conveyed to Charles, Jr. and Janice Amnah in Official Record 178, Page 405 and on the Northerly Property line of a parcel of land as conveyed to Robert and June Wells in Official Record 174, Page 225;

Thence S 35° 41' 04" E along the center of Logan Horns Mill Road and the Southwesterly property line of the aforementioned Amnah parcel a distance of 415.42 feet to a point, said point being a property corner of the Grantor, a property corner of a parcel of land conveyed to Henry and Joye Wentz in Official Record 217, Page 129 and the TRUE POINT OF BEGINNING for the parcel herein described;

Thence continuing along the center of Logan Horns Mill Road, the Grantor's Northeasterly property line, the Southwesterly property line of the aforementioned Amnah parcel and the Westerly property line of a parcel of land conveyed to Franklin Holcomb in Official Record 235, Page 452 the following five (5) courses:

- 1) S 35° 41' 04" E a distance of 123.15 feet to a "PK" nail found;
- 2) S 43° 48' 34" E a distance of 131.92 feet to a "PK" nail found;
- 3) S 50° 03' 10" E a distance of 170.06 feet to a "PK" nail found;
- 4) S 46° 28' 15" E a distance of 123.26 feet to a "PK" nail found;
- 5) S 34° 04' 03" E a distance of 39.56 feet to a point;

Thence leaving the center of Logan Horns Mill Road and the Grantor's property line and through the Grantor's lands the following five (2) courses:

1) \$ 80° 49' 06" W a distance of 97.44 feet to an iron pin set (passing an iron pin set at 27.52 feet);

2) S 56° 51' 59" W a distance of 33.55 feet to a point, said point being a property corner of the Grantor and the Southeasterly property corner of the aforementioned Wentz parcel and bears S 56° 51' 59" W a distance of 14.58 feet from an iron pin found with a plastic identification cap inscribed "6378";

Thence along the Grantor's property lines and the Easterly property line of the aforementioned Wentz parcel the following three (3) courses:

- 1) N 49° 46' 58" W a distance of 130.19 feet to a point;
- 2) N 41° 37' 22" W a distance of 289.63 feet to a point;
- 3) N 04° 03' 19" E a distance of 155.79 feet (passing iron pins found at 19.90 feet and 116.68 feet with plastic identification caps inscribed "6378") to the point of beginning, containing 1.269 acres, more or less, and being subject to all legal easements and rights of way of record.

All iron pins set are 5/8-inch iron pins 30" in length with plastic identification caps inscribed "CASSELL S-6378."

The bearing system for this description is based on the West line of the Northeast Quarter of Section 26, Township 15, Range 17 which bears N 04° 03'19" E and is for determination of angles only.

This description was prepared on Dec. 5, 2003 by Jerry L. Cassell, Ohio Professional Surveyor No. 6378 and is based on an actual field survey of the premises in June of 2001 and existing public records.

JERRY L CASSELL S-6378

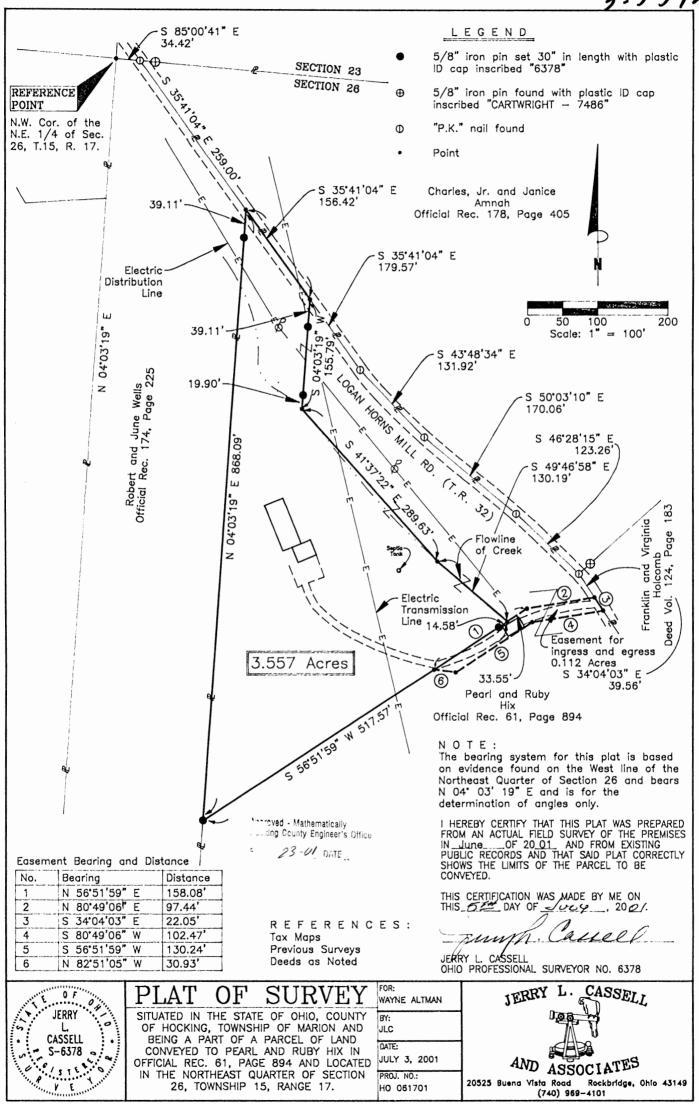
Jerry V. Cassell, P.S.

Approved - Mathematically

BY WHE FN DATE 12-09-03

Hocking County Engineer's Office

CONDITIONAL APPROVAL/ TRANSFER Not to be used as separate building site or transferred as an independent parcel in the future without Planning Commission and/or Health Department approval



HO 061701

Description of an Ingress and Egress Easement

Situated in the State of Ohio, County of Hocking, Township of Marion and being a part of a parcel of land conveyed to Pearl and Ruby Hix (hereinafter referred to as "Grantor") in Official Record 61, Page 894 and located in the Northeast Quarter of Section 26, Township 15, Range 17 and being more particularly described as follows:

Commencing for reference at the Northwest corner of the Northeast Quarter of Section 26, Township 15, Range 17;

Thence S 85° 00' 41" E along the North line of Section 26 a distance of 34.42 feet to a "PK" nail found, said "PK" nail being in the center of Logan Horns Mill Road (Township Road 32), the Easterly property corner of a parcel of land conveyed to Charles, Jr. and Janice Amnah in Official Record 178, Page 405 and on the Northerly Property line of a parcel of land as conveyed to Robert and June Wells in Official Record 174, Page 225;

Thence along the center of Logan Horns Mill Road the following five (5) courses:

- 1) S 35° 41' 04" E a distance of 538.57 feet to a "PK" nail found;
- 2) S 43° 48' 34" E a distance of 131.92 feet to a "PK" nail found;
- 3) S 50° 03' 10" E a distance of 170.06 feet to a "PK" nail found;
- 4) S 46° 28' 15" E a distance of 123.26 feet to a "PK" nail found:
- 5) S 34° 04' 03" E a distance of 39.56 feet to a point, said point being on the Grantor's Northeasterly property line and the <u>TRUE POINT OF BEGINNING</u> for the easement herein described:

Thence continuing S 34° 04' 03" E along the center of Logan Horns Mill Road and the Grantor's Northeasterly property line a distance of 22.05 feet to a point;

Thence through the Grantor's lands the following five (5) courses:

- 1) S 80° 49' 06" W a distance of 102.47 feet to a point;
- 2) S 56° 51' 59" W a distance of 130.24 feet to a point;
- 3) N 82° 51' 05" W a distance of 30.93 feet to a point;
- 4) N 56° 51' 59" E a distance of 158.08 feet to a point (passing an iron pin set at 109.95 feet);

5) N 80° 49' 06" E a distance of 97.44 feet to the point of beginning, containing 0.112 acres, more or less, and being subject to all legal easements and rights of way of record.

All iron pins set are 5/8-inch iron pins 30" in length with plastic identification caps inscribed "6378."

The bearing system for this description is based on the West line of the Northeast Quarter of Section 26, Township 15, Range 17 which bears N 04° 03'19" E and is for determination of angles only.

This description was prepared on July 5, 2001 by Jerry L. Cassell, Ohio Professional Surveyor No. 6378 and is based on an actual field survey of the premises in June of 2001 and existing public records.

tived - 1 Namemanically ting County Engineer's Office

MWB-DATE_7-2301 Easement Only

Lungh. Cassell

Description of a 3.557 Acre Tract

Situated in the State of Ohio, County of Hocking, Township of Marion and being a part of a parcel of land conveyed to Pearl and Ruby Hix (hereinafter referred to as "Grantor") in Official Record 61, Page 894 and located in the Northeast Quarter of Section 26, Township 15, Range 17 and being more particularly described as follows:

Commencing for reference at the Northwest corner of the Northeast Quarter of Section 26, Township 15, Range 17;

Thence S 85° 00' 41" E along the North line of Section 26 a distance of 34.42 feet to a "PK" nail found, said "PK" nail being in the center of Logan Horns Mill Road (Township Road 32), the Easterly property corner of a parcel of land conveyed to Charles, Jr. and Janice Amnah in Official Record 178, Page 405 and on the Northerly Property line of a parcel of land as conveyed to Robert and June Wells in Official Record 174, Page 225;

Thence S 35° 41′ 04″ E along the center of Logan Horns Mill Road, the Northerly property line of the aforementioned Wells parcel and the Southwesterly property line of the aforementioned Amnah parcel a distance of 259.00 feet to a point, said point being the <u>TRUE POINT OF BEGINNING</u> for the parcel herein described;

Thence continuing S 35° 41' 04" E along the center of Logan Horns Mill Road and the Grantor's Northeasterly property line a distance of 156.42 feet to a point;

Thence S 04° 03' 19" W through the Grantor's lands a distance of 155.79 feet (passing iron pins set at 39.11 feet and 135.89 feet) to a point in the flowline of a creek;

Thence through the Grantor's lands and with the flowline of said creek the following two (2) courses:

- 1) S 41° 37' 22" E a distance of 289.63 feet to a point;
- 2) S 49° 46' 58" E a distance of 130.19 feet to a point;

Thence continuing through the Grantor's lands S 56° 51' 59" W a distance of 517.57 feet to an iron pin set (passing an iron pin set at 14.58 feet), said iron pin being on the Grantor's Westerly property line and the Easterly property line of the aforementioned Wells parcel;

Thence N 04° 03′ 19″ E along the Grantor's Westerly property line and the Easterly property line of the aforementioned Wells parcel a distance of 868.09 feet (passing an iron pin set at 828.98 feet) to the point of beginning, containing 3.557 acres, more or less, and being subject to all legal easements and rights of way of record.

All iron pins set are 5/8-inch iron pins 30" in length with plastic identification caps inscribed "6378."


The bearing system for this description is based on the West line of the Northeast Quarter of Section 26, Township 15, Range 17 which bears N 04° 03'19" E and is for determination of angles only.

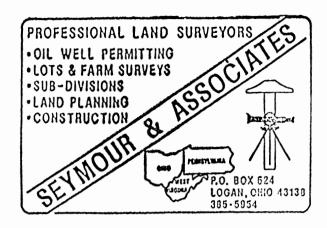
This description was prepared on July 5, 2001 by Jerry L. Cassell, Ohio Professional Surveyor No. 6378 and is based on an actual field survey of the premises in June of 2001 and existing public records.

roved - Mathematically Liking County Engineer's Office

on MWD DATE 7-23-01

jungh. Cassell





Description of Survey for James Larimer

Being a part of the tract of land in the name of Rodney and Delores McGomery as recorded in Deed Book 193 at page 331, Hocking County Recorder's Office, said tract being a part of the southwest quarter of Section 26, T15N, R17W, Marion Township, Hocking County, State of Ohio, and more particularly described as follows:

Beginning, for reference, at a stone found on the southwest corner of the southeast quarter of the southwest quarter of Section 26, T15N, R17W;

Thence with the west line of a 4.22 acre tract as recorded in Deed Book 90 at page 578, North 18 degrees 25 minutes 25 seconds East a distance of 66.82 feet to an iron pipe found on the northwest corner of said 4.22 acre tract;

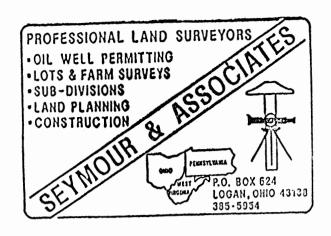
Thence with the north line of said 4.22 acre tract, North 83 degrees 52 minutes 01 second East a distance of 677.31 feet to a point being the principal place of beginning of the tract herein described from which a 5/8" iron pin with a plastic identification cap set for reference bears South 21 degrees 12 minutes 47 seconds west a distance of 0.94 feet;

Thence leaving the north line of said 4.22 acre tract, North 21 degrees 12 minutes 47 seconds East a distance of 33.34 feet to a 5/8" iron pin with a plastic identification cap set;

Thence South 77 degrees 57 minutes 27 seconds East a distance of 94.94 feet to a 5/8" iron pin with a plastic identification cap set on the north line of the 4.22 acre tract;

Thence with the north line of said 4.22 acre tract, South 83 degrees 52 minutes 01 second West a distance of 105.53 feet to the principal place of beginning, containing 0.0359 acre, more or less, subject to all easements of record.

page 1 of 2
[continued]



Description of Survey for James Larimer [continued from page 1]

The bearings used in the above described tract were derived from a previous survey and are for the determination of angles only.

The above described tract was surveyed by George F. Seymour, Ohio Registered Surveyor No. 6044, January 22, 1990.

> William Contraction of the Contr GEORGE F. SEYMOUR S-6044

Approved - Mathematically taking County Engineer's office MAN Date 1-25-90

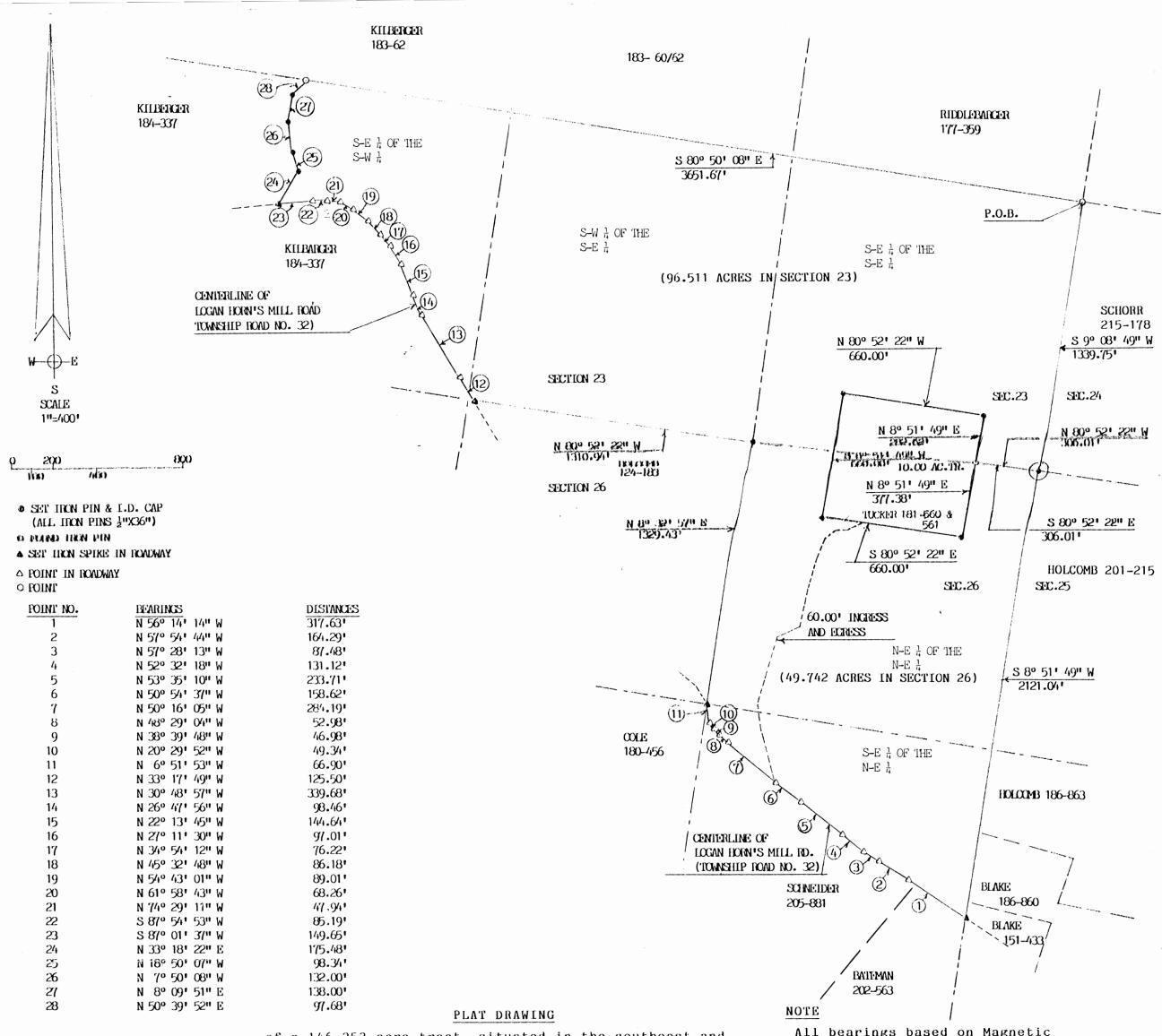
APPROVED LOGAN-HOCKING COUNTY HEALTH DEPT.

Date JAN 26, 1990 KRM

CONDITIONAL APPROVAL/TRANSFER-Not to be used as separate building site or transferred as an independent parcel in the future without Planning Commission and/or health Dept. approval.

SUBDIVISION REGULATIONS WAIVED PENDING HEALTH DEPT. APPROVAL-On Remainden

DATE 1-25-90



of a 146.253 acre tract, situated in the southeast and the southwest quarter of the southeast quarter and the southeast quarter of the southwest quarter of Section 23, also situated in the northeast and the southeast quarters of the northeast quarter of Section 26, T-15-N, R-17-W, Marion Township, Hocking County, State of Ohio.

All bearings based on Magnetic
North and are to be used to denote
angles only.
Being a survey in meets and bounds
of the property of Larry E. and
Marsha K. Tucker, as delineated in
the First Tract and Second Tract
of Volume 181, Pages 560 & 561 of
the Hocking County Recorders
Office.

Based on a actual survey of the premises in January 1991, under the direct supervision of Ronald M. Sharrett p.s. 5167.

Ronally Sharett

DATE 3-1-9/

R. M.
SHARRETT

5167

SONAL SURVEY

Approved - Mathematically
Hocking County Engineer's office
By MACAL Date 3-7-9

SUBDIVISION REGULATIONS WAIVED

BY CoPlanning CommDATE 3 2-25-91

R. M. SHARRETT & ASSOCIATES

LEGAL DESCRIPTION

146.253 ACRE TRACT

Being situated in the southeast and the southwest quarter of the southeast quarter and the southeast quarter of the southwest quarter of the southwest quarter of Section 23, also situated in the northeast and the southeast quarters of the northeast quarter of Section 26, T-15-N, R-17-W, Marion Township, Hocking County, State of Ohio and being more particularly described as follows;

PLACE OF BEGINNING, being at a found iron pin, located at the northeast corner of the southeast quarter of the southeast quarter of Section 23;

Thence, with the eastline of Section 23, South 9° 08' 49" West, a distance of 1339.75 feet to a set iron pin, located at the southeast corner of Section 23;

thence, with the southline of Section 23, North 80° 52' 22" West, a distance of 306.01 feet to a point, being on the eastline of a 10.00 acre tract, property of Larry and Marsha Tucker, Volume 181, Page 560 and 561;

thence, leaving the southline of Section 23 and with the propertyline of the propertyline of the 10.00 acre tract, the following five (5) courses and distances, North 8° 51' 49" East, a distance of 282.62 feet to a set iron pin;

thence, North 80° 52' 22" West, a distance of 660.00 feet to a set iron pin;

thence, South 8° 51' 49" West, a distance of 660.00 feet to a set iron pin, passing the northline of Section 26 at 282.62 feet;

thence, South 80° 52' 22" East, a distance of 660.00 feet to a set iron pin;

thence, North 8° 51' 49" East, a distance of 377.38 feet to a point, being on the northline of Section 26;

thence, with the northline of Section 26, South 80° 52' 22" East, a distance of 306.01 feet to a set iron pin, being at the northeast corner of Section 26;

thence, with the eastline of Section 26, South 8° 51' 49" West, a distance of 2121.04 feet to a set iron spike, being in the centerline of Logan Horn's Mill Road (Township Road No. 32);

thence, leaving the eastline of Section 26 and with the following eleven (11) courses and distances, North 56° 14' 14" West, a distance of 317.63 feet to a point;

thence, North 57° 54' 44" West, a distance of 164.29 feet to a point; thence, North 57° 28' 13" West, a distance of 87.48 feet to a point; thence, North 52° 32' 18" West, a distance of 131.12 feet to a point; thence, North 53° 35' 10" West, a distance of 233.71 feet to a point; thence, North 50° 54' 37" West, a distance of 158.62 feet to a point; thence, North 50° 16' 05" West, a distance of 284.19 feet to a point; thence, North 48° 29' 04" West, a distance of 52.98 feet to a point;

thence, North 48° 29' 04" West, a distance of 52.98 feet to a point; thence, North 38° 39' 48" West, a distance of 46.98 feet to a point;

thence, North 20° 29' 52" West, a distance of 49.34 feet to a point; thence, North 6° 51' 53" West, a distance of 66.90 feet to a set iron spike, being on the westline of the northeast quarter of the northeast quarter of Section 26;

thence, leaving the centerline of Logan Horn's Mill Road and with the westline of the aforementioned quarter-quarter, North 8° 32' 57" East, a distance of 1329.43 feet to a set iron pin, being on the northline of Section 26 and the southline of Section 23;

thence, with the southline of Section 23, North 80° 52' 22" West, a distance of 1310.94 feet to a set iron spike, being in the centerline of Logan Horn's Mill Road;

thence, leaving the southline of Section 23 and with the centerline of Logan Horn's Mill Road, the following twelve (12) courses and distances, North 33° 17' 49" West, a distance of 125.50 feet to a point;

North 33° 17' 49" West, a distance of 125.50 feet to a point; thence, North 30° 48' 57" West, a distance of 339.68 feet to a point; thence, North 26° 47' 56" West, a distance of 98.46 feet to a point; thence, North 22° 13' 45" West, a distance of 144.64 feet to a point; thence, North 27° 11' 30" West, a distance of 97.01 feet to a point; thence, North 34° 54' 12" West, a distance of 76.22 feet to a point; thence, North 45° 32' 48" West, a distance of 86.18 feet to a point; thence, North 54° 43' 01" West, a distance of 89.01 feet to a point;

thence, North 61° 58' 43" West, a distance of 68.26 feet to a point; thence, North 74° 29' 11" West, a distance of 47.94 feet to a point; thence, South 87° 54' 53" West, a distance of 85.19 feet to a point; thence, South 87° 01' 37" West, a distance of 149.65 feet to a set iron spike, being at a intersection of the old abandoned county road;

thence, leaving the centerline of Logan Horn's Mill Road and with the old abandoned county road, the following five (5) courses and distances, North 33° 18' 22" East, a distance of 175.48 feet to a set inon pin; thence, North 18° 50' 07" West, a distance of 98.34 feet to a set iron pin;

thence, North 18° 50' 07" West, a distance of 98.34 feet to a set iron ping thence, North 7° 50' 08" West, a distance of 132.00 feet to a set iron pin;

thence, North 8° 09' 51" East, a distance of 138.00 feet to a set iron pin;

thence, North 50° 39' 52" East, a distance of 97.68 feet to a found iron pin with surveyors I.D. cap, iron pin being on the northline of the southeast quarter of the southwest quarter of Section 23;

thence, with the aforementioned northline and the northline of the southwest and southeast quarters of the southeast quarter, South 80° 50' 08" East, a distance of 3651.67 feet to the **PLACE OF BEGINNING**, containing 146.253 acres more or less, having 96.511 acres in Section 23 and 49.742 acres in Section 26, all being subject to all legal easements and right-of-ways.

Being a survey in meets and bounds of the property of Larry E. and Marsha K. Tucker, as delineated in the First and Second Tracts of Volume 181, Pages 560 and 561 of the Hocking County Recorders Office. Excepting a 10.00 acre tract. to be retained by grantor.

10.00 acre tract, to be retained by grantor. All bearings based on Magnetic North and are to be used to denote angles only. All set iron pins are $\frac{1}{2}$ " in Diameter, by 36" in length, with surveyors I.D. cap.

Based on a actual survey of the premises in January 1991, under the direct supervision of Ronald M. Sharrett p.s. 5167.

DATE 3-1-9

Approved - Mathematically
Hocking County Engineer's office
By MAN Date 3-11-91

SUBDIVISION REGULATIONS WAIVED

Grade My Sharre

By Co Planning CommDATE 2-25-91

R. M.
SHARRETT
5167
5167

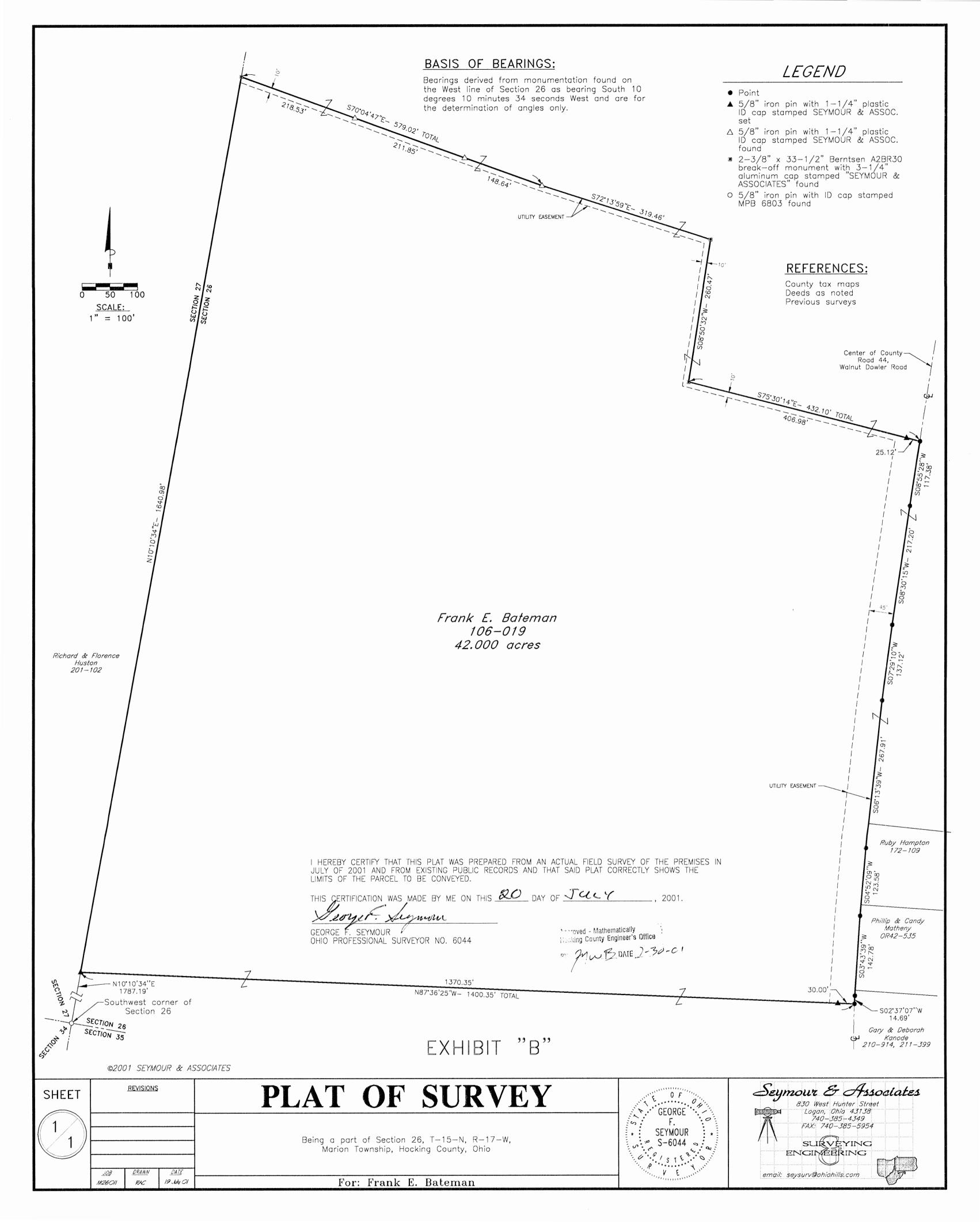


EXHIBIT "A" 42.000 ACRE TRACT

Being a part of the tract of land that is now or formerly in the name of Frank E. Bateman, as recorded in Deed Book 106 at page 019, Hocking County Recorder's Office, said tract being a part of Section 26, T15N, R17W, Marion Township, Hocking County, State of Ohio, and being more particularly described as follows:

Beginning at a 5/8" X 30" iron pin with a plastic identification cap set on the West line of Section 26 from which an iron pin with a plastic identification cap stamped "MPB-6803" found at the Southwest corner of Section 26, bears, South 10 degrees 10 minutes 34 seconds West a distance of 1,787.19 feet;

Thence along the West line of Section 26, North 10 degrees 10 minutes 34 seconds East a distance of 1,640.98 feet to a 2 3/8" X 33 ½" Berntsen A2BR30 break-off monument with a 3 1/4" aluminum cap stamped "Seymour & Associates" found;

Thence leaving the West line of Section 26, South 70 degrees 04 minutes 47 seconds East, passing through 5/8" X 30" iron pins with a plastic identification caps stamped "Seymour & Associates" found at 218.53 feet and 430.38 feet, going a total distance of 579.02 feet to a 5/8" X 30" iron pin with a plastic identification cap stamped "Seymour & Associates" found;

Thence South 72 degrees 13 minutes 59 seconds East a distance of 319.46 feet to a 2 3/8" X 33 ½" Berntsen A2BR30 break-off monument with a 3 1/4" aluminum cap stamped "Seymour & Associates" found;

Thence South 08 degrees 50 minutes 32 seconds West a distance of 260.47 feet to a 2 3/8" X 33 ½" Berntsen A2BR30 break-off monument with a 3 1/4" aluminum cap stamped "Seymour & Associates" found;

Thence South 75 degrees 30 minutes 14 seconds East, passing through a 5/8" X 30" iron pin with a plastic identification cap set at 406.98 feet, going a total distance of 432.10 feet to a point in the center of Walnut-Dowler Road, County Road 44;

Thence along the center of County Road 44, the following seven courses:

- 1. South 08 degrees 55 minutes 28 seconds West a distance of 117.38 feet to a point;
- 2. South 08 degrees 30 minutes 15 seconds West a distance of 217.20 feet to a point;
- 3. South 07 degrees 29 minutes 10 seconds West a distance of 137.12 feet to a point;
- 4. South 06 degrees 13 minutes 39 seconds West a distance of 267.91 feet to a point;
- 5. South 04 degrees 52 minutes 09 seconds West a distance of 123.58 feet to a point;
- 6. South 03 degrees 43 minutes 39 seconds West a distance of 142.78 feet to a point, and;
- 7. South 02 degrees 37 minutes 07 seconds West a distance of 14.69 feet to a point;

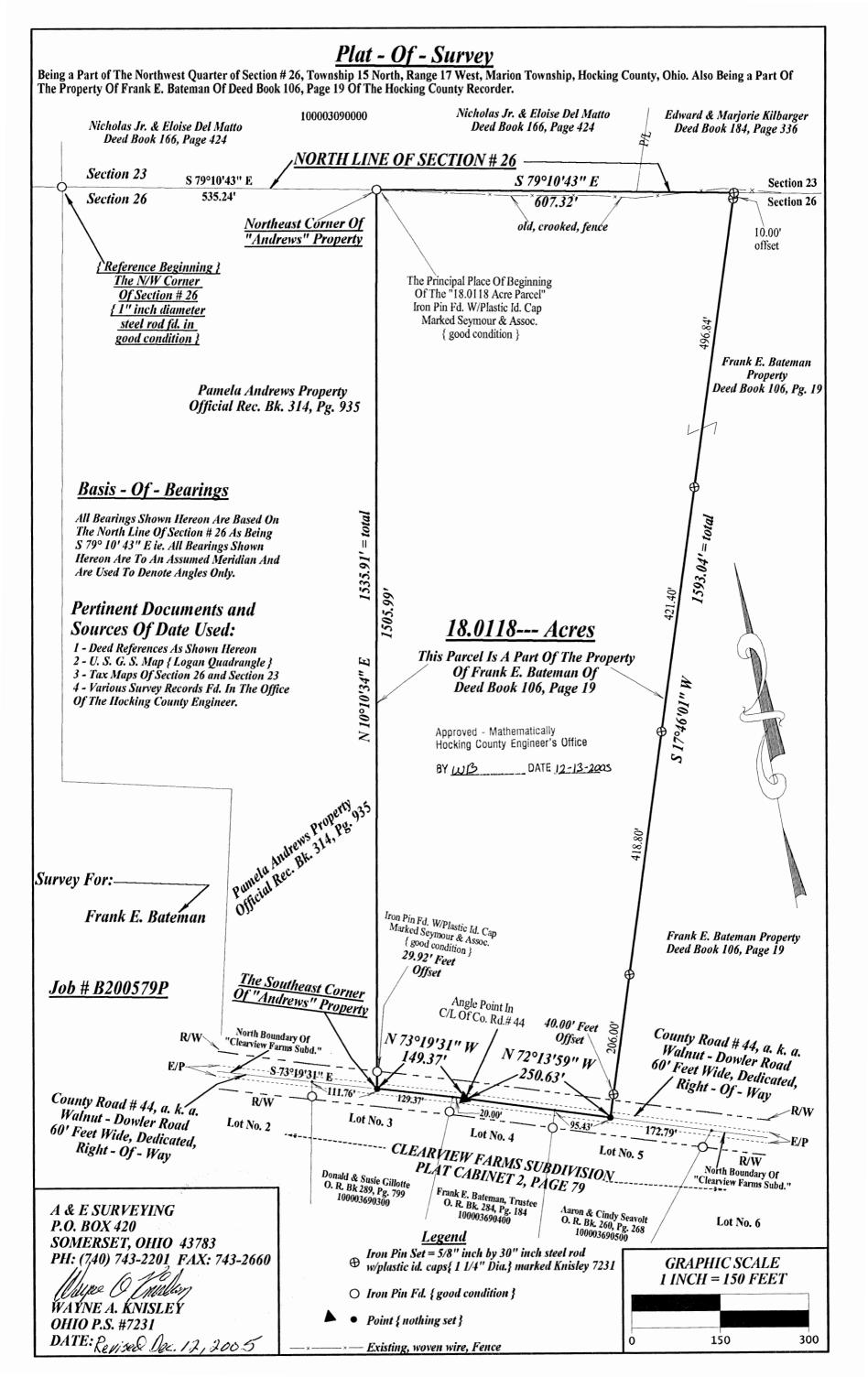
Thence leaving the center of County Road 44, North 87 degrees 36 minutes 25 seconds West, passing through a 5/8" X 30" iron pin with a plastic identification cap set at 30.00 feet, going a total distance of 1,400.35 feet to the point of beginning containing 42.000 acres, more or less, and subject to the right-of-way of County Road 44 and all easements of record.

The above described tract is subject to a 10.00 foot wide, non-exclusive, utility easement being reserved by the grantor herein, his heirs and assigns, along the North lines of the above described tract and also a 45.00 foot wide, non-exclusive, utility easement reserved by the grantor herein, his heirs and assigns, along the East line of the above described tract as shown on the attached plat marked "Exhibit B" and made a part hereof.

All 5/8" X 30" iron pins with plastic identification caps set are stamped "Seymour & Associates".

The bearings used in the above described tract were based on monumentation found on the West line of Section 26 as bearing, South 10 degrees 10 minutes 34 seconds West and are for the determination of angles only.

The above described tract was surveyed by George F. Seymour, Ohio Professional Surveyor No. 6044, in July of 2001.



DEED DESCRIPTION 18.0118 ACRES FRANK E. BATEMAN PROPERTY { PART }

BEING A PART OF A 40 + - ACRE TRACT IN THE NORTHWEST QUARTER OF SECTION # 26, TOWNSHIP 15 NORTH, RANGE, 17 WEST, MARION TOWNSHIP, HOCKING COUNTY, OHIO { ALSO BEING A PART OF THE SECOND TRACT OF THE PROPERTY OF FRANK E. BATEMAN OF DEED BOOK 106, PAGE 19 OF THE HOCKING COUNTY RECORDER } AND BEING MORE PARTICULARLY DESCRIBED AS FOLLOWS:

<u>BEGINNING</u>, FOR REFERENCE, AT AN EXISTING IRON PIN MARKING THE NORTHWEST CORNER OF SECTION # 26;

THENCE S 79° 10' 43" E 535.24 FEET, IN THE NORTH LINE OF SECTION # 26, TO AN EXISTING IRON PIN MARKING THE NORTHEAST CORNER OF THE PROPERTY OF <u>PAMELA ANDREWS</u> OF OFFICIAL RECORD BOOK 314, PAGE 935 AND THE <u>PRINCIPAL PLACE OF BEGINNING</u> OF THIS 18.0118 ACRE PARCEL TO BE DESCRIBED;

[THE FOLLOWING "18.0118 ACRE PARCEL" TO BE DESCRIBED IS **BOUNDED ON** THE **NORTH BY** THE NORTH LINE OF SECTION # 26 AND BY THE PROPERTIES, RESPECTIVELY, OF <u>NICHOLAS Jr. and ELOISE DEL MATTO</u> OF DEED BOOK 166, PAGE 424 **AND BY** THE PROPERTY OF <u>EDWARD and MARJORIE KILBARGER</u> OF DEED BOOK 184, PAGE 336, BOUNDED ON THE **EAST BY** THE AFORESAID "FRANK E. BATEMAN" PROPERTY, BOUNDED ON THE **SOUTH BY** THE CENTER OF <u>COUNTY ROAD # 44</u>, A. K. A. <u>WALNUT – DOWLER ROAD</u> **AND BY** THE NORTH BOUNDARY OF THE <u>CLEARVIEW FARMS SUBDIVISION</u> OF PLAT CABINET 2, PAGE 79 AND IS BOUNDED ON THE **WEST BY** THE AFORESAID "PAMELA ANDREWS" PROPERTY]

THENCE, FROM THE "PRINCIPAL PLACE OF BEGINNING", LEAVING SAID "ANDREWS" PROPERTY, S 79° 10' 43" E 607.32 FEET, IN THE NORTH LINE OF SECTION # 26, TO AN IRON PIN SET;

THENCE, LEAVING THE "NORTH LINE OF SECTION # 26", S 17° 46' 01" W 1593.04 FEET TO A POINT IN THE CENTER OF "COUNTY ROAD # 44" AND IN THE NORTH BOUNDARY OF THE AFORESAID "CLEARVIEW FARMS SUBDIVISION", PASSING IRON PINS SET AT 10.00 FEET, 506.84 FEET, 928.24 FEET, 1347.04 FEET AND 1553.04 FEET;

THENCE, WITH THE CENTER OF "COUNTY ROAD # 44" { A. K. A. WALNUT – DOWLER ROAD } AND IN THE NORTH BOUNDARY OF SAID "CLEARVIEW FARMS" SUBDIVISION", THE FOLLOWING TWO [2] COURSES ARE TO POINTS { nothing set }:

<u>COURSE # 1</u> = N 77° 13' 59" W 250.63 FEET, PASSING THROUGH THE NORTHEAST CORNER OF <u>LOT # 4</u> IN SAID <u>"CLEARVIEW FARMS SUBDIVISION"</u>, AT 95.43 FEET;

<u>COURSE # 2</u> = N 73° 19' 31" W 149.37 FEET TO A POINT IN THE SOUTHEAST CORNER OF THE AFORESAID <u>"PAMELA ANDREWS"</u> PROPERTY, PASSING THROUGH THE NORTHEAST CORNER OF <u>LOT # 3</u> IN THE <u>"CLEARVIEW FARMS SUBDIVISION"</u> AT 20.00 FEET;

THENCE, **LEAVING** "COUNTY ROAD # 44" AND SAID "CLEARVIEW FARMS SUBDIVISION", N 10° 10' 34" E 1535.91 FEET, IN THE EAST BOUNDARY OF THE AFORESAID "ANDREWS" PROPERTY, TO THE "PRINCIPAL PLACE OF BEGINNING" OF THIS "18.0118 ACRES PARCEL", **PASSING** AN EXISTING IRON PIN AT 29.92 FEET.

THE PARCEL AS DESCRIBED CONTAINS <u>18.0118 ACRES</u>, MORE OR LESS, SUBJECT TO ALL LEGAL HIGHWAYS AND EASEMENTS OF RECORD.

THE BEARINGS IN THE ABOVE DESCRIPTION ARE BASED ON THE NORTH LINE OF SECTION #26 AS BEING S 79° 10' 43" E ie. ALL BEARINGS DESCRIBED HEREIN ARE TO AN ASSUMED MERIDIAN AND ARE USED TO DENOTE ANGLES ONLY.

THE ABOVE DESCRIPTION IS BASED ON A FIELD SURVEY MADE BY A & E SURVEYING ON DECEMBER 9, 2005. SEE PLAT ATTACHED.

ALL IRON PINS SET ARE 5/8 INCH BY 30 INCH STEEL ROD WITH PLASTIC IDENTIFICATION CAPS { 1 1/4" INCH DIAMETER } MARKED KNISLEY 7231.

THE RIGHT OF WAY WIDTH OF "COUNTY ROAD # 44, A. K. A. WALNUT – DOWLER ROAD" IS [DEDICATED] 60.00 FEET AS DELINEATED IN PLAT CABINET 2, PAGE 79 OF THE HOCKING COUNTY RECORDER.

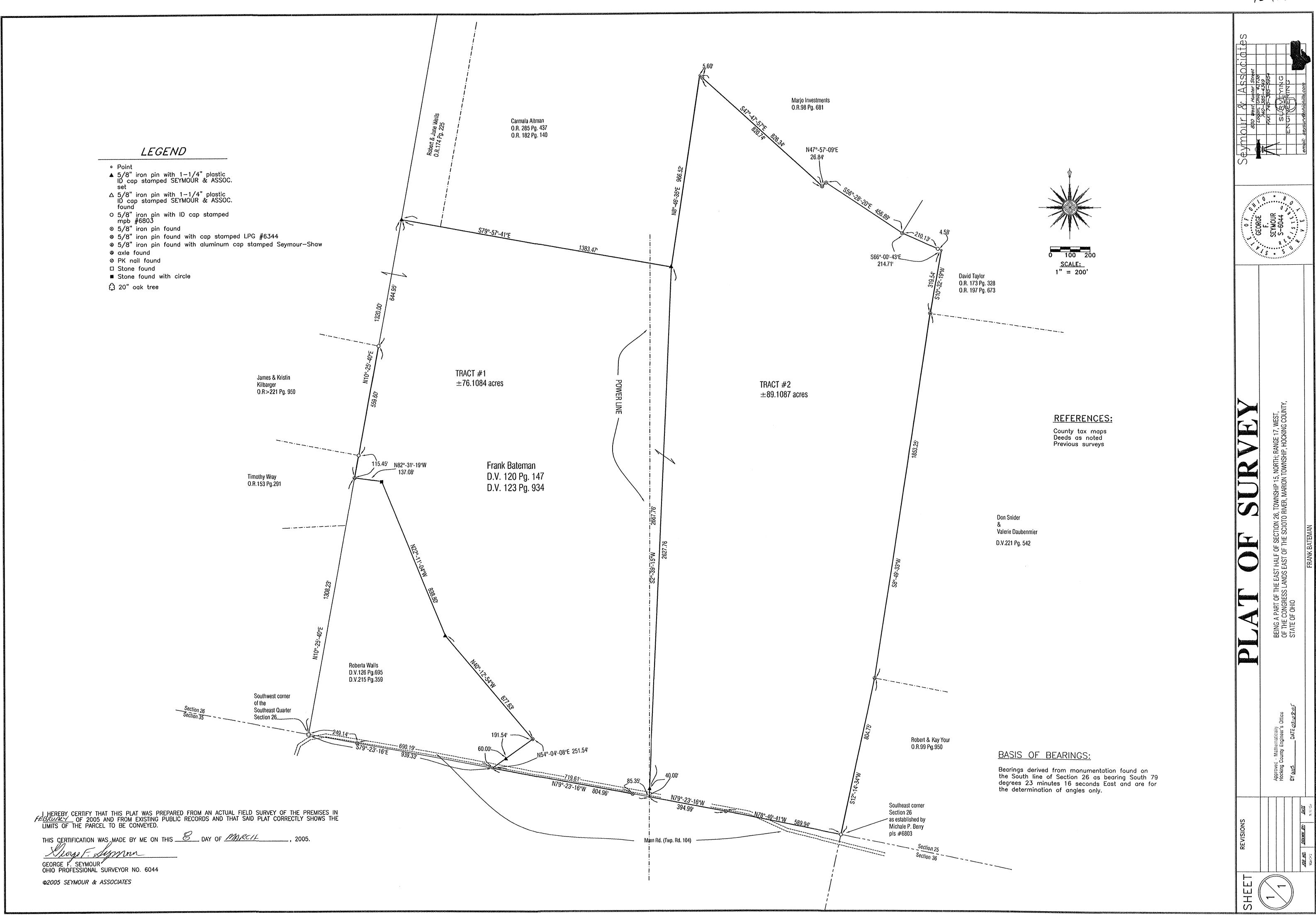
Approved - Mathematically Hocking County Engineer's Office

EY WB DATE 12-13-2005

A & E SURVEYING P. O. BOX 420 SOMERSET, OHIO 43783

PHONE: (749) 743-2201 FAX: 743-2660 WAYNE A. KNISLEY

OHIO REGISTERED SURVEYOR # 7231
DATE: Levised December 12, 2005



Approved - Mathematically Hocking County Engineer's Office

EXHIBIT "A" **76.1084 ACRE TRACT**

Ey wis DATE 03-09-05

Being a part of the tract of land that is now or formerly in the name of Frank E. Bateman, as recorded in Deed Book 120 at page 147 and Deed Book 123 at page 934, Hocking County Recorder's Office, said tract being a part of the East half of Section 26, T15N, R17W, Marion Township, Hocking County, State of Ohio, and being more particularly described as follows:

Beginning at a point on the South line of Section 26, within the right-of way of Mann Road (Township Road 104) and the Grantor's South line from which a stone found on the Southwest corner of the Southeast quarter of Section 26 bears North 79 degrees 23 minutes 16 seconds West passing through a 5/8" iron pin with a plastic identification cap stamped "LPG-6344" found at 690.19 feet, going a total distance of 939.33 feet;

Thence North 54 degrees 04 minutes 08 seconds East passing through a 5/8" X 30" iron pin with a 1 1/4" plastic identification cap stamped "Seymour & Associates" set at 60.00 feet, going a total distance of 251.54 feet to a 1 1/2" iron pin found;

Thence North 40 degrees 12 minutes 54 seconds West a distance of 677.63 feet to a 5/8" X 30" iron pin with a 1 1/4" plastic identification cap stamped "Seymour & Associates" set;

Thence North 22 degrees 11 minutes 04 seconds West a distance of 838.80 feet to a stone found with a 2" circle;

Thence North 82 degrees 31 minutes 19 seconds West a distance of 137.08 feet to an axle found on the West line of the Southeast quarter of Section 26;

Thence along said West line, North 10 degrees 25 minutes 40 seconds East, passing through a 5/8" iron pin with a plastic identification cap stamped "MPB-6803" found at 115.45 feet and at 675.05 feet, going a total distance of 1320.00 feet to a 5/8" X 30" iron pin with a 1 1/4" plastic identification cap stamped "Seymour & Associates" set;

Thence leaving said West line and along the Grantor's North line, South 79 degrees 57 minutes 41 seconds East a distance of 1383.47 feet to a 5/8" X 30" iron pin with a 1 1/4" plastic identification cap stamped "Seymour & Associates" set;

Thence with a new line through the Grantor's land, South 02 degrees 39 minutes 15 seconds West passing through a 5/8" X 30" iron pin with a 1 1/4" plastic identification cap stamped "Seymour & Associates" set at 2627.76 feet, going a total distance of 2667.76 feet to point on the South line of Section 26 and within the right-of-way of Mann Road (Township Road 104);

Thence along said south line and within said right-of-way, North 79 degrees 23 minutes 16 seconds West passing through a 5/8" iron pin with a plastic identification cap stamped "LPG-6344" found at 85.35 feet, going a total distance of 804.96 feet to the point of beginning containing 76.1084 acres, more or less, and subject to the right-of-way of Mann Road (Township Road 104) and all easements of record.

All 5/8" X 30" iron pins with 1 1/4" plastic identification caps set are stamped "Seymour & Associates".

The bearings used in the above described tract were based on monumentation found on the South line of Section 26 as bearing, South 79 degrees 23 minutes 16 seconds East and are for the determination of angles only.

The above described tract was surveyed by George F. Seymour, Ohio Professional Surveyor No. 6044, in February of 2005.

George F. Seymour, P.S. 6044

Seymour & Associates

EXHIBIT "A" 89.1087 ACRE TRACT

BY WE DATE 03-09-05

Being a part of the tract of land that is now or formerly in the name of Frank E. Bateman, as recorded in Deed Book 120 at page 147 and Deed Book 123 at page 934, Hocking County Recorder's Office, said tract being a part of the East half of Section 26, T15N, R17W, Marion Township, Hocking County, State of Ohio, and being more particularly described as follows:

Beginning at a 5/8" iron pin with a plastic identification cap stamped "MPB-6803" found on the Southeast corner of Section 26;

Thence along the South line of Section 26 and the Grantor's South line, North 78 degrees 40 minutes 41 seconds West a distance of 589.94 feet to a 5/8" iron pin with a plastic identification cap stamped "LPG-6344" found in the right-of way of Mann Road (Township Road 104);

Thence continuing along said South line of Section and Grantor and within said right-of-way, North 79 degrees 23 minutes 16 seconds West a distance of 394.99 feet to a point;

Thence leaving said South line of Section and Grantor and said right-of-way with a new line through the Grantor's land, North 02 degrees 39 minutes 15 seconds East, passing through a 5/8" X 30" iron pin with a 1 1/4" plastic identification cap stamped "Seymour & Associates" set at 40.00 feet, going a total distance of 2667.76 feet to a 5/8" X 30" iron pin with a 1 1/4" plastic identification cap stamped "Seymour & Associates" set;

Thence along the Grantor's West line, North 08 degrees 46 minutes 35 seconds East a distance of 966.52 feet to a point;

Thence along the Grantor's most Northerly line the following four courses:

- (1) South 47 degrees 47 minutes 57 seconds East passing through a 5/8" iron pin found at 5.60 feet, going a total distance of 826.34 feet to a 5/8" iron pin found;
- (2) North 47 degrees 57 minutes 09 seconds East a distance of 26.84 feet to a 5/8" iron pin found;
- (3) South 56 degrees 28 minutes 20 seconds East a distance of 456.89 feet to a 5/8" iron pin found and;
- (4) South 66 degrees 00 minutes 43 seconds East passing through a 5/8" iron pin with a plastic identification cap stamped "MPB-6803" found at 210.03 feet, going a total distance of 214.71 feet to a point on the East line of Section 26;

Thence along said East line of Section 26 and the Grantor's East line, the following three courses:

- (1) South 10 degrees 32 minutes 19 seconds West a distance of 319.54 feet to a 5/8" iron pin with an aluminum cap stamped "Seymour-Shaw" found;
- (2) South 08 degrees 49 minutes 33 seconds West a distance of 1853.25 feet to an axle found and;
- (3) South 12 degrees 14 minutes 34 seconds West a distance of 804.75 feet to the point of beginning containing 89.1087 acres, more or less, and subject to the right-of-way of Mann Road (Township Road 104) and all easements of record.

All 5/8" X 30" iron pins with 1 1/4" plastic identification caps set are stamped "Seymour & Associates".

The bearings used in the above described tract were based on monumentation found on the South line of Section 26 as bearing, South 79 degrees 23 minutes 16 seconds East and are for the determination of angles only.

The above described tract was surveyed by George F. Seymour, Ohio Professional Surveyor No. 6044, in February of 2005.

George F. Seymour, P.S. 60

CEORGE F SEYMOUR \$-8044 MARCH 8 05

Seymour & Associates 830 W. Hunter St. Logan, Ohio 43138

BETWO A PART OF THE SWILL OF SIE. ZL, MARTIN TUP. T-154, R-17W, MOCKETIC CO., 0420 NOTE: CHAS BEARENES WAS BARRED ON THE SOUTH LINES OF THE 1.625 A. YEART DEXENDED 20 VOL. 131, 86, 200, AS QUIDE NEA. OI AO'E. SELY COR. 1.625 Ac. WACT. VOL. 131, PG, 200 VOJCE OF FATOL THENDE, INC. VOL. 131, 8c, 200 +275.51 309.02 CAXA WELL LENOIDE Cq-CRAITIDETES) METAL 50.25 E. EE. FREEMAN FOLE PLOC. 0.226 AC. 608. VOL. 307, 96.66A & OR. VOL. 300, Ro. 526) 279.99 583° 43' 49" W 145,48 QUEERSNOWS: CONTY TAX DIATS J. EJ. ELLAKER denied to exercise DELEDS (AS NOVED) O.R. 128, Rs., 295 (SCALE :1"-20") 0 = \$6"X30" 2000 PANCS) W/ 1/4" DD CAP STAMPED "MOB 5-6803" (.CE) ENG COSZ "%= 0 BLAT DESPOSED FROM SURVEY MADE Approved - Mathematically APREX - 16, 2005 BY: Hocking County Engineer's Office (A-22.05) DATE 04-22-05 ECBS. CA SOCIAL CERENTEES OFFICE

DESCRIPTION OF 0.226 AC. TRACT

Being the tract of land transferred to Earl & Eva Freeman in Vol. 308, Pg. 526, Hocking Co. Official Records, situated in the SW 1/4 of Sec. 26, Marion Twp., T-15N, R-17W, Hocking Co., Ohio, and being more particularly described as follows:

Beginning at a point in the center of Co. Rd. No. 44, said point being the southeasterly corner of the 1.625 Ac. tract described in Vol. 131, Pg. 200;

Thence, with the centerline of said county road, S 26 degrees 51'06" E a distance of 34.93 ft. to a point;

Thence, with the north line of a tract described in O. R. Vol. 128, Pg. 295, S 83 degrees 43' 49" W, passing an iron pin set at 50.25 ft. and a 7/8" iron pipe found at 134.51 ft., going a total distance of 279.99 ft. to a 7/8" iron pipe found on the southeasterly corner the 0.13 Ac. tract described in Vol. 198, Pg. 488;

Thence, with the easterly line of said 0.13 Ac. tract, N 56 degrees 32' 27" W a distance of 53.70 ft. to an iron pin set on the south line of the previously cited 1.625 Ac. tract described in Vol. 131, Pg. 200;

Thence, with said south line, N 84 degrees 01' 40" E, passing a 7/8" iron pipe found at 275.51 ft., going a total distance of 309.02 ft. to the place of beginning, containing 0.226 acre, more or less, and being subject to the right-of-way of Co. Rd. 44 and all valid easements.

Cited bearings are based on the south line of the 1.625 Ac. tract described in Vol. 131, Pg. 200, as running N 84 degrees 01' 40" E.

All iron pins described as being set are 5/8" X 30" with a 1 1/4" I.D. cap stamped "M.P.B. S-6803".

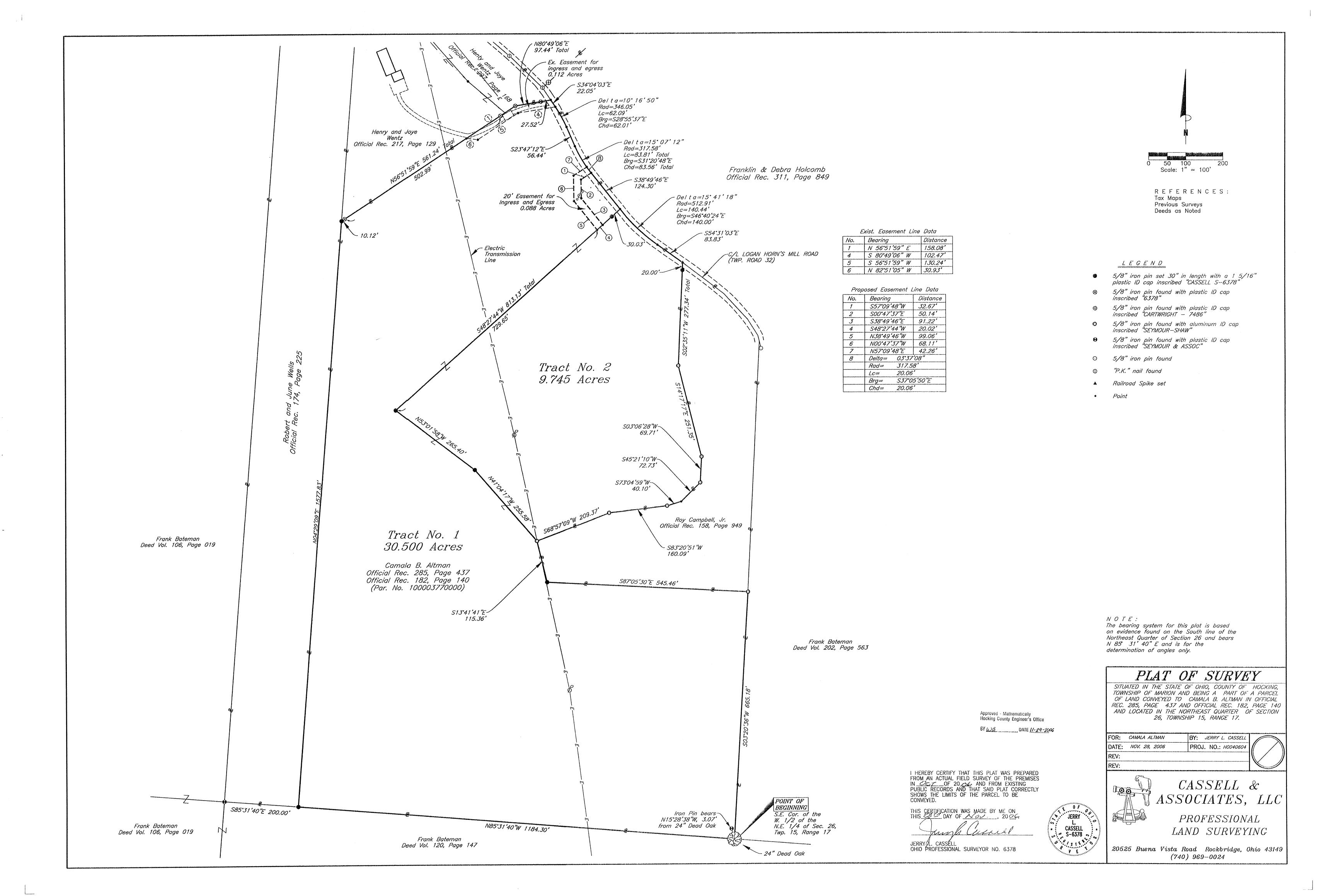
The above description is the result of an actual survey made by Michael P. Berry, Ohio Registered Surveyor No. 6803, on April 16, 2005.

Approved - Mathematically Hocking County Engineer's Office

BY WB DATE 04-22-05

Michael P. Berry

MEMBEL F.



DESCRIPTION OF A 30.500 ACRE PARCEL TRACT No. 1

Situated in the State of Ohio, County of Hocking, Township of Marion and being a part of a parcel of land conveyed to Camala B. Altman (hereinafter referred to as "Grantor") in Official Record 285, Page 437 and Official Record 182, Page 140 and located in the Northeast Quarter of Section 26, Township 15, Range 17 and being more particularly described as follows:

BEGINNING at a 24" dead Oak tree, said Oak tree being the Southeast corner of the West Half of the Northeast Quarter of Section 26, the Grantor's Southeasterly property corner, the Southwesterly property corner of a parcel of land conveyed to Frank Batemen in Deed Volume 202, Page 563 and on the Northerly property line of a parcel of land conveyed to Frank Bateman in Deed Volume 120, Page 147 and referenced by a 5/8 inch iron pin found with a plastic identification cap inscribed "SEYMOUR & ASSOC." bearing N 15° 28' 38" W a distance of 3.07 feet;

Thence N 85° 31' 40" W along the Grantor's Southerly property line and the Northerly property line of the aforementioned Batemen parcel as conveyed in Deed Volume 120, Page 147 a distance of 1184.30 feet to an iron pin set, said iron pin being the Grantor's Southwesterly property corner and the Southeasterly property corner of a parcel of land conveyed to Robert and June Wells in Official Record 174, Page 225;

Thence N 04° 29' 09" E along the Grantor's Westerly property line and the Easterly property line of the aforementioned Wells parcel a distance of 1577.83 feet to an iron pin set, said iron pin being the Grantor's Northwesterly property corner and the Southwesterly property corner of a parcel of land conveyed to Henry and Joye Wentz in Official Record 217. Page 129 and Official Record 297. Page 168:

Thence with the Grantor's Northerly property line and the Southerly property line of the aforementioned Wentz parcel the following two (2) courses:

- N 56° 51' 59" E a distance of 561.24 feet to a 5/8 inch iron pin found with a plastic identification cap inscribed "6378" (passing two 5/8 inch iron pins found with a plastic identification cap inscribed "6378" at 10.12 feet and 513.11 feet);
- 2) N 80° 49′ 06″ E a distance of 97.44 feet to a point (passing a 5/8 inch iron pin found with a plastic identification cap inscribed "6378" at 69.92 feet), said point being the Grantor's Northern most property corner, the Southeasterly property corner of the aforementioned Wentz parcel, on the Westerly property line of a parcel of land conveyed to Franklin and Debra Holcomb in Official Record 311, Page 849 and in the center of Logan Horn's Mill Road (Township Road 32);

Thence along the Grantor's Easterly property line, the Westerly property line of the aforementioned Holcomb parcel and with the center of Logan Horn's Mill Road the following five (5) courses:

- 1) S 34° 04' 03" E a distance of 22.05 feet to a point;
- 2) With a curve to the right having a delta angle of 10° 16' 50", a radius of 346.05 feet and a curve length of 62.09 feet, S 28° 55' 37" E a chord length of 62.01 feet to a point;
- 3) S 23° 47' 12" E a distance of 56.44 feet to a point;
- 4) With a curve to the left having a delta angle of 15° 07' 12", a radius of 317.58 feet and a curve length of 83.81 feet, S 31° 20' 48" E a chord length of 83.56 feet to a point;
- 5) S 38° 49' 46" E a distance of 124.30 feet to a point;

Thence leaving the center of Logan Horn's Mill Road and through the Grantor's lands the following three (3) courses:

- 1) S 48° 27' 44" W a distance of 813.13 feet to an iron pin set (passing an iron pin set at 30.03 feet);
- 2) S 53° 01' 58" E a distance of 265.40 feet to an iron pin set;
- 2) S 41° 04' 17" E a distance of 255.58 feet to a 5/8 inch iron pin found with an aluminum identification cap inscribed "SEYMOUR-SHAW", said iron pin being a property corner of the Grantor and a property corner of a parcel of land conveyed to Roy Campbell, Jr. in Official record 158, Page 949;

Thence S 13° 41' 41" E along the grantor's property line and the Westerly property line of the aforementioned Campbell parcel a distance of 115.36 feet to an iron pin set, said iron pin being a property corner of the Grantor and the Southwesterly property corner of the aforementioned Campbell parcel;

Thence S 87° 05' 30" E along the Grantor's property line and the Southerly property line of the aforementioned Campbell parcel a distance of 545.46 feet to a 5/8 inch iron pin found with an aluminum identification cap inscribed "SEYMOUR-SHAW", said iron pin being a property corner of the Grantor, the Southeasterly property corner of the aforementioned Campbell and on the Westerly property line of the aforementioned Bateman parcel as conveyed in Deed Volume 202, Page 563;

Thence S 03° 20' 36" W along the Grantor's Easterly property line and the Westerly property line of the aforementioned Bateman parcel as conveyed in Deed Volume 202, Page 563 a distance of 665.18 feet to the point of beginning, containing 30.500 Acres, more or less and subject to all legal easements and rights of way of record.

All iron pins set are 5/8-inch iron pins 30" in length with a 1 5/16 inch plastic identification caps inscribed "CASSELL S-6378."

The bearing system for this description is based on the South line of Northeast Quarter of Section 26 and bears N 85° 31' 40" W and is for the determination of angles only.

This description was prepared on November 28, 2006 by Jerry L. Cassell, Ohio Professional Surveyor No. 6378 and is based on an actual field survey of the premises in October of 2006 and existing public records.

Approved - Mathematically Hocking County Engineer's Office

BY W B DATE 11-29-2006

James Cassell, P.S.

DESCRIPTION OF A 9.745 ACRE PARCEL TRACT No. 2

Situated in the State of Ohio, County of Hocking, Township of Marion and being a part of a parcel of land conveyed to Camala B. Altman (hereinafter referred to as "Grantor") in Official Record 285, Page 437 and Official Record 182, Page 140 and located in the Northeast Quarter of Section 26, Township 15, Range 17 and being more particularly described as follows:

Commencing for reference at a 24" dead Oak tree, said Oak tree being the Southeast corner of the West Half of the Northeast Quarter of Section 26, the Grantor's Southeasterly property corner, the Southwesterly property corner of a parcel of land conveyed to Frank Batemen in Deed Volume 202, Page 563 and on the Northerly property line of a parcel of land conveyed to Frank Bateman in Deed Volume 120, Page 147 and referenced by a 5/8 inch iron pin found with a plastic identification cap inscribed "SEYMOUR & ASSOC" bearing N15° 28' 38" W a distance of 3.07 feet;

Thence N 03° 20' 36" E along the Grantor's Easterly property line and the Westerly property line of the aforementioned Batemen parcel as conveyed in Deed Volume 202, Page 563 a distance of 665.18 feet a 5/8 inch iron pin found with an aluminum identification cap inscribed "SEYMOUR-SHAW", said iron pin being a property corner of the Grantor and the Southeasterly property corner of a parcel of land conveyed to Roy Campbell, Jr. in Official record 158, Page 949;

Thence along the Grantor's property line and the Southerly and Westerly property line of the aforementioned Campbell parcel the following two (2) courses:

- 1) N 87° 05' 30" W a distance of 545.46 feet to an iron pin set;
- 2) N 13° 41′ 41″ W a distance of 115.36 feet to a 5/8 inch iron pin found with an aluminum identification cap inscribed "SEYMOUR-SHAW", said iron pin being a property corner of the Grantor, a property corner of the aforementioned Campbell parcel and <u>TRUE POINT OF BEGINNING</u> of the parcel herein described:

Thence through the Grantor's lands the following three (3) courses:

- 1) N 41° 04' 17" W a distance of 255.58 feet to an iron pin set:
- 2) N 53° 01' 58" W a distance of 265.40 feet to an iron pin set;
- 3) N 48° 27' 44" E a distance of 813.13 feet to a point (passing an iron pin set at 783.10 feet), said iron pin being on the Grantor's Easterly property line, the Westerly property line of a parcel of land conveyed to Franklin and Debra Holcomb in Official Record 311, Page 849 and in the center of Logan Horn's Mill Road (Township Road 32):

Thence with a curve to the left along the Grantor's Easterly property line, the Westerly property line of the aforementioned Holcomb parcel and the center of Logan Horn's Mill Road (Township Road 32) having a delta angle of 15° 41' 18", a radius of 512.91 feet and a length of curve of 140.44 feet, S 46° 40' 24" E a chord distance of 140.00 feet to a point;

Thence continuing along the Grantor's Easterly property line, the Westerly property line of the aforementioned Holcomb parcel and the center of Logan Horn's Mill Road S 54° 31' 03" E a distance of 83.83 feet to a railroad spike set, said railroad spike being the Grantor's Northeasterly property corner and the Northwesterly property corner of the aforementioned Campbell parcel;

Thence along the Grantor's Easterly property line and the Westerly property line of the aforementioned Campbell parcel the following seven (7) courses:

- 1) S 02° 35' 11" W a distance of 277.34 feet to a 5/8 inch iron pin found with an aluminum identification cap inscribed "SEYMOUR-SHAW" (passing an iron pin set at 20.00 feet);
- 2) S 14° 17' 17" E a distance of 251.35 feet to a 5/8 inch iron pin found with an aluminum identification cap inscribed "SEYMOUR-SHAW";
- 3) S 03° 06' 28" W a distance of 69.71 feet to a 5/8 inch iron pin found with an aluminum identification cap inscribed "SEYMOUR-SHAW";
- 4) S 45° 21' 10" W a distance of 72.73 feet to a point;
- 5) S 73° 04' 59" W a distance of 40.10 feet to a 5/8 inch iron pin found with an aluminum identification cap inscribed "SEYMOUR-SHAW";
- 6) S 83° 20' 51" W a distance of 160.09 feet to a 5/8 inch iron pin found with an aluminum identification cap inscribed "SEYMOUR-SHAW";
- 7) S 68° 57' 09" W a distance of 209.37 feet to the point of beginning, containing 9.745 Acres, more or less and subject to all legal easements and rights of way of record.

All iron pins set are 5/8-inch iron pins 30" in length with a 1 5/16 inch plastic identification caps inscribed "CASSELL S-6378."

The bearing system for this description is based on the South line of Northeast Quarter of Section 26 and bears N 85° 31′ 40″ W and is for the determination of angles only.

This description was prepared on November 28, 2006 by Jerry L. Cassell, Ohio Professional Surveyor No. 6378 and is based on an actual field survey of the premises in October of 2006 and existing public records.



Approved - Mathematically Hocking County Engineer's Office

BY W13 DATE 11-29-2006

Jerry L. Cassell, P.S.

DESCRIPTION OF A 20' EASEMENT FOR INGRESS AND EGRESS

Situated in the State of Ohio, County of Hocking, Township of Marion and being a part of a parcel of land conveyed to Camala B. Altman (hereinafter referred to as "Grantor") in Official Record 285, Page 437 and Official Record 182, Page 140 and located in the Northeast Quarter of Section 26, Township 15, Range 17 and being more particularly described as follows:

Commencing for reference at a 24" dead Oak tree, said Oak tree being the Southeast corner of the West Half of the Northeast Quarter of Section 26, the Grantor's Southeasterly property corner, the Southwesterly property corner of a parcel of land conveyed to Frank Batemen in Deed Volume 202, Page 563 and on the Northerly property line of a parcel of land conveyed to Frank Bateman in Deed Volume 120, Page 147 and referenced by a 5/8 inch iron pin found with a plastic identification cap inscribed "SEYMOUR & ASSOC." bearing N 15° 28' 38" W a distance of 3.07 feet;

Thence N 03° 20′ 36″ E along the Grantor's Easterly property line and the Westerly property line of the aforementioned Batemen parcel as conveyed in Deed Volume 202, Page 563 a distance of 655.18 feet to a 5/8 inch iron pin found with an aluminum identification cap inscribed "SEYMOUR – SHAW", said iron pin being a property corner of the Grantor and the Southeasterly property corner of a parcel of land conveyed to Roy Campbell, Jr. in Official Record 158, Page 949;

Thence with the Grantor's property line and the Southerly and Westerly property line of the aforementioned Campbell parcel the following two (2) courses:

- 1) N 87° 05' 30" W a distance of 545.46 feet to an iron pin set;
- 2) N 13° 41' 41" W a distance of 115.36 feet to a 5/8 inch iron pin found with an aluminum identification cap inscribed "SEYMOUR SHAW", said iron pin being a property corner of the Grantor and a property corner of the aforementioned Campbell parcel;

Thence through the Grantor's lands the following three (3) courses:

- 1) N 41° 04' 17" W a distance of 255.58 feet to a an iron pin set;
- 2) N 53° 01' 58" W a distance of 265.40 feet to an iron pin set;
- 3) N 48° 27' 44" E a distance of 729.65 feet to <u>THE TRUE POINT OF</u> **BEGINNING** for the easement herein described;

Thence through the Grantor's lands the following three (3) courses:

1) N 38° 49' 46" W a distance of 99.06 feet to a point;

- 2) N 00° 47' 37" W a distance of 68.11 feet to a point;
- 3) N 57° 09' 48" E a distance of 42.26 feet to a point, said point being on the Grantor's Easterly property line, the Westerly property line of a parcel of land conveyed to Franklin and Debra Holcomb in Official Record 311, Page 849 and in the center of Logan Horn's Mill Road (Township Road 32);

Thence along the Grantor's Easterly property line, the Westerly property line of the aforementioned Holcomb parcel and the center of Logan Horn's Mill Road with a curve to the left having a delta angle of 03° 37' 08", a radius of 317.58 feet and a curve length of 20.06 feet, S 37° 05' 50" E a chord length of 20.06 feet to a point;

Thence leaving the center of Logan Horn's Mill Road the following four (4) courses:

- 1) S 57° 09' 48" W a distance of 32.67 feet to a point;
- 2) N 00° 47' 37" E a distance of 50.14 feet to a point;
- 3) N 38° 49' 46" E a distance of 91.22 feet to a point;
- 4) S 48° 27' 44" W a distance of 20.02 feet to the point of beginning, containing 0.088 Acres, more or less and subject to all legal easements and rights of way of record.

All iron pins set are 5/8-inch iron pins 30" in length with a 1 5/16 inch plastic identification caps inscribed "CASSELL S-6378."

The bearing system for this description is based on the South line of Northeast Quarter of Section 26 and bears N 85° 31' 40" W and is for the determination of angles only.

This description was prepared on November 28, 2006 by Jerry L. Cassell, Ohio Professional Surveyor No. 6378 and is based on an actual field survey of the premises in October of 2006 and existing public records.

JERRY L. CASSELL S-6378

Approved - Mathematically Hocking County Engineer's Office

EY WB DATE 11-29-2006

N87-38'W 1.0 386. 18 MA SOLA. 3500000 Y P. N 6067.86 ORIGINIAL ON FILE W1.81 Donated, June 1982, by ALBERT W. SEABRIGHT, P.E., P.S. COUNTY ENGINEER 1949 - 1964 N45-18.N 678 24 Florence Bright Marin 26 1.PN5590.88 E 480.28 N49-07E 584-38 = 939.33

Florence Bright
Fart South Half South East Quarter Sec. 26
Marion Twp.

Being a part of the South half of the Southeast quarter of Section 26, Marion Township, T15N, R17W, Hocking County and State of Ohlo, and further described as follows:

Beginning at a stone at the southwest corner of said quarter section; thence with the south section line South 84 degrees - 38 minutes East 939.33 feet to a point in the road over the culvert; thence North 49 degrees - 07 minutes East 249.71 feet to an iron pin; thence North 45 degrees - 18 minutes West 678.24 feet to a point in the first hollow north of the house; thence following the said hollow, North 27 degrees - 26 minutes West 838.84 feet to a stone marked with a circle in the run bed; thence North 87 degrees - 38 inutes West 136.58 feet to an iron pin on the west line of said quarter section, a 14" Walnut bears South 27.9 feet, and a 7" blm bears North 5 degrees - 00 minutes East 19.6 feet; thence with the said west line of the quarter section, South 5 degrees - 13 minutes West 1308.13 feet to the place of beginning, containing 18.5027 Acres.

Donated, June 1982, by ALBERT W. SEABRIGHT, P.E., P.C COUNTY ENGINEER 1949 - 1962

DEING A PART OF THE SWA OF SEC. 26 MUREON TWIN THIS RATIN, HOCKENG CO. 0420 LONE CORD BERNOLD ARE DOED ON THE WEST LONE OF SE, IL AS DIMBEL WIO OAS E. 9. ¿c. MATTERY 09.42, 20, 535 F.E. DATEMAN W. 100, Ro. A रे हे 579.35 ALE 77 160.40. 1 = cq mine Therend 15,9346 ACD 125.00 (582 13 10 E XCL'OCKWZ (09. VOL. 221, 86,950) 6.93 35.38 MES S. BY \$5 (OOL WELL) 63.30 JL13'58 3L'W-69.50 NLA:22 21W 7 137.68 198,07-05 (12 Laura) 12689'04 30'W 229.43 JL 22 25 17 W L. DUBDEN 191.95 VOL. 114. R. 537 801.59. XL87:54 39:W Y WOW 07. 10A. R. 744 T. WOW 02 153, 2.291 REFERENCES: COME HAY PONCO DENTS OF REIGHD NECOR. 2.39L Ac. (رحمد مر) مديم PACT, 09,90,92,445 Aporoved a Applied phoofing . Hooking County Engineer's County 1 - 77 WB DATE 3-28-02 (SEALE 1'-100') 0 - 90 x30 sou PEXS) U/20 CAR (.07) lost loste . . . (acomos) acomos : E3 36 00 OF THE SWIP SE ZLITHAL WITH ? SAN WAS CHEEN THE \$-6803 MARK 22, 2002; 13%:

DESCRIPTION OF SURVEY FOR MR. JIM KILBARGER

Being the tract of land last transferred in Vol. 221, Pg. 950, Hocking Co. Official Records, situated in the SW 1/4 of Sec. 26, Marion Twp., T-15N, R-17W, Hocking Co., Ohio, and being more particularly described as follows:

Beginning, for reference, at an iron pin found on the NE corner of the 2.396 Ac. tract described in O.R. Vol. 90, Pg. 445, said corner being referenced by the SE corner of said SW 1/4 which ears S 10 degrees 23' 14" W a distance of 817.44 ft.;

Thence, with the east line of said SW 1/4, N 10 degrees 25' 03" E a distance of 605.62 ft. to an iron pin set, said pin being the principal place of beginning for the tract herein described;

Thence, with the north line of the 11.854 Ac. tract described in O.R. Vol. 153, Pg. 291, N 87 degrees 54' 39" W a distance of 801.59 ft. to an iron pin set on the SE corner of the 1.00 Ac. tract described in Vol. 114, Pg. 537;

Thence with the east and north lines of said 1.00 Ac. tract the following two (2) courses:

- 1) N 22 degrees 23' 17" W a distance of 191.95 ft. to a 12" Locust tree;
- 2) N 89 degrees 04' 30" W, passing an iron pin set at 198.07 ft., going a total distance of 229.63 ft. to a point in the center of Co. Rd. No. 44;

Thence with the center of said county road the following four (4) courses:

- 1) N 19 degrees 22' 21" W a distance of 137.68 ft. to a point;
- 2) N 13 degrees 58' 36" W a distance of 69.50 ft. to a point;
- 3) N 9 degrees 56' 56" W a distance of 63.38 ft. to a point;
- 4) N 6 degrees 06' 16" W a distance of 6.98 ft. to a point;

Thence leaving Co. Rd. No. 44 and with the south and east lines of the 1.00 Ac. tract described in Vol. 211, Pg. 399, the following two (2) courses:

- 1) S 82 degrees 13' 10" E, passing an iron pin set at 35.38 ft., going a total distance of 125.00 ft. to an iron pin set;
 - 2) N 2 degrees 39' 33" E a distance of 300.00 ft. to an iron pin set;

Thence, with the south line of the 1.88 Ac. tract described in O.R. Vol. 42, Pg. 535, and an extension thereof, S 79 degrees 35' 41" E a distance of 1160.40 ft. to an iron pin set on the east line of the SW 1/4;

Thence, with said east line, S 10 degrees 25' 03" W a distance of 559.50 ft. to the principal place of beginning, containing 15.9346 acres, more or less, and being subject to the right-of-way of Co. Rd. No. 44 and all valid easements.

Cited bearings are based on the west line of Sec. 26 as running N 10 degrees 10' 34" E

All iron pins described as being set are 5/8" X 30" with an attached plastic identification cap.

The above description is the result of an actual survey made by Michael P. Berry, Ohio Registered Surveyor No. 6803, on March 22, 2002.

Approved - Mathematically Hocking County Engineer's Office

BY 74 WB DATE 3-28-02

Michael P. Berry

#6803

BEING A PART OF THE SWIA OF SEC. 26 MARION TWP, T-15N, R-17W, HOCKING CO. OIKO EARL FREEMAN YOL, 179 PG. 436 REFERENCES: COUNTY TAX MAIS PRINTING SUBJEY DEED DEECLEPTEINS CAS NOTICED ON PLAT) NOTE: BEARINGS DEDIVED FROM PREVIOUS SURVEY AND ARE FOR DETERMENATION OF 1.22465 ACRES ANGLES ONLY (PT. OF YOL. 151 PG. 617) TO BE TRANSFERRED TO EARL FREEMAN B. MCGOMERY YOL.151 PG.617 SCALE: 1"=50" = IRON PIN(F) O = IRON PIN(S) W/I.O.CAP 0 = SRON PSPE(F) [= STONE(F) Seymour-Shaw & Associates, Inc. X X X X = EXISTING FENCE Consulting Engineers & Surveyors 615 Walhonding Ave. (614) 385-4349 LOGAN, OHIO 43138 N83°52'01'E J. LARSMER YOL. 90 PG. 578 I hereby certify that an actual survey was made upon my Approved - Mathematically supervision of the premises shown hereon as the 3)57 day of Hocking County Engineer's Office representation of the premises as detarmined by seld survey. I further certify that there are no encreashments wither way across 5. 30.3 : 9 any boundary line exceptes shown he SUPPLYISION REGULATIONS WAS TE STAR NO RELIGIED SURFER NO. 6044 2-9300 DAGE 7-2-81 SW COR OF THE SE'/A OF * Not to used as a separate building site on transferred as an independent parcel in the future. THE SWA, SEC. 24 MARION TWA

Seymour-Shaw & Associates, Inc.

Consulting Engineers & Surveyors

WILLIAM R. SHAW, P.E., P.S. GEORGE F. SEYMOUR, P.S. PHONE 614 - 385-4349 615 WALHONDING AVE.

Description of Survey for Earl Freeman

Being a part of the 2.93 acre tract transferred to Bertha Montgomery as recorded in Deed Book 151 at page 617, Hocking County Recorder's Office, said tract being situated in the southwest quarter of Section 26, T15N, R17W, Marion Township, Hocking County, State of Ohio, and more particularly described as follows:

Beginning, for reference, at a stone found on the southwest corner of the southeast quarter of the southwest quarter of Section 26, T15N, R17W;

Thence with the west line of a 4.22 acre tract as recorded in Deed Book 90 at page 578, North 18° 25' 25" East a distance of 66.82 feet to an iron pipe found;

hence with the north line of said 4.22 acre tract, North 83° 52° 01" East a distance of 140.24 feet to an iron pin found on the southwest corner of the 2.93 acre tract as recorded in Deed Book 151 at page 617 said iron pin corner being the principal place of beginning of the tract herein described;

Thence with the west line of said 2.93 acre tract, North 14° 06° 40" West a distance of 112.80 feet to a 5/8" iron pin found on the southwest corner of a 1.76 acre tract as recorded in Deed Book 179 at page 436;

Thence with the south line of said 1.76 acre tract, North 70° 45° 03" East a distance of 468,66 feet to a 5/8" iron pin with a 2" aluminum identification cap set;

Thence leaving said south line, South 56° 31' 21" West a distance of 99.71 feet to a 5/8" iron pin with a 2" aluminum identification cap set;

Thence South 7° 52° 14" West a distance of 177.19 feet to a 5/8" iron pin with a 2" aluminum identification cap set on the north line of the previously mentioned 4.22 acre tract;

hence with the north line of said 4.22 acre tract, South 83° 48° 22" West a distance of 309.33 feet to the principal place of beginning containing 1.22465 acres, more or less.

The bearings used in the above described tract were taken from a previous survey and are for the determination of angles only.

The above described tract was surveyed by George F. Seymour, Ohio Registered Surveyor No. 6044, August 31, 1981.

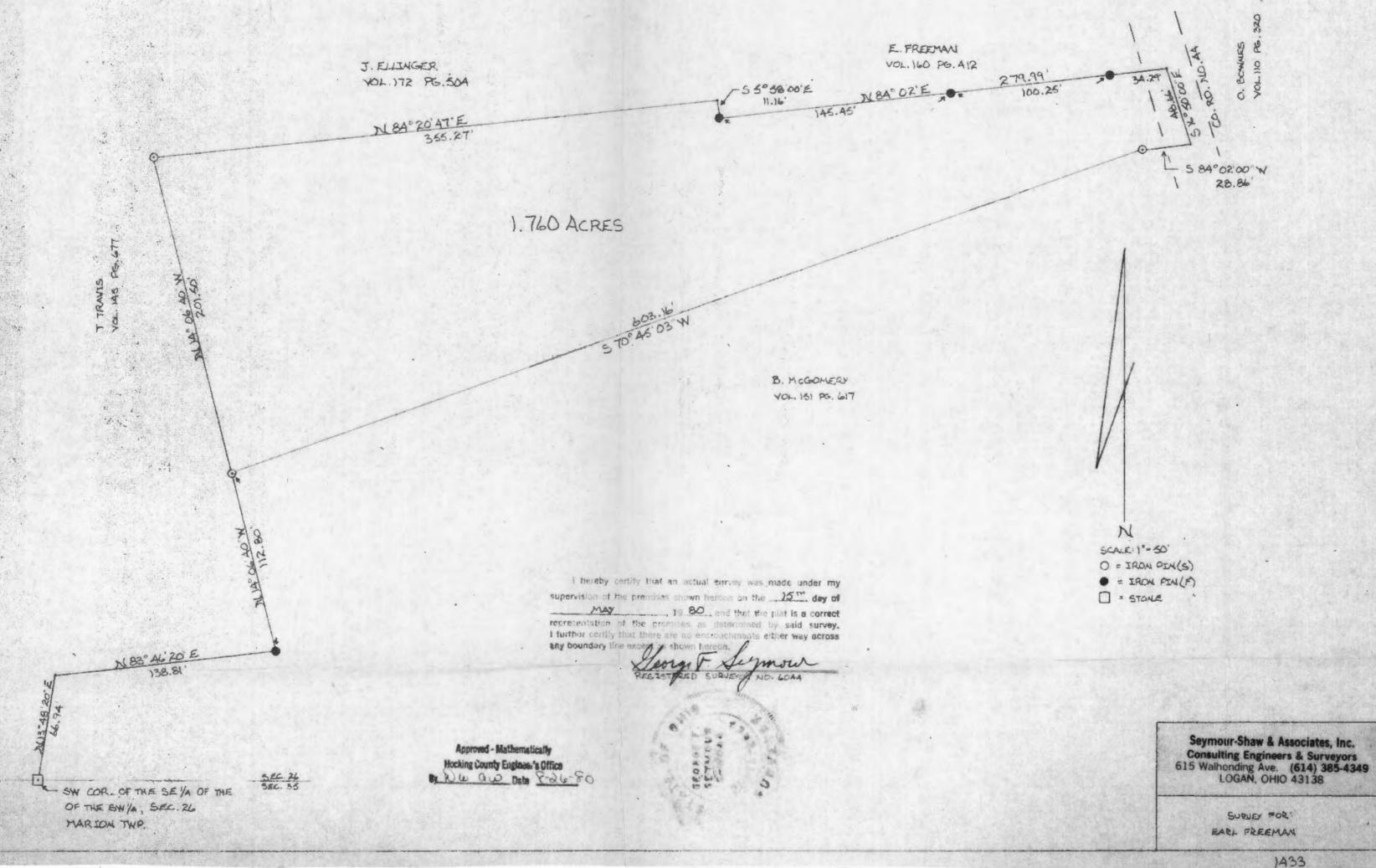
Approved - Mathematically
Hocking County Engineer's Office
Date 1-2-8

FD *

SUBDIVISION REGULATIONS WAIVED *

What To Be used As A STE OR Transferred Separate BUILDING SITE OR Transferred As An Independent Percel In The Future

BEING A PART OF THE SW/A OF SEC. 26 T-15N, R-17W, MARION TWP, HOCKING CO. OHIO



Seymour-Shaw & Associates, Inc.

Consulting Engineers & Surveyors

WILLIAM R. SHAW, P.E. GEORGE F. SEYMOUR, P.S. PHONE 614 - 385-4349 615 WALHONDING AVE.

LOGÁN, OHIO 43138

Corrected Description of Survey for Earl Freeman

Being a part of the southwest quarter of Section 26, T15N, R17W, Marion Township, Hocking County, State of Ohio, and more particularly described as follows:

Beginning, for reference, at the stone found on the southwest corner of the southeast quarter of the southwest quarter of Section 26, T15N, R17W;

Thence North 13° 48° 20" East a distance of 66.94 feet to a point;

Thence North 83° 46' 20" East a distance of 138.81 feet to an iron pin found on the southwest corner of a 4.69 acre tract as recorded in Deed Book 151 at page 617;

Thence with the west line of said 4.69 acre tract, North 14° 06' 40" West a distance of 112.80 feet to a 5/8" iron pin said iron pin being the principal place of beginning of the tract herein described;

Thence North 14° 06' 40" West a distance of 201.50 feet to a 5/8" iron pin set on the southwest corner of a .14 acre tract as recorded in Deed Book 172 at page 504;

Thence with the south line of said .14 acre tract, North 84° 20° 47" East a distance of 355.27 feet to an iron pin found on the southeast corner of said .14 acre tract;

Thence South 5° 58° East a distance of 11.16 feet to an iron pin found on the southwest corner of a .16 acre tract as recorded in Deed Book Page:

Thence with the south line of said .16 acre tract, North 84° 02° East, passing through an iron pin found at 145.45 feet and another iron pin found at 245.70 feet, going a total distance of 279.99 feet to a point in the center of County Road 44;

Thence with the center of said road, South 16° 50' East a distance of 48.66 feet to a point;

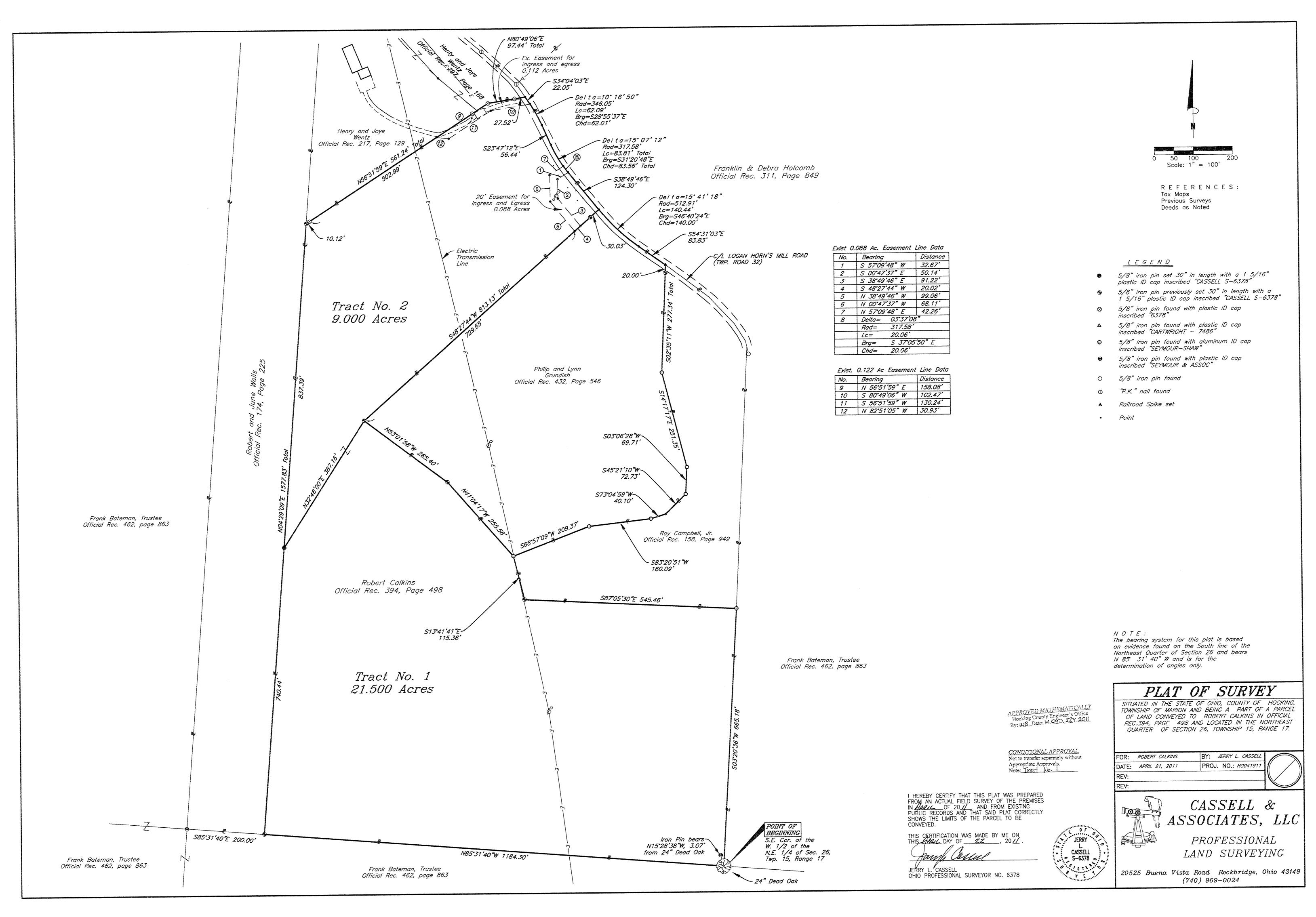
Thence leaving the center of said road, South 84° 02' West a distance of 28.86 feet to a 5/8" iron pin;

Thence South 70° 45' 03" West a distance of 603.16 feet to the principal place of beginning, containing 1.76 acres, more or less, subject to the right of way of County Road 44.

The above described tract was surveyed by George F. Seymour, Ohio Registered Surveyor No. 6044, May 15, 1980.

Approved - Mathematically
Hocking County Engineer's Office
By りゅ ない Date 字うしるの

Slevget Symon



DESCRIPTION OF A 21.500 ACRE PARCEL TRACT No. 1

Situated in the State of Ohio, County of Hocking, Township of Marion and being a part of a parcel of land conveyed to Robert Calkins (hereinafter referred to as "Grantor") in Official Record 394, Page 498 and located in the Northeast Quarter of Section 26, Township 15, Range 17 and being more particularly described as follows:

BEGINNING at a 24" dead Oak tree, said Oak tree being the Southeast corner of the West Half of the Northeast Quarter of Section 26, the Grantor's Southeasterly property corner, the Southwesterly property corner of a parcel of land conveyed to Frank Batemen in Official Record 462, Page 863 and on the Northerly property line of a parcel of land conveyed to Frank Bateman in Official record 462, page 863 and referenced by a 5/8 inch iron pin found with a plastic identification cap inscribed "SEYMOUR & ASSOC." bearing N 15° 28' 38" W a distance of 3.07 feet;

Thence N 85° 31' 40" W along the Grantor's Southerly property line and the Northerly property line of the aforementioned Bateman parcel a distance of 1184.30 feet to an iron pin set, said iron pin being the Grantor's Southwesterly property corner and the Southeasterly property corner of a parcel of land conveyed to Robert and June Wells in Official Record 174, Page 225;

Thence N 04° 29' 09" E along the Grantor's Westerly property line and the Easterly property line of the aforementioned Wells parcel a distance of 740.44 feet to an iron pin set:

Thence N 32° 46' 00" E through the Grantor's lands a distance of 387.16 feet to an iron pin previously set, said iron pin being the Western most property corner of a parcel of land conveyed to Philip and Lynn Grundish in Official Record 432, Page 546;

Thence with the Grantor's Northerly property line and the Southerly property line of the aforementioned Grundish parcel the following two (2) courses:

- 1) S 53° 01' 58" E a distance of 265.40 feet to an iron pin previously set;
- 2) S 41° 04' 17" E a distance of 255.58 feet to a 5/8 inch iron pin found with an aluminum identification cap inscribed "SEYMOUR-SHAW", said iron pin being a property corner of the Grantor, the Southern most property corner of the aforementioned Grundish parcel and the Western most property corner of a parcel of land conveyed to Roy Campbell, Jr. in Official record 158, Page 949;

Thence S 13° 41' 41" E along the grantor's property line and the Westerly property line of the aforementioned Campbell parcel a distance of 115.36 feet to an iron pin previously set, said iron pin being a property corner of the Grantor and the Southwesterly property corner of the aforementioned Campbell parcel;

Thence S 87° 05' 30" E along the Grantor's property line and the Southerly property line of the aforementioned Campbell parcel a distance of 545.46 feet to a 5/8 inch iron pin found with an aluminum identification cap inscribed "SEYMOUR-SHAW", said iron pin being a property corner of the Grantor, the Southeasterly property corner of the aforementioned Campbell and on the Westerly property line of the aforementioned Bateman parcel;

Thence S 03° 20' 36" W along the Grantor's Easterly property line and the Westerly property line of the aforementioned Bateman parcel a distance of 665.18 feet to the point of beginning, containing 21.500 Acres, more or less and subject to all legal easements and rights of way of record.

All iron pins set or previously set are 5/8-inch iron pins 30" in length with a 1 5/16 inch plastic identification caps inscribed "CASSELL S-6378."

The bearing system for this description is based on the South line of Northeast Quarter of Section 26 and bears N 85° 31' 40" W and is for the determination of angles only.

This description was prepared on April 21, 2011 by Jerry L. Cassell, Ohio Professional Surveyor No. 6378 and is based on an actual field survey of the premises in April of 2011 and existing public records.

JERRY L
CASSELL
S-6378

APPROVED MATHEMATICALLY
Hocking County Engineer's Office
By: WB Date: M.04D.22 Y.2011

CONDITIONAL APPROVAL
Not to transfer separately without
Appropriate Approvals.
Note:

Jerry L. Cassell, P.S.

DESCRIPTION OF A 9.000 ACRE PARCEL TRACT No. 2

Situated in the State of Ohio, County of Hocking, Township of Marion and being a part of a parcel of land conveyed to Robert Calkins (hereinafter referred to as "Grantor") in Official Record 394, Page 498 and located in the Northeast Quarter of Section 26, Township 15, Range 17 and being more particularly described as follows:

Commencing for reference at a 24" dead Oak tree, said Oak tree being the Southeast corner of the West Half of the Northeast Quarter of Section 26, the Grantor's Southeasterly property corner, the Southwesterly property corner of a parcel of land conveyed to Frank Bateman in Official Record 462, Page 863 and on the Northerly property line of a parcel of land conveyed to Frank Bateman in Official Record 462, Page 863 and referenced by a 5/8 inch iron pin found with a plastic identification cap inscribed "SEYMOUR & ASSOC." bearing N 15° 28' 38" W a distance of 3.07 feet;

Thence N 85° 31' 40" W along the Grantor's Southerly property line and the Northerly property line of the aforementioned Bateman parcel a distance of 1184.30 feet to an iron pin previously set, said iron pin being the Grantor's Southwesterly property corner and the Southeasterly property corner of a parcel of land conveyed to Robert and June Wells in Official Record 174, Page 225;

Thence N 04° 29' 09" E along the Grantor's Westerly property line and the Easterly property line of the aforementioned Wells parcel a distance of 740.44 feet to an iron pin set, said iron pin being the **TRUE POINT OF BEGINNING** for the parcel herein described;

Thence continuing N 04° 29' 09" E along the Grantor's Westerly property line and the Easterly property line of the aforementioned Wells parcel a distance of 837.39 feet to an iron pin previously set, said iron pin being the Grantor's Northwesterly property corner and the Southwesterly property corner of a parcel of land conveyed to Henry and Joye Wentz in Official Record 217, Page 129 and Official Record 297, Page 168;

Thence with the Grantor's Northerly property line and the Southerly property line of the aforementioned Wentz parcel the following two (2) courses:

- 1) N 56° 51' 59" E a distance of 561.24 feet to a 5/8 inch iron pin found with a plastic identification cap inscribed "6378" (passing two 5/8 inch iron pins found with a plastic identification cap inscribed "6378" at 10.12 feet and 513.11 feet);
- 2) N 80° 49' 06" E a distance of 97.44 feet to a point (passing a 5/8 inch iron pin found with a plastic identification cap inscribed "6378" at 69.92 feet), said point being the Grantor's Northern most property corner, the Southeasterly property corner of the aforementioned Wentz parcel, on the Westerly property line of a parcel of land conveyed to Franklin and Debra Holcomb in Official Record 311, Page 849 and in the center of Logan Horn's Mill Road (Township Road 32);

Thence along the Grantor's Easterly property line, the Westerly property line of the aforementioned Holcomb parcel and with the center of Logan Horn's Mill Road the following five (5) courses:

- 1) S 34° 04' 03" E a distance of 22.05 feet to a point;
- 2) With a curve to the right having a delta angle of 10° 16' 50", a radius of 346.05 feet and a curve length of 62.09 feet, S 28° 55' 37" E a chord length of 62.01 feet to a point;

- 3) S 23° 47' 12" E a distance of 56.44 feet to a point;
- 4) With a curve to the left having a delta angle of 15° 07' 12", a radius of 317.58 feet and a curve length of 83.81 feet, S 31° 20' 48" E a chord length of 83.56 feet to a point;
- 5) S 38° 49' 46" E a distance of 124.30 feet to a point;

0 F

JERRY

CASSELL S-6378

Thence leaving the center of Logan Horn's Mill Road and through the Grantor's lands the following two (2) courses:

S 48° 27' 44" W a distance of 813.13 feet to an iron pin previously set (passing an iron pin previously set at 30.03 feet);

Thence S 32° 46' 00" W through the Grantor's lands a distance of 387.16 feet to the point of beginning, containing 9.000 Acres, more or less and subject to all legal easements and rights of way of record.

All iron pins set or previously set are 5/8-inch iron pins 30" in length with a 1 5/16 inch plastic identification caps inscribed "CASSELL S-6378."

The bearing system for this description is based on the South line of Northeast Quarter of Section 26 and bears N 85° 31' 40" W and is for the determination of angles only.

This description was prepared on April 21, 2011 by Jerry L. Cassell, Ohio Professional Surveyor No. 6378 and is based on an actual field survey of the premises in April of 2011 and existing public records.

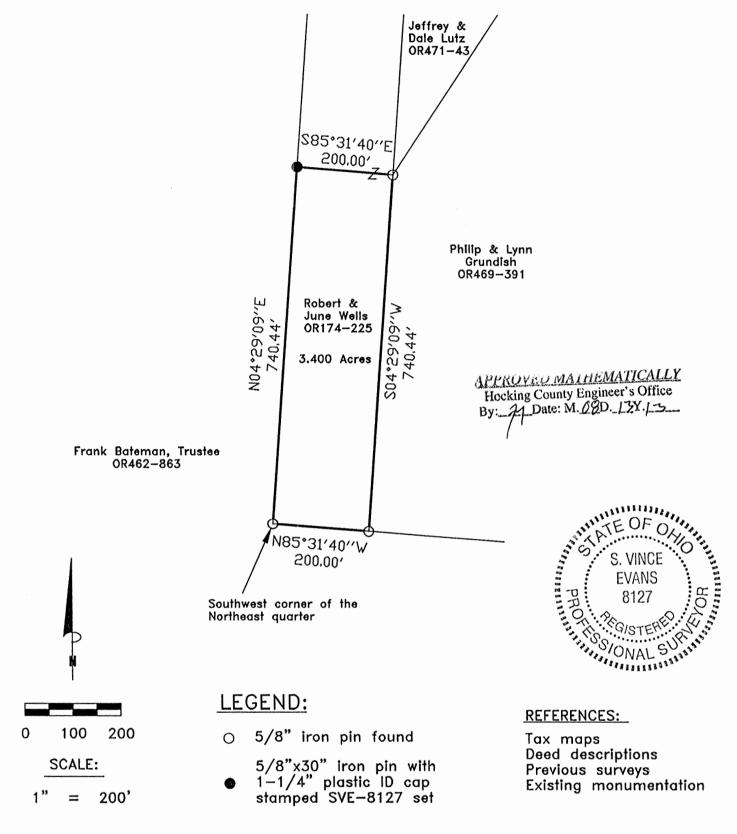
Not to transfer separately without Appropriate Approvals.

Hocking County Engineer's Office
By: 203 Date: M.04D.22Y.2011

Jerry L. Cassell, P.S.

PLAT OF A 3.400 ACRE TRACT FOR PHILIP AND LYNN GRUNDISH

Situated in Marion Township, Hocking County, Ohio; being part of the west half of the Northeast quarter of Section 26, Township 15, Range 17.



REFERENCE BEARING:

The west line of the Northeast quarter as North 04 degrees 29 minutes 09 seconds East. Bearings are based upon an assumed meridian and are to denote angles only.

CERTIFICATION:

I hereby certify that an actual survey was made under my supervision of the premises shown hereon on the 9th day of August, 2013 and that the plat is a correct representation of the premises as described by said survey.

Registered Surveyor No. 8127

Survey by:

S. Vince Evans Surveying — S. Vince Evans P.S. 8127 64103 Woodgeard Road, Creola, Ohio 45622 Phone (740) 380—3884 FAX (740) 596—5831

SURVEY DESCRIPTION OF A 3.400 ACRE TRACT FOR PHILIP AND LYNN GRUNDISH

Situated in Marion Township, Hocking County, Ohio; being part of the west half of the Northeast quarter of Section 26, Township 15, Range 17; and being more particularly described as follows:

Being part of a 11.65 acre tract as described in deed book Volume OR174, Page 225 to Robert and June Wells.

Beginning at a 5/8" iron pin found at the Southwest corner of the Northwest quarter;

Thence with the west line of the Northeast quarter, North 04 degrees 29 minutes 09 seconds East a distance of 740.44 feet to a 5/8" iron pin set;

Thence South 85 degrees 31 minutes 40 seconds East a distance of 200.00 feet to a 5/8" iron pin found;

Thence South 04 degrees 29 minutes 09 seconds West a distance of 740.44 feet to a 5/8" iron pin found on the south line of the Northeast quarter;

Thence with the south line of the Northeast quarter, North 85 degrees 31 minutes 40 seconds West a distance of 200.00 feet to the point of beginning and containing 3.400 acres, more or less, subject to any public or private easements of record.

The above 3.400 acre survey was based upon information obtained from tax maps, deed descriptions, previous surveys, and existing monumentation. The reference bearing for this survey is the west line of the Northeast quarter as North 04 degrees 29 minutes 09 seconds East. Bearings are based upon an assumed meridian and are to denote angles only.

All iron pins set by this survey are 5/8" by 30" and are capped by a 1-1/4" plastic identification cap stamped "SVE-8127".

The above described property was surveyed by S. Vince Evans, Ohio Registered Surveyor No. 8127, on August 9, 2013.

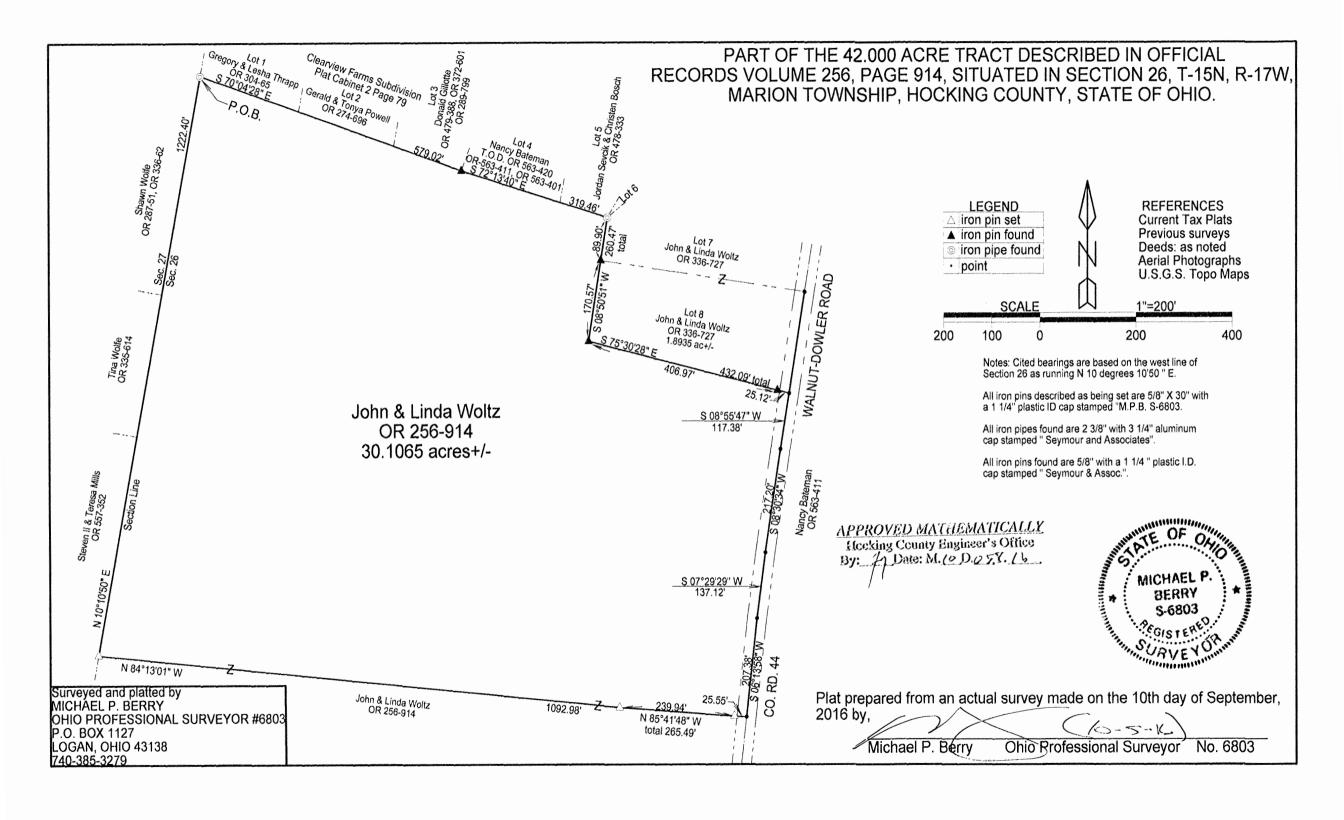
S. Vince Evans, P. S. 8127

Survey by: S. Vince Evans Surveying

S. Vince Evans, P. S. 8127 64103 Woodgeard Road Creola, Ohio 45622

Phone (740) 380-3884

FAX (740) 596-5831



DESCRIPTION OF 30.1065 ACRE TRACT

Being part of the 42.000 Ac. tract described in O.R. Vol. 256, Pg. 914, situated in Sec. 26, Marion Twp., T-15N, R-17W, Hocking County, Ohio, and being more particularly described as follows:

Beginning at an iron pipe monument found on the northern-most corner of the previously cited 42.000 Ac. tract;

Thence with the southerly boundary of said "Clearview Farms Subdivision" (Plat Cabinet 2, Pg.79) the following four (4) courses:

- 1) S 70 degrees 04' 28" E a distance of 579.02 ft. to a Seymour pin found;
- 2) S 72 degrees 13' 40" E a distance of 319.46 ft. to an iron pipe monument found;
- 3) S 8 degrees 50' 51" W, passing a Seymour pin found on the NW corner of Lot No. 8 of said "Clearview Farms Subdivison" at 89.90 ft., going a total distance of 260.47 ft. to a Seymour pin found on the SW corner of said Lot No. 8;
- 4) S 75 degrees 30' 28" E, passing a Seymour pin found at 406.97 ft., going a total distance of 432.09 ft. to a point in the center of Co. Rd. 44 (Walnut-Dowler Rd.), said point being the SE corner of Lot No. 8;

Thence with the centerline of said county road the following four (4) courses:

- 1) S 8 degrees 55' 47" W a distance of 117.38 ft. to a point;
- 2) S 8 degrees 30' 34" W a distance of 217.20 ft. to a point;
- 3) S 7 degrees 29' 29" W a distance of 137.12 ft. to a point;
- 4) S 6 degrees 13' 58" W a distance of 207.38 ft. to a point;

Thence leaving Co. Rd. 44 and with new lines the following two (2) courses:

- 1) N 85 degrees 41' 48" W, passing an iron pin set at 25.55 ft., going a total distance of 265.49 ft. to an iron pin set;
- 2) N 84 degrees 13' 01" W a distance of 1092.98 ft. to an iron pin set on the west line of Sec. 26;

Thence, with said west line, N 10 degrees 10' 50" E a distance of 1222.40 ft. to the place of beginning, containing 30.1065 acres, more or less, and being subject to the right-of-way of Co. Rd. 42 and all valid easements.

Cited bearings are based on the west line of Sec. 26 as running N 10 degrees 10' 50" E. All iron pins described as being set are 5/8" X 30" with a 1 1/4" plastic I.D. cap stamped "M.P.B. S-6803".

All Seymour pins described as being found are 5/8" with a 1 1/4" plastic I.D. cap stamped "Seymour & Assoc.".

All iron pipe monuments described as being found are 2 3/8" with a 3 $\frac{1}{4}$ " aluminum I.D. cap stamped "Seymour & Associates".

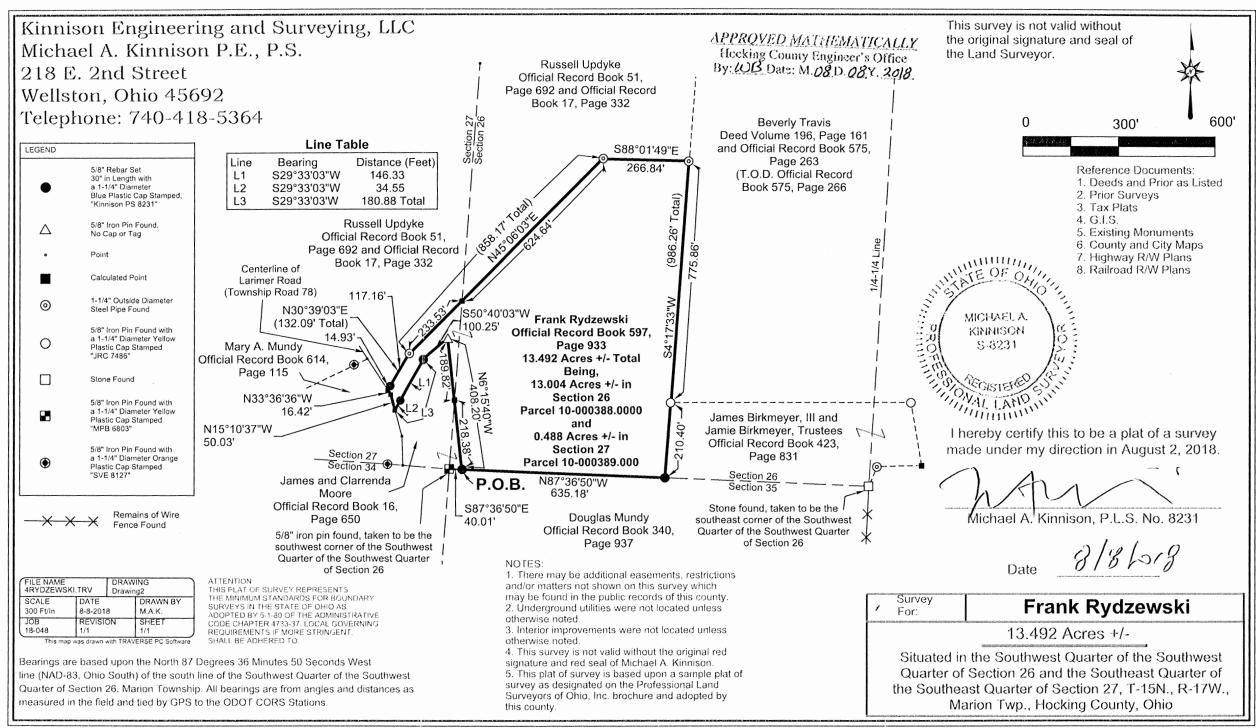
The above description is the result of an actual survey made by Michael P. Berry, Ohio, Registered Surveyor No. 6803, on Sept. 10, 2016.

APPROVED MATHEMATICALLY
Hocking County Engineer's Office
By: A Date: M. /OD. U.Y. (BERRY S.6803)

MICHAEL P.

BERRY
S.6803

Michael P. Berry #6803



Survey for Frank Rydzewski 13.492 Acres more or less

Situated in the State of Ohio, County of Hocking, Township of Marion, being in the Southwest Quarter of the Southwest Quarter of Section 26 and the Southeast Quarter of the Southeast Quarter of Section 27, Township 15N., Range 17W. and being all of the original tract as transferred to Frank Rydzewski and recorded in Official Record Book 597, Page 933 (Parcel 10-000388.0000 and Parcel 10-000389.0000) and being bounded and described as follows:

Beginning at a 5/8" iron pin found with a 1-1/4" diameter yellow plastic cap stamped "MPB 6803", taken to be the southwest corner of said Southwest Quarter of the Southwest Quarter of Section 26, taken to be in the southerly line of a tract as conveyed to James and Clarrenda Moore and recorded in Official Record Book 16, Page 650, taken to be the northwesterly corner of a tract as conveyed to Douglas Mundy and recorded in Official Record Book 340, Page 937;

thence with a line taken to be the south line of said Southwest Quarter of the Southwest Quarter of Section 26, taken to be the southerly line of said tract as conveyed to James and Clarrenda Moore, taken to be the northerly line of said tract as conveyed to Douglas Mundy, South 87 degrees 36 minutes 50 seconds East a distance of 40.01 feet to an iron pin set, taken to be in the south line of said Southwest Quarter of the Southwest Quarter of Section 26, taken to be the southeasterly corner of said tract as conveyed to James and Clarrenda Moore, taken to be in the northerly line of said tract as conveyed to Douglas Mundy and being the principle **Point of Beginning** of this survey;

thence leaving the south line of said Southwest Quarter of the Southwest Quarter of Section 26 and with a line taken to be the easterly line of said tract as conveyed to James and Clarrenda Moore, North 6 degrees 15 minutes 40 seconds West a distance of 408.20 feet to a 5/8" iron pin found (no cap or tag), taken to be the northeasterly corner of said tract as conveyed to James and Clarrenda Moore, passing a point in the west line of said Southwest Quarter of the Southwest Quarter of Section 26 at a distance of 218.38 feet;

thence with a line taken to be the northerly line of said tract as conveyed to James and Clarrenda Moore for the next 2 calls:

- 1. South 50 degrees 40 minutes 3 seconds West a distance of 100.25 feet to an iron pin set; thence
- 2. South 29 degrees 33 minutes 3 seconds West a distance of 180.88 feet to a point in the centerline of Larimer Road (Township Road 78), taken to be the northwesterly corner of said tract as conveyed to James and Clarrenda Moore, taken to be in the easterly line of a tract as conveyed to Mary A. Mundy and recorded in Official Record Book 614, Page 115, passing an iron pin set at a distance of 146.33 feet;

thence with the centerline of said Larimer Road, taken to be the easterly line of said tract as conveyed to Mary A. Mundy for the next 2 calls:

- 1. North 15 degrees 10 minutes 37 seconds West a distance of 50.03 feet to a point; thence
- 2. North 33 degrees 36 minutes 36 seconds West a distance of 16.42 feet to a point, taken to be in the easterly line of said tract as conveyed to Mary A. Mundy, taken to be the southwesterly corner of a tract as conveyed to Russell Updyke and recorded in Official Record Book 51, Page 692 and Official Record Book 17, Page 332;

thence leaving the centerline of said Larimer Road and with a line taken to be the southerly line of said tract as conveyed to Russell Updyke for the next 3 calls:

- 1. North 30 degrees 39 minutes 3 seconds East a distance of 132.09 feet to a 1-1/4" outside diameter steel pipe found, passing an iron pin found at a distance of 14.93 feet; thence
- 2. North 45 degrees 6 minutes 3 seconds East a distance of 858.17 feet to a 1-1/4" outside diameter steel pipe found, passing a point in the west line of said Southwest Quarter of the Southwest Quarter of Section 26 at a distance of 233.53 feet; thence
- 3. South 88 degrees 1 minutes 49 seconds East a distance of 266.84 feet to a 1-1/4" outside diameter steel pipe found, taken to be the southeasterly corner of said tract as conveyed to Russell Updyke, taken to be in the westerly line of a tract as conveyed to Beverly Travis and recorded in Deed Volume 196, Page 161 and Official Record Book 575, Page 263 (T.O.D. recorded in Official Record Book 575, Page 266);

thence with a line taken to be the westerly line of said tract as conveyed to Beverly Travis and continuing with a line taken to be the westerly line of a tract as conveyed to James Birkmeyer, III and Jamie Birkmeyer, Trustees and recorded in Official Record Book 423, Page 831, South 4 degrees 17 minutes 33 seconds West a distance of 986.26 feet to an iron pin set, taken to be in the south line of said Southwest Quarter of the Southwest Quarter of Section 26, taken to be the southwesterly corner of said tract as conveyed to James Birkmeyer, III and Jamie Birkmeyer, Trustees, taken to be in the northerly line of said tract as conveyed to Douglas Mundy, passing a 5/8" iron pin found with a 1-1/4" yellow plastic cap stamped "JRC 7486" at a distance of 775.86 feet;

thence with a line taken to be the south line of said Southwest Quarter of the Southwest Quarter of Section 26, taken to be the northerly line of said tract as conveyed to Douglas Mundy, North 87 degrees 36 minutes 50 seconds West a distance of 635.18 feet to the Point of Beginning and containing 13.492 acres more or less, being 13.004 acres more of less in Section 26 (Parcel 10-000388.000) and being 0.488 acres more of less in Section 27 (Parcel 10-000389.000) and subject to all legal rights-of way, restrictions, reservations, zoning and easements of record.

All iron pins set are 5/8" steel rebar, 30 inches in length with a 1-1/4" diameter blue plastic cap stamped "Kinnison PS 8231". All Deed Volumes and Official Record Books are referenced to the Hocking County Recorder's Office unless otherwise noted.

Bearings are based upon the North 87 degrees 36 minutes 50 seconds West line (NAD-83, Ohio South) of the south line of the Southwest Quarter of the Southwest Quarter of Section 26, Marion Township. All other bearings are from angles and distances as measured in the field and tied by GPS to the ODOT CORS stations.

A survey of this property was completed on August 2, 2018 under the supervision of Michael A. Kinnison, Engineer and Surveyor, 218 E. 2nd Street, Wellston, Ohio. Registered Surveyor Number 8231.

APPROVED MATHEMATICALLY Hocking County Engineer's Office By: (UB Date: M.08 D. 08Y. 2018

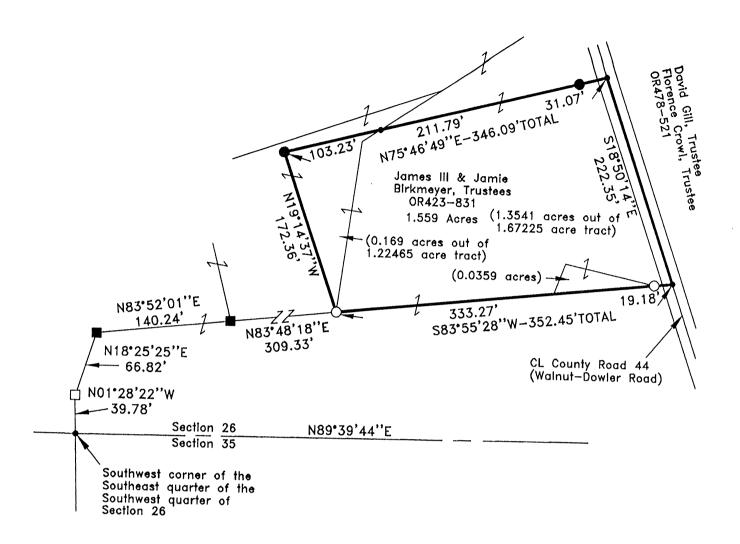
Michael A. Kinnison, P.L.S. No. 8231

********************* End of Description ******************

KIMMISON

8/8/18

PLAT OF A 1.559 ACRE TRACT
Situated in Marion Township, Hocking County, Ohio; being part of the Southwest quarter of

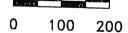


<u>APPROYED MATHEMATICALLY</u> An Revised



LEGEND:

- Point
- Stone found



SCALE:

200'

5/8"x30" iron pin with 1-1/4" plastic ID cap stamped SVE-8127 set

1" iron pin found

5/8" iron pin found



REFERENCES:

Tax maps Deed descriptions Previous surveys Existing monumentation Existing public road

REFERENCE BEARING:

The south line of Section 26 as North 89 degrees 39 minutes 44 seconds East. Bearings are based upon an assumed meridian and are to denote angles only.

CERTIFICATION:

I hereby certify that an actual survey was made under my supervision of the premises shown hereon on the 9th day of October, 2018 and that the plat is a correct representation of the premises as described by said survey.

Registered Surveyor No. 8127

Survey by:

S. Vince Evans Surveying — S. Vince Evans P.S. 8127 64103 Woodgeard Road, Creola, Ohio 45622 Phone (740) 380—3884 FAX (740) 596—5831

SURVEY DESCRIPTION OF A 1.559 ACRE TRACT

Situated in Marion Township, Hocking County, Ohio; being part of the Southwest quarter of Section 26, Township 15, Range 17; and being more particularly described as follows:

Being all of a 0.0359 acre tract, part of a 1.67225 acre tract and part of a 1.22465 acre tract as described in Volume OR423, Page 831 to James III and Jamie Birkmeyer, Trustees.

Commencing at a Point at the Southwest corner of the Southeast quarter of the Southwest quarter of Section 26;

Thence North 01 degrees 28 minutes 22 seconds West a distance of 39.78 feet to a Stone found;

Thence North 18 degrees 25 minutes 25 seconds East a distance of 66.82 feet to a 1" iron pin found;

Thence North 83 degrees 52 minutes 01 seconds East a distance of 140.24 feet to a 1" iron pin found;

Thence North 83 degrees 48 minutes 18 seconds East a distance of 309.33 feet to a 5/8" iron pin found, and being the point of **Beginning** of the tract of land to be described;

Thence North 19 degrees 14 minutes 37 seconds West a distance of 172.36 feet to a 5/8" iron pin set;

Thence North 75 degrees 46 minutes 49 seconds East a distance of 346.09 feet to a Point in the centerline of County Road 44 (Walnut-Dowler Road), passing a Point on the northwesterly line of said 1.67225 acre tract at a distance of 103.23 feet and passing a 5/8" iron pin set at a distance of 315.02 feet;

Thence with the centerline of County Road 44 (Walnut-Dowler Road), South 18 degrees 50 minutes 14 seconds East a distance of 222.35 feet to a Point;

Thence leaving the centerline of County Road 44 (Walnut-Dowler Road), South 83 degrees 55 minutes 28 seconds West a distance of 352.45 feet, passing a 5/8" iron pin found at a distance of 19.18 feet, to the point of beginning and containing 1.559 acres (0.0359 acre tract)(1.3541 acres out of 1.67225 acre tract)(0.169 acres out of 1.22465 acre tract), more or less, subject to any public or private easements of record.

The above 1.559 acre survey was based upon information obtained from tax maps, deed descriptions, previous surveys, existing monumentation, and an existing public road. The reference bearing for this survey is the south line of Section 26 as North 89 degrees 39 minutes 44 seconds East. Bearings are based upon an assumed meridian and are to denote angles only.

All iron pins set by this survey are 5/8" by 30" and are capped by a 1-1/4" plastic identification cap stamped "SVE-8127".

The above described property was surveyed by S. Vince Evans, Ohio Registered Surveyor No. 8127, on October 9, 2018.

S. Vince Evans, P. S. 8127

Survey by: S. Vince Evans Surveying

S. Vince Evans, P. S. 8127 64103 Woodgeard Road

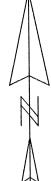
Creola, Ohio 45622 Phone (740) 380-3884

Hocking County Angineer's Office By: 1 Date: M. 1D. 128. [9]

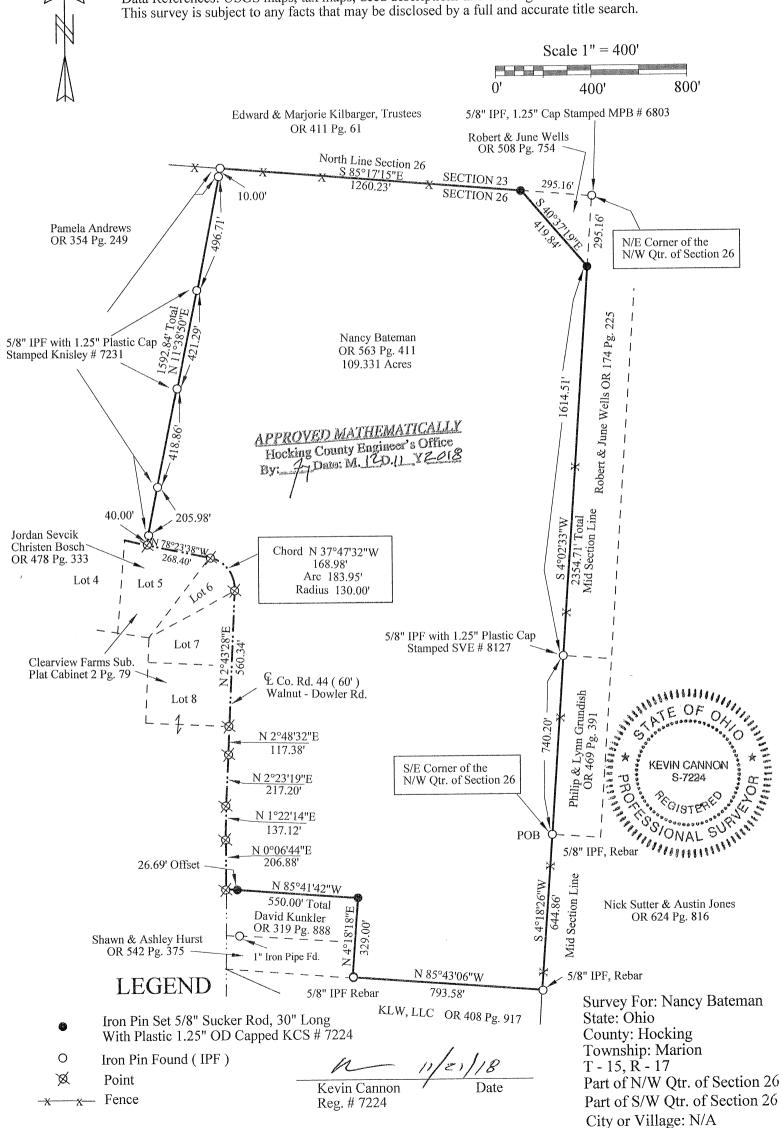
<u>APPROVED MATHEMATICALLY</u>

KEVIN CANNON SURVEYING

7945 TWP. RD. 114 NE New Lexington, Ohio 43764 (740)342 - 2835



Bearings shown herein are based on the Ohio State Plane Coordinate System (South Zone Nad 1983). Data References: USGS maps, tax maps, deed descriptions and existing monumentation.



KEVIN CANNON SURVEYING 7945 TWP. RD. 114 NE NEW LEXINGTON, OHIO 43764

Situated in the State of Ohio, County of Hocking, Township of Marion, T-15, R-17, being the remainder of property owned by Nancy Bateman OR 563 Pg. 411, being a part of the Northwest Quarter and the Southwest Quarter of Section 26, and more particularly described as follows:

Beginning at a 5/8" IPF (rebar) at Southeast Corner of the Northwest Quarter of Section 26; thence along the Mid Section Line South 04 Degrees 18 Minutes 26 Seconds West 644.86 feet to a 5/8" IPF rebar;

Thence North 85 Degrees 43 Minutes 06 Seconds West 793.58 feet to a 5/8" IPF rebar;

Thence North 04 Degrees 18 Minutes 18 Seconds East 329.00 feet to an IPS;

Thence North 85 Degrees 41 Minutes 42 Seconds West 550.00 feet to a point in the centerline of Co. Rd. 44 (60') Walnut - Dowler Rd., passing an IPS at 523.31 feet;

Thence along said centerline the next 7 courses to points: North 00 Degrees 06 Minutes 44 Seconds East 206.88 feet:

Thence North 01 Degrees 22 Minutes 14 Seconds East 137.12 feet;

Thence North 02 Degrees 23 Minutes 19 Seconds East 217.20 feet;

Thence North 02 Degrees 48 Minutes 32 Seconds East 117.38 feet;

Thence North 02 Degrees 43 Minutes 28 Seconds East 560.34 feet;

Thence 183.95 feet on a curve to the left, having a 130.00 foot radius, the chord bears North 37 Degrees 47 Minutes 32 Seconds West 168.98 feet;

Thence North 78 Degrees 23 Minutes 38 Seconds West 268.40 feet;

Thence leaving said centerline North 11 Degrees 38 Minutes 50 Seconds East 1592.84 feet to a 5/8" IPF, with 1.25" plastic cap, stamped Knisley # 7231, passing 5/8" IPF, with 1.25" plastic cap, stamped Knisley # 7231 at 40.00 feet, 245.98 feet, 664.84 feet, 1086.13 feet, 1582.84 to the North Line of Section 26;

Thence along the North Line of Section 26 South 85 Degrees 17 Minutes 15 Seconds East 1260.23 feet to an IPS, referenced by a 5/8" IPF with 1.25" plastic cap stamped MPB # 6803 at South 85 Degrees 17 Minutes 15 Seconds East 295.16 feet;

Thence leaving the North Line of Section 26 South 40 Degrees 37 Minutes 19 Seconds East 419.84 feet to an IPS to the Mid Section Line of Section 26;

Thence along the Mid Section Line South 04 Degrees 02 Minutes 33 Seconds West 2354.71 feet to the place of beginning, passing a 5/8" IPF with a 1.25" plastic cap, stamped SVE # 8127 at 1614.51 feet, containing 109.331 acres, more or less, surveyed November 21, 2018 by Kevin Cannon # 7224, subject to all legal highways and easements.

See plat attached.

Subject to Co. Rd. 44 (Walnut - Dowler Rd.) 60' R/W.

Iron pins set are 5/8" sucker rod 30 inches long, with 1.25 " plastic cap, stamped KCS # 7224.

Bearings are based on the Ohio State Plane Coordinate System (South Zone Nad 1983)

Kevin Cannon

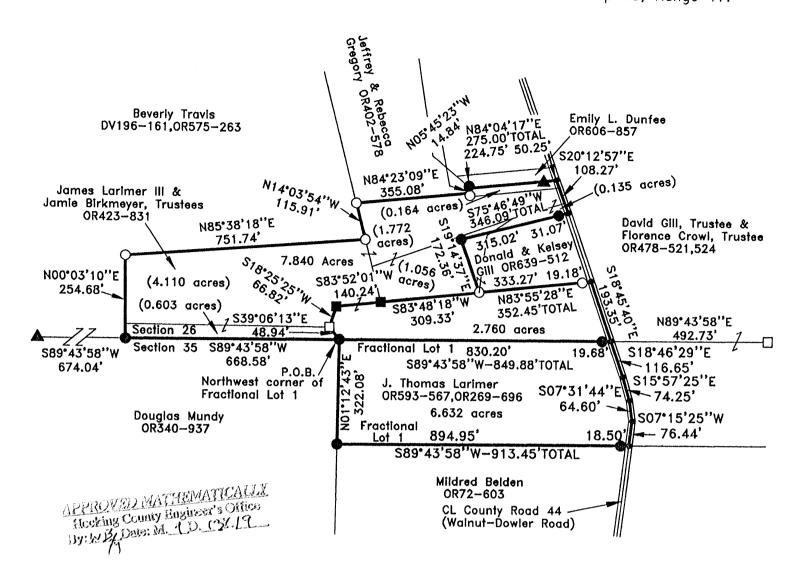
Reg. # 7224

KEVIN CANNON S-7224 CC

APPROVED MATHEMATICALLY
Hocking County Engineer's Office
By: _______Date: M.(2_D, 11_Y, 2_01_8)

PLAT OF A 7.840 ACRE, 2.760 ACRE AND 6.632 ACRE TRACTS

Situated in Marion Township, Hocking County, Ohio; being part of the Southwest quarter of Section 26; being part of Fractional Lot 1 of Section 35 both in Township 15, Range 17.



LEGEND:



- Stone found
- 1" iron pin found
- 5/8"x30" iron pin with 1-1/4" plastic ID cap stamped SVE-8127 set
- 5/8" iron pin found
- 5/8" iron pin with 1-1/4" plastic ID cap stamped MPB-6803 found



REFERENCES:

Tax maps Deed descriptions Previous surveys Existing monumentation Existing public road

REFERENCE BEARING:

150

SCALE:

300

300'

The south line of Section 26 as South 89 degrees 43 minutes 58 seconds West. Bearings are based upon an assumed meridian and are to denote angles only.

CERTIFICATION:

I hereby certify that an actual survey was made under my supervision of the premises shown hereon on the 20th day of August, 2019 and that the plat is a correct representation of the premises as described by said survey.

> Elw Cus Registered Surveyor No. 8127

Survey by: S. Vince Evans Surveying - S. Vince Evans P.S. 8127 64103 Woodgeard Road, Creola, Ohio 45622 Phone (740) 380-3884 FAX (740) 596-5831

SURVEY DESCRIPTION OF A 7.840 ACRE TRACT

Situated in Marion Township, Hocking County, Ohio; being part of the Southwest quarter of Section 26, Township 15, Range 17; and being more particularly described as follows: Being all of a 0.31815 acre tract (0.135 acre surveyed), 0.1656 acre tract (0.164 acre surveyed), all of a 1.760 acre tract (1.772 acre surveyed), all of a 1.05565 acre tract (1.056 acre surveyed) and all of a 4.1099 acre tract (4.110 acre surveyed) as described in Volume OR423, Page 831 to James Larimer III and Jamie Birkmeyer, Trustees.

Commencing at a 5/8" iron pin set at the Northwest corner of Fractional Lot 1;

Thence with the south line of Section 26, South 89 degrees 43 minutes 58 seconds West a distance of 668.58 feet to a 5/8" iron pin set, from which a 5/8" iron pin with 1-1/4" plastic ID cap stamped MPB-6803 found bears South 89 degrees 43 minutes 58 seconds West a distance of 674.04 feet;

Thence leaving the south line of Section 26, North 00 degrees 03 minutes 10 seconds East a distance of 254.68 feet to a 5/8" iron pin found;

Thence North 85 degrees 38 minutes 18 seconds East a distance of 751.74 feet to a 5/8" iron pin found;

Thence North 14 degrees 03 minutes 54 seconds West a distance of 115.91 feet to a 5/8" iron pin found;

Thence North 84 degrees 23 minutes 09 seconds East a distance of 355.08 feet to a 5/8" iron pin found;

Thence North 05 degrees 45 minutes 23 seconds West a distance of 14.84 feet to a 5/8" iron pin set;

Thence North 84 degrees 04 minutes 17 seconds East a distance of 275.00 feet to a Point in the centerline of County Road 44 (Walnut-Dowler Road), passing a 5/8" iron pin with 1-1/4" plastic ID cap stamped MPB-6803 found at a distance of 224.75 feet;

Thence with the centerline of County Road 44 (Walnut-Dowler Road), South 20 degrees 12 minutes 57 seconds East a distance of 108.27 feet to a Point;

Thence leaving the centerline of County Road 44 (Walnut-Dowler Road), South 75 degrees 46 minutes 49 seconds West a distance of 346.09 feet, passing a 5/8" iron pin set at a distance of 31.07 feet;

Thence South 19 degrees 14 minutes 37 seconds East a distance of 172.36 feet to a 5/8" iron pin found;

Thence South 83 degrees 48 minutes 18 seconds West a distance of 309.33 feet to a 1" iron pin found;

Thence South 83 degrees 52 minutes 01 seconds West a distance of 140.24 feet to a 1" iron pin found;

Thence South 18 degrees 25 minutes 25 seconds West a distance of 66.82 feet to a Stone found;

Thence South 39 degrees 06 minutes 13 seconds East a distance of 48.94 feet to the point of beginning and containing 7.840 acres, more or less, subject to any public or private easements of record.

The above 7.840 acre survey was based upon information obtained from tax maps, deed descriptions, previous surveys, existing monumentation, and an existing public road. The reference bearing for this survey is the south line of Section 26 as South 89 degrees 43 minutes 58 seconds West. Bearings are based upon an assumed meridian and are to denote angles only.

All iron pins set by this survey are 5/8" by 30" and are capped by a 1-1/4" plastic identification cap stamped "SVE-8127".

The above described property was surveyed by S. Vince Evans, Ohio Registered Surveyor No. 8127, on August 20, 2018.

S. Vince Evans, P. S. 8127

Common how C. Vingo Evano Com

Survey by: S. Vince Evans Surveying

S. Vince Evans, P. S. 8127

64103 Woodgeard Road Creola, Ohio 45622

Phone (740) 380-3884

PPROVED MATHEMATICALLY
Hooking County Engineer's Office
try: W. Date; M. A.D. Y. L.A.

FL

SURVEY DESCRIPTION OF A 6.632 ACRE TRACT

Situated in Marion Township, Hocking County, Ohio; being part of Fractional Lot 1 of Section 35, Township 15, Range 17; and being more particularly described as follows: Being all of a 6.9244 acre tract as described in Volume OR593, Page 567 and OR269, Page 696 to J. Thomas Larimer.

Beginning at a 5/8" iron pin set at the Northwest corner of Fractional Lot 1;

Thence with the north line of Section 35, North 89 degrees 43 minutes 58 seconds East a distance of 849.88 feet to a Point in the in the centerline of County Road 44 (Walnut-Dowler Road), passing a 5/8" iron pin set at a distance of 830.20 feet;

Thence with the centerline of County Road 44 (Walnut-Dowler Road), the following 4 bearings and distances:

- 1) South 18 degrees 46 minutes 29 seconds East a distance of 116.65 feet to a Point;
- 2) South 15 degrees 57 minutes 25 seconds East a distance of 74.25 feet to a Point;
- 3) South 07 degrees 31 minutes 44 seconds East a distance of 64.60 feet to a Point;
- 4) South 07 degrees 15 minutes 25 seconds West a distance of 76.44 feet to a Point on the south line of Fractional Lot 1;

Thence leaving the centerline of County Road 44 (Walnut-Dowler Road) and with the south line of Fractional Lot 1, South 89 degrees 43 minutes 58 seconds West a distance of 913.45 feet to a 5/8" iron pin set, passing a 5/8" iron pin set at a distance of 18.50 feet; Thence with the west line of Fractional Lot 1, North 01 degrees 12 minutes 43 seconds East a distance of 322.08 feet to the point of beginning and containing 6.632 acres, more or less, subject to any public or private easements of record.

The above 6.632 acre survey was based upon information obtained from tax maps, deed descriptions, previous surveys, existing monumentation, and an existing public road. The reference bearing for this survey is the south line of Section 26 as South 89 degrees 43 minutes 58 seconds West. Bearings are based upon an assumed meridian and are to

All iron pins set by this survey are 5/8" by 30" and are capped by a 1-1/4" plastic identification cap stamped "SVE-8127".

The above described property was surveyed by S. Vince Evans, Ohio Registered Surveyor No. 8127, on August 20, 2018. 5.60 Cm

S. Vince Evans, P. S. 8127

Survey by: S. Vince Evans Surveying S. Vince Evans, P. S. 8127 64103 Woodgeard Road Creola, Ohio 45622 Phone (740) 380-3884 FAX (740) 596-5831

APPROYED MATTEMATICALLY Hocking County Engineer's Office
By: WB4 Date: M. J.D. D.Y. 19

SURVEY DESCRIPTION OF A 2.760 ACRE TRACT

Situated in Marion Township, Hocking County, Ohio; being part of the Southwest quarter of Section 26, Township 15, Range 17; and being more particularly described as follows: Being all of a 4.22 acre tract as described in Volume OR423, Page 831 to James Larimer III and Jamie Birkmeyer, Trustees.

Beginning at a 5/8" iron pin set at the Northwest corner of Fractional Lot 1;

Thence North 39 degrees 06 minutes 13 seconds West a distance of 48.94 feet to a Stone found;

Thence North 18 degrees 25 minutes 25 seconds East a distance of 66.82 feet to a 1" iron pin found;

Thence North 83 degrees 52 minutes 01 seconds East a distance of 140.24 feet to a 1" iron pin found;

Thence North 83 degrees 48 minutes 18 seconds East a distance of 309.33 feet to a 5/8" iron pin found;

Thence North 83 degrees 55 minutes 28 seconds East a distance of 352.45 feet to a Point in the centerline of County Road 44 (Walnut-Dowler Road), passing a 5/8" iron pin found at a distance of 333.27 feet;

Thence with the centerline of County Road 44 (Walnut-Dowler Road), South 18 degrees 45 minutes 40 seconds East a distance of 193.35 feet to a Point on the south line of Section 26:

Thence leaving the centerline of County Road 44 (Walnut-Dowler Road) and with the south line of Section 26, South 89 degrees 43 minutes 58 seconds West a distance of 849.88 feet, passing a 5/8" iron pin set at a distance of 19.68 feet to the point of beginning and containing 2.760 acres, more or less, subject to any public or private easements of record. The above 2.760 acre survey was based upon information obtained from tax maps, deed descriptions, previous surveys, existing monumentation, and an existing public road. The reference bearing for this survey is the south line of Section 26 as South 89 degrees 43 minutes 58 seconds West. Bearings are based upon an assumed meridian and are to denote angles only.

All iron pins set by this survey are 5/8" by 30" and are capped by a 1-1/4" plastic identification cap stamped "SVE-8127".

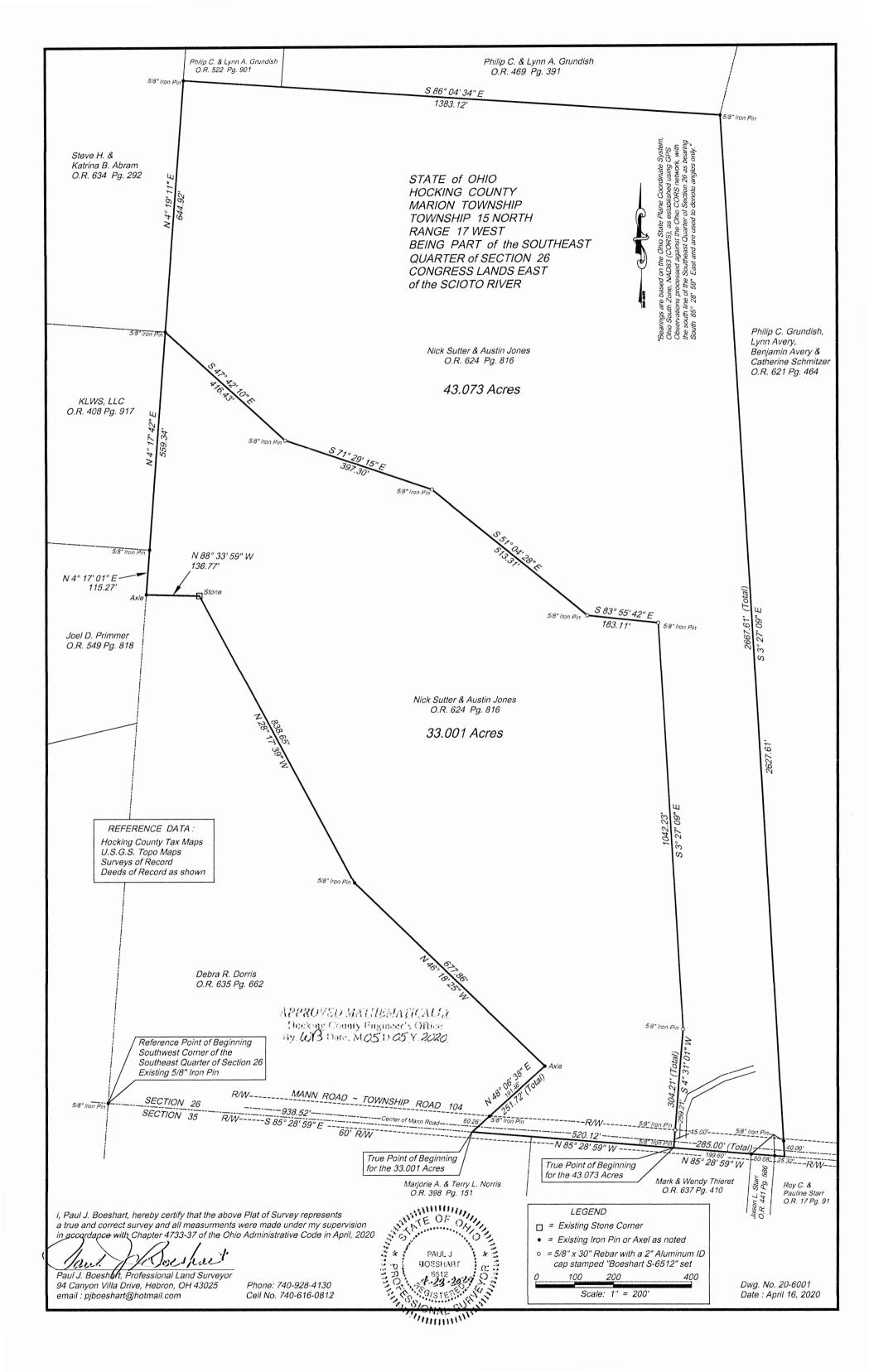
The above described property was surveyed by S. Vince Evans, Ohio Registered Surveyor No. 8127, on August 20, 2018.

S. Vince Evans, P. S. 8127

Survey by: S. Vince Evans Surveying S. Vince Evans, P. S. 8127 64103 Woodgeard Road Creola, Ohio 45622 Phone (740) 380-3884 FAX (740) 596-5831

Hocking County Engineer's Office
By: 64 by Date: M. (D. 17.7.)

S.
VINCE
EVANS
PS-8127
SSONAL SWA



PAUL J. BOESHART, PLS Email: pjboeshart@hotmail.com

94 CANYON VILLA DRIVE HEBRON, OH 43025

Ph: 740-928-4130

April 16, 2020 Job No. 20-6001

Surveyor's Description ~ 43.073 Acres

The parcel herein described is known as being the same lands conveyed to **Nick Sutter and Austin Jones** as described in Official Record 624 Pg. 816 and is situated in and part of the Southeast Quarter of Section 26 in Marion Township, Township 15 North in Range 17 West in the Congress Lands East of the Scioto River of Hocking County, Ohio and is better described as follows:

Beginning for a reference at the Southwest Corner of the Southeast Quarter of Section 26 at an existing 5/8" iron pin;

Thence, with the south line of Section 26 in the Right of Way of Mann Road (Township Road 104 – with a Right of Way width of 60 feet), South 85 degrees 28 minutes 59 seconds East, 1458.64 feet to the **true point of beginning** of the herein described parcel;

Thence, through the said Sutter and Jones parcel, the following six (6) courses:

- 1.) North 4 degrees 31 minutes 01 seconds East, passing a set 5/8" iron pin at 45.00 feet, a total distance of 304.21 feet to a set 5/8" iron pin;
- 2.) **Thence**, North 3 degrees 27 minutes 09 seconds West, 1042.23 feet to a set 5/8" iron pin;
- 3.) **Thence,** North 83 degrees 55 minutes 42 seconds West, 183.11 feet to a set 5/8" iron pin;
- 4.) **Thence**, North 51 degrees 04 minutes 28 seconds West, 513.31 feet to a set 5/8" iron pin;
- 5.) **Thence**, North 71 degrees 29 minutes 15 seconds West, 397.30 feet to a set 5/8" iron pin;
- 6.) **Thence**, North 47 degrees 42 minutes 10 seconds West, 416.43 feet to an existing 5/8" iron pin;

Thence, with the east line of Steve H, & Katrina B. Abram (O.R. 634 Pg. 292), North 4 degrees 19 minutes 11 seconds East, 644.92 feet to an existing 5/8" iron pin;

Thence, with the south line of Philip C. & Lynn A. Grundish (O.R. 522 Pg. 901) and (O.R. 469 Pg. 391), South 86 degrees 04 minutes 34 seconds East, 1383.12 feet to an existing 5/8" iron pin;

Thence, with the west line of Phillip Grundish, Lynn Avery, Benjamin Avery & Catherine Schmitzer (O.R. 621 Pg. 464), South 3 degrees 27 minutes 09 seconds East, passing an existing 5/8" iron pin at 2627.61 feet, a total distance of 2667.61 feet to a point on the

south line of Section 26, also in the Right of Way of said Mann Road;

Thence, with the south line of Section 26, North 85 degrees 28 minutes 59 seconds West, passing an existing 5/8" iron pin at 25.32 feet and 85.40 feet, a total distance of 285.00 feet to the **true point of beginning**.

Containing 43.073 Acres and being subject to all legal roads, easements and restrictions of record.

"Bearings are based on the Ohio State Plane Coordinate System, Ohio South Zone, NAD83 (CORS), as established using GPS Observations processed against the Ohio CORS network, with the south line of the Southeast Quarter of Section 26 as bearing South 85 degrees 28 minutes 59 seconds East, and are used to denote angles only." All iron pins set are 5/8" x 30" Rebar with a 2" Aluminum ID Cap stamped "Boeshart S-6512".

I, Paul J. Boeshart, hereby certify that the above description represents a true and correct survey and all measurements were made under my direct supervision in accordance with Chapter 4733-37 of the Ohio Administration Code in April, 2020.

BOESHART

Paul J. Boeshart, Professional Land Surveyor

Registration No. S-6512

APPROVED MATHEMATICALLY
Hocking County Engineer's Office
By: WIS Bute: MOS DOS Y, 2020

PAUL J. BOESHART, PLS Email: pjboeshart@hotmail.com

94 CANYON VILLA DRIVE HEBRON, OH 43025

Ph: 740-928-4130

April 16, 2020 Job No. 20-6001

Surveyor's Description ~ 33.001 Acres

The parcel herein described is known as being the same lands conveyed to **Nick Sutter and Austin Jones** as described in Official Record 624 Pg. 816 and is situated in and part of the Southeast Quarter of Section 26 in Marion Township, Township 15 North in Range 17 West in the Congress Lands East of the Scioto River of Hocking County, Ohio and is better described as follows:

Beginning for a reference at the Southwest Corner of the Southeast Quarter of Section 26 at an existing 5/8" iron pin;

Thence, with the south line of Section 26 in the Right of Way of Mann Road (Township Road 104 – with a Right of Way width of 60 feet), South 85 degrees 28 minutes 59 seconds East, 938.52 feet to the **true point of beginning** of the herein described parcel;

Thence, leaving the said road and with the easterly lines of Debra R. Dorris. (O.R. 635 Pg. 662), the following four (4) courses:

- 1.) North 48 degrees 06 minutes 38 seconds East, passing an existing 5/8" iron pin at 60.26 feet, a total distance of 251.72 feet to an existing axle;
- 2.) **Thence**, North 46 degrees 18 minutes 25 seconds West, 677.86 feet to an existing 5/8" iron pin;
- 3.) **Thence**, North 28 degrees 17 minutes 39 seconds West, 838.65 feet to an existing stone corner;
- 4.) **Thence,** North 88 degrees 33 minutes 59 seconds West, 136.77 feet to an existing axle;

Thence, with the east line of Joel D. Primmer (O.R. 549 Pg. 818), North 4 degrees 17 minutes 01 seconds East, 115.27 feet to an existing 5/8" iron pin;

Thence, with the east line of KLWS, LLC (O.R. 408 Pg. 917), North 4 degrees 17 minutes 42 seconds East, 559.34 feet to an existing 5/8" iron pin;

Thence, through the said Sutter and Jones parcel, the following six (6) courses:

- 1.) South 47 degrees 42 minutes 10 seconds East, 416.43 feet to a set 5/8" iron pin;
- 2.) **Thence**, South 71 degrees 29 minutes 15 seconds East, 397.30 feet to a set 5/8" iron pin:
- 3.) **Thence**, South 51 degrees 04 minutes 28 seconds East, 513.31 feet to a set 5/8" iron pin;

- 4.) **Thence**, South 83 degrees 55 minutes 42 seconds East, 183.11 feet to a set 5/8" iron pin;
- 5.) **Thence**, South 3 degrees 27 minutes 09 seconds East, 1042.23 feet to a set 5/8" iron pin;
- 6.) **Thence,** South 4 degrees 31 minutes 01 seconds West, passing a set 5/8" iron pin at 259.21 feet, a total distance of 304.21 feet to a point on the south line of Section 26, also in said Mann Road Right of Way;

Thence, with the south line of Section 26, North 85 degrees 28 minutes 59 seconds West, 520.12 feet to the **true point of beginning**.

Containing 33.001 Acres and being subject to all legal roads, easements and restrictions of record.

"Bearings are based on the Ohio State Plane Coordinate System, Ohio South Zone, NAD83 (CORS), as established using GPS Observations processed against the Ohio CORS network, with the south line of the Southeast Quarter of Section 26 as bearing South 85 degrees 28 minutes 59 seconds East, and are used to denote angles only." All iron pins set are 5/8" x 30" Rebar with a 2" Aluminum ID Cap stamped "Boeshart S-6512".

I, Paul J. Boeshart, hereby certify that the above description represents a true and correct survey and all measurements were made under my direct supervision in accordance with Chapter 4733-37 of the Ohio Administration Code in April, 2020.

BOESHART

Paul J. Boeshart, Professional Land Surveyor

Registration No. S-6512

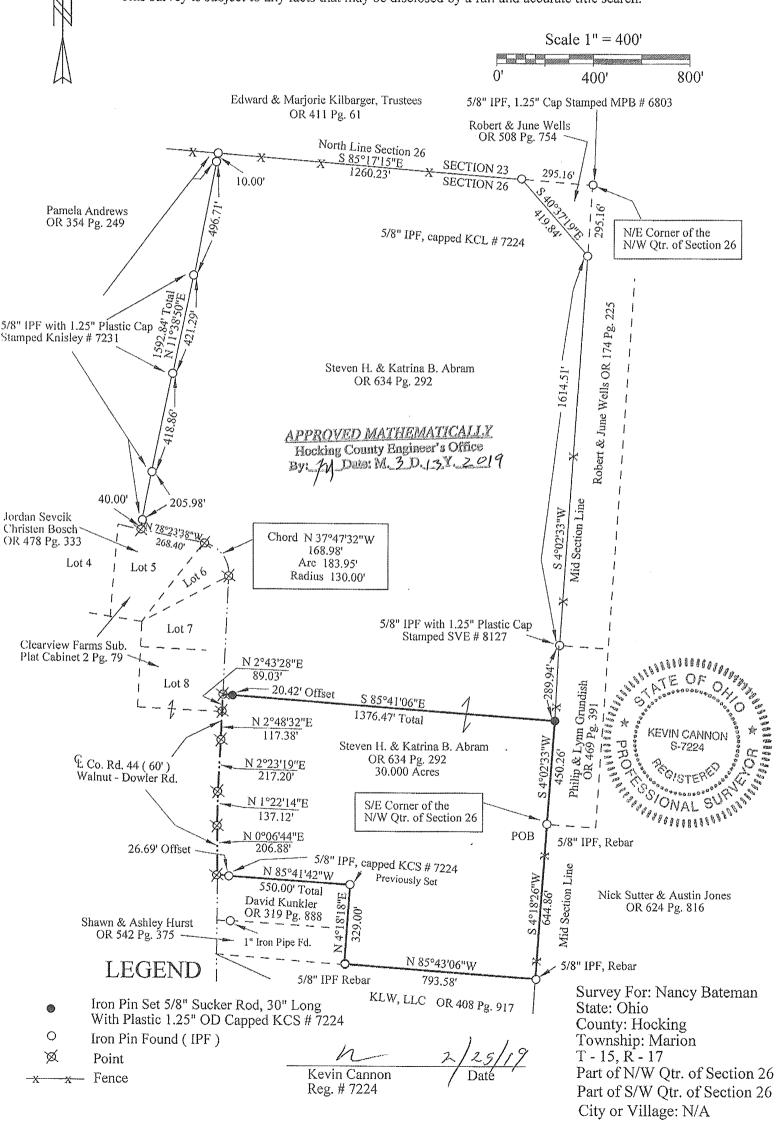
APPROVED MATHEMATICALLY
Mocking County Engineer's Office
By: WB Date: M 050 05 Y 2020

KEVIN CANNON SURVEYING

7945 TWP. RD. 114 NE New Lexington, Ohio 43764 (740) 342 - 2835



Bearings shown herein are based on the Ohio State Plane Coordinate System (South Zone Nad 1983). Data References: USGS maps, tax maps, deed descriptions and existing monumentation. This survey is subject to any facts that may be disclosed by a full and accurate title search.



KEVIN CANNON SURVEYING 7945 TWP. RD. 114 NE **NEW LEXINGTON, OHIO 43764**

Situated in the State of Ohio, County of Hocking, Township of Marion, T-15, R-17, being a part of Steven H. & Katrina B. Abram OR 634 Pg. 292, being a part of the Northwest Quarter and the Southwest Quarter of Section 26, and more particularly described as follows:

Beginning at a 5/8" IPF (rebar) at Southeast Corner of the Northwest Quarter of Section 26; thence along the Mid Section Line South 04 Degrees 18 Minutes 26 Seconds West 644.86 feet to a 5/8" IPF rebar;

Thence North 85 Degrees 43 Minutes 06 Seconds West 793.58 feet to a 5/8" IPF rebar;

Thence North 04 Degrees 18 Minutes 18 Seconds East 329.00 feet to a 5/8" IPF, capped KCS # 7224 (set previously):

Thence North 85 Degrees 41 Minutes 42 Seconds West 550.00 feet to a point in the centerline of Co. Rd. 44 (60') Walnut - Dowler Rd., passing a 5/8" IPF, capped KCS # 7224 (set previously) at 523.31 feet;

Thence along said centerline the next 5 courses to points: North 00 Degrees 06 Minutes 44 Seconds East 206.88 feet;

Thence North 01 Degrees 22 Minutes 14 Seconds East 137.12 feet;

Thence North 02 Degrees 23 Minutes 19 Seconds East 217.20 feet;

Thence North 02 Degrees 48 Minutes 32 Seconds East 117.38 feet;

Thence North 02 Degrees 43 Minutes 28 Seconds East 89.03 feet;

Thence leaving said centerline South 85 Degrees 41 Minutes 06 Seconds East 1376.47 feet to an IPS, passing an IPS at 20.42 feet

Thence along the Mid Section Line South 04 Degrees 02 Minutes 33 Seconds West 450.26 feet to the place of beginning, containing 30.000 acres, more or less, surveyed February 25, 2019 by Kevin Cannon # 7224, subject to all legal highways and easements.

See plat attached.

Subject to Co. Rd. 44 (Walnut - Dowler Rd.) 60' R/W.

Iron pins set are 5/8" sucker rod 30 inches long, with 1.25 " plastic cap, stamped KCS # 7224.

Bearings are based on the Ohio State Plane Coordinate System (South Zone Nad 1983)

KEVIN CANNON

Kevin Cannon


Reg. # 7224

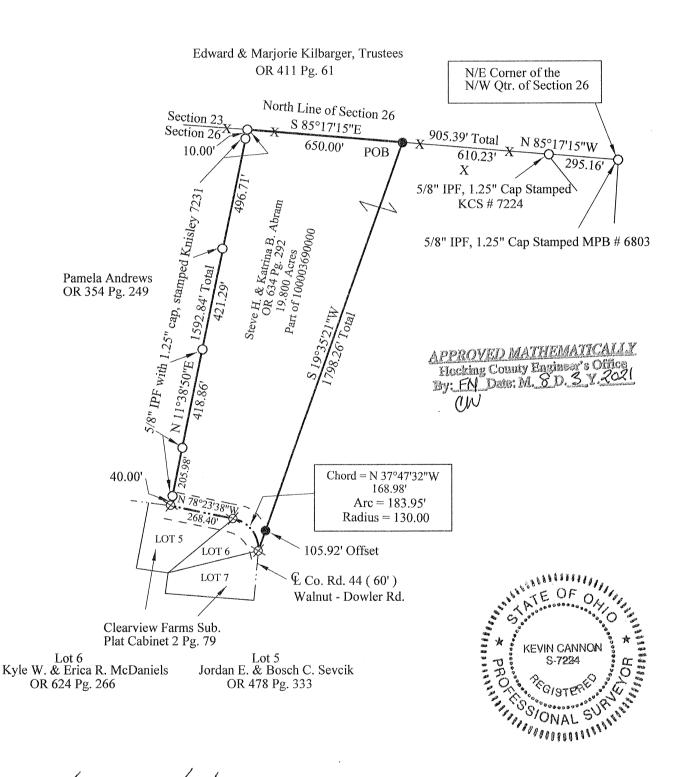
APPROVED MATHEMATICALLY Hocking County Engineer's Office
By: 4 Date: M. 2D.124,2021

CANNON LAND SURVEYING

7945 TWP. RD. 114 NE New Lexington, Ohio 43764 (740) 342 - 2835

Bearings shown herein are based on the Ohio State Plane Coordinate System (South Zone NAD 1983) Data References: USGS maps, tax maps, deed descriptions and existing monumentation. This survey is subject to any facts that may be disclosed by a full and accurate title search.





Survey For: Steve Abram State: Ohio County: Hocking Township: Marion T - 15, R - 17

Section: 26 City or Village: N/A

LEGEND

Iron Pin Set 5/8" Rebar 30" Long With 1.25" OD Capped KCS, # 7224

O Iron Pin Found

 \boxtimes Point \overline{x} Fence

KEVIN CANNON SURVEYING 7945 TWP. RD. 114 NE NEW LEXINGTON, OHIO 43764

Situated in the State of Ohio, County of Hocking, Township of Marion, T-15, R-17, being a part of Steve H. & Katrina B. Abram OR 634 Pg. 292, being a part of the Northwest Quarter of Section 26, and more particularly described as follows:

Beginning at a 5/8" IPF (rebar) capped 1.25" stamped cap (MPB # 6803) Northeast Corner of the Northwest Quarter of Section 26;

Thence along the North Line of Section 26 North 85 Degrees 17 Minutes 15 Seconds West 905.39 feet to an IPS and the place of beginning, passing a 5/8" IPF, capped 1.25" stamped KCS # 7224 at 295.16 feet;

Thence South 19 Degrees 35 Minutes 21 Seconds West 1798.26 feet to a point in the centerline of Co. Rd. 44 (Walnut - Dowler Rd. 60'), passing an IPS on the North R/W of Co. Rd. 44 (Walnut - Dowler Rd. 60') at 1692.34 feet;

Thence along said centerline 183.95' on a curve to the left, having a 130.00 foot radius, the chord bears North 37 Degrees 47 Minutes 32 Seconds West 168.98 feet to a point;

Thence continuing along said centerline North 78 Degrees 23 Minutes 38 Seconds West 268.40 feet to a point;

Thence leaving said centerline North 11 Degrees 38 Minutes 50 Seconds East 1592.84 feet to a 5/8" IPF, 1.25" capped Knisley # 7231 on the North Line of Section 26, passing 5/8" IPF, 1.25" capped Knisley # 7224 at 40.00 feet, 245.98 feet, 664.84 feet, 1086.13 feet & 1582.84 feet;

Thence along the North Line of Section 26 South 85 Degrees 17 Minutes 15 Seconds East 650.00 feet to the place of beginning, containing 19.800 acres, more or less, surveyed July 22, 2021 by Kevin Cannon # 7224, subject to all legal highways and easements.

See plat attached.

Subject to Co. Rd. 44 (Walnut - Dowler Rd.) 60' R/W.

Iron pins set are 5/8" sucker rod 30 inches long, with 1.25 " plastic cap, stamped KCS # 7224.

Bearings are based on the Ohio State Plane Coordinate System (South Zone Nad 1983)

KEVIN CANNON

Kevin Cannon Reg. # 7224

n Date

APPROVED MATHEMATICALLY
Hocking County Engineer's Office
By: EN Date: M. & D. 3 y 2021

EXHIBIT OF A 3.5462 ACRE TRACT

SITUATE IN THE STATE OF OHIO, COUNTY OF HOCKING, TOWNSHIP OF MARION, ALSO BEING PART OF THE WEST HALF OF SECTION 26, TOWNSHIP 15 NORTH, RANGE 17 WEST OF THE CONGRESS LANDS EAST OF THE SCIOTO RIVER, ALSO BEING PART OF THE WEST HALF OF THE 1870 LEVI DAVIS PLAT OF FRACTIONAL LOTS OF SECTION 26, RECORDED IN PLAT BOOK A, PAGE 326, RECORDER'S OFFICE, HOCKING COUNTY, OHIO

SHIREY 30.1065 ACRE PROPERTY RECORDED IN OFFICIAL RECORD BOOK 735, PAGE 66, RECORDER'S OFFICE, HOCKING COUNTY, OHIO

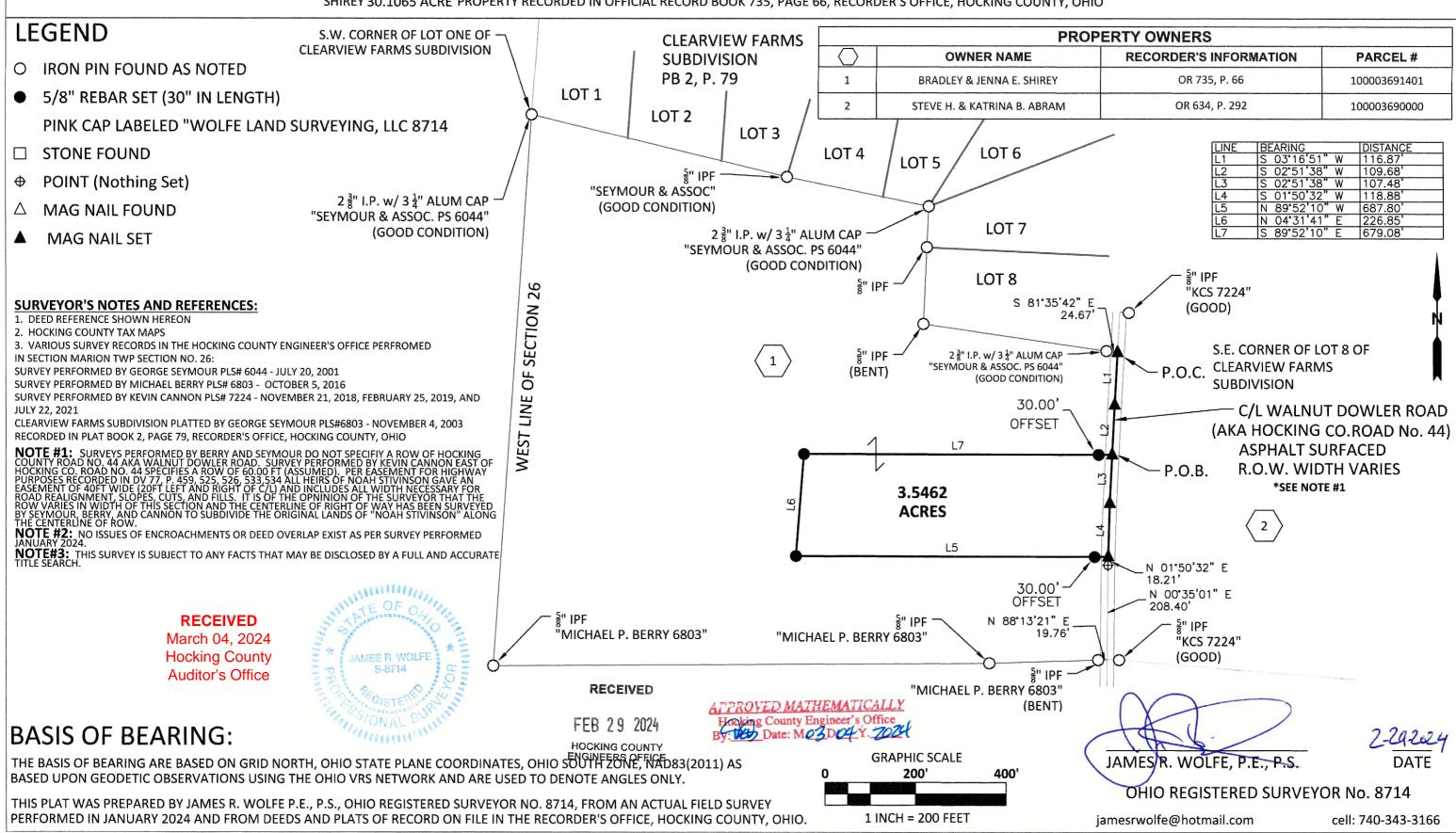
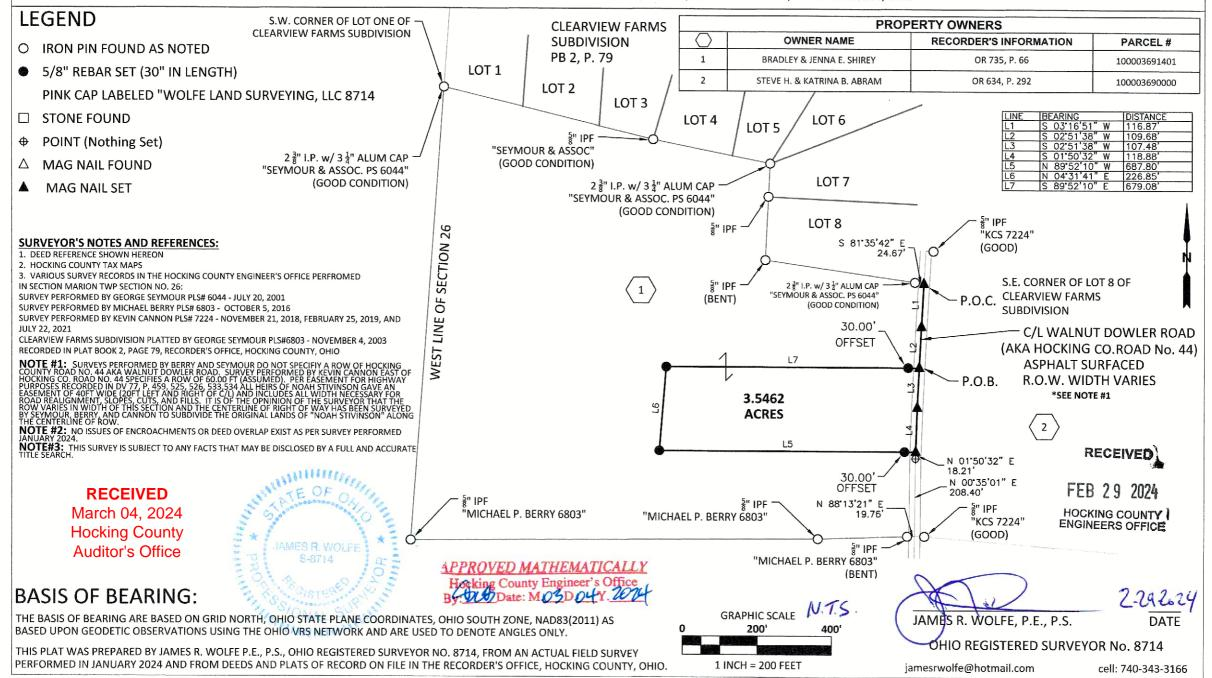


EXHIBIT OF A 3.5462 ACRE TRACT

SITUATE IN THE STATE OF OHIO, COUNTY OF HOCKING, TOWNSHIP OF MARION, ALSO BEING PART OF THE WEST HALF OF SECTION 26, TOWNSHIP 15 NORTH, RANGE 17 WEST OF THE CONGRESS LANDS EAST OF THE SCIOTO RIVER, ALSO BEING PART OF THE WEST HALF OF THE 1870 LEVI DAVIS PLAT OF FRACTIONAL LOTS OF SECTION 26, RECORDED IN PLAT BOOK A, PAGE 326, RECORDER'S OFFICE, HOCKING COUNTY, OHIO AND FURTHER BEING PART (SPLIT) OF THE BRADLEY AND JENNA E.

SHIREY 30.1065 ACRE PROPERTY RECORDED IN OFFICIAL RECORD BOOK 735, PAGE 66, RECORDER'S OFFICE, HOCKING COUNTY, OHIO



DESCRIPTION OF A 3.5462 ACRE TRACT MARION TOWNSHIP HOCKING COUNTY, OHIO

Situate in the State of Ohio, County of Hocking, Township of Marion, also being part of the West Half of Section 26, Township 15 North, Range 17 West of the Congress Lands East of the Scioto River, also being part of the West Half of the 1870 Levi Davis Plat of Fractional Lots of Section 26, Recorded in Plat Book A, Page 326, Recorder's Office, Hocking County, Ohio and further being PART {SPLIT} of the Bradley and Jenna E. Shirey 30.1065 Acre property Recorded in Official Record Book 735, Page 66, Recorder's Office, Hocking County, Ohio and being more particularly Bounded and Described as follows:

Commencing for Reference at a Mag Nail (Set) at the Southeast Corner of Lot 8 of the Clearview Farms Subdivision Recorded in Plat Book 2, Page 79, Recorder's Office, Hocking County, Ohio, said Mag Nail (Set) also being on the Centerline of Right of Way of Walnut Dowler Road (AKA Hocking County Road No. 44, Asphalt Surfaced, Right of Way Width Varies in this Section), said Mag Nail (Set) also being the Northeasterly Corner of the Bradley and Jenna E. Shirey 30.1065 Acre property Recorded in Official Record Book 735, Page 66, Recorder's Office, Hocking County, Ohio, said Mag Nail (Set) also being on the Westerly Line of the Steve H. & Katrina Abram property Recorded in Official Record Book 634, Page 292, Recorder's Office, Hocking County, Ohio;

Thence **SOUTH 03°16'51" WEST** a distance of **116.87 FT** along the Centerline of Right of Way of Walnut Dowler Road, along the Easterly Line of the Bradley and Jenna E. Shirey property, along the Westerly Line of the Steve H. & Katrina Abram property to a Mag Nail (Set);

Thence SOUTH 02°51'38" WEST a distance of 109.68 FT along the Centerline of Right of Way of Walnut Dowler Road, along the Easterly Line of the Bradley and Jenna E. Shirey property, along the Westerly Line of the Steve H. & Katrina Abram property to a Mag Nail (Set), said Mag Nail (Set) also being the TRUE PLACE OF BEGINNING of the herein described tract of land;

Thence **SOUTH 02°51'38" WEST** a distance of **107.48 FT** along the Centerline of Right of Way of Walnut Dowler Road, along the Easterly Line of the Bradley and Jenna E. Shirey property, along the Westerly Line of the Steve H. & Katrina Abram property to a Mag Nail (Set);

Thence **SOUTH 01°50'32" WEST** a distance of **118.88 FT** along the Centerline of Right of Way of Walnut Dowler Road, along the Easterly Line of the Bradley and Jenna E. Shirey property, along the Westerly Line of the Steve H. & Katrina Abram property to a Mag Nail (Set);

Thence **NORTH 89°52'10" WEST** a distance of **687.80 FT** across the Bradley and Jenna E. Shirey property, passing a Iron Pin (Set) at 30.00 FT to a Iron Pin (Set);

Thence **NORTH 04°31'41" EAST** a distance of **226.85 FT** across the Bradley and Jenna E. Shirey property to a Iron Pin (Set);

Thence **SOUTH 89°52'10" EAST** a distance of **679.08 FT** across the Bradley and Jenna E. Shirey property, passing a Iron Pin (Set) at 649.08 FT to the **TRUE PLACE OF BEGINNING** containing **3.5462 ACRES** more or less, subject to all easements, restrictions, and rights-of-way or record.

The bearings described herein are based on Grid North, Ohio State Plane Coordinates, Ohio South Zone, NAD83(2011) as based upon geodetic observations using the Ohio VRS network and are used to denote angles only. All Iron Pins set are 5/8" O.D. Rebar, 30 inches in length with pink plastic identification caps labeled "WOLFE LAND SURVEYING, LLC 8714".

This description was prepared by James R. Wolfe, P.E., P.S., Ohio Registered Surveyor No. 8714, from an actual field survey of the premises made in January 2024 and also from deeds and plats of record, Recorder's Office, Hocking County, Ohio.

James R. Wolfe

FEBRUSET 29, 2024

Date

Ohio Registered Surveyor No. 8714

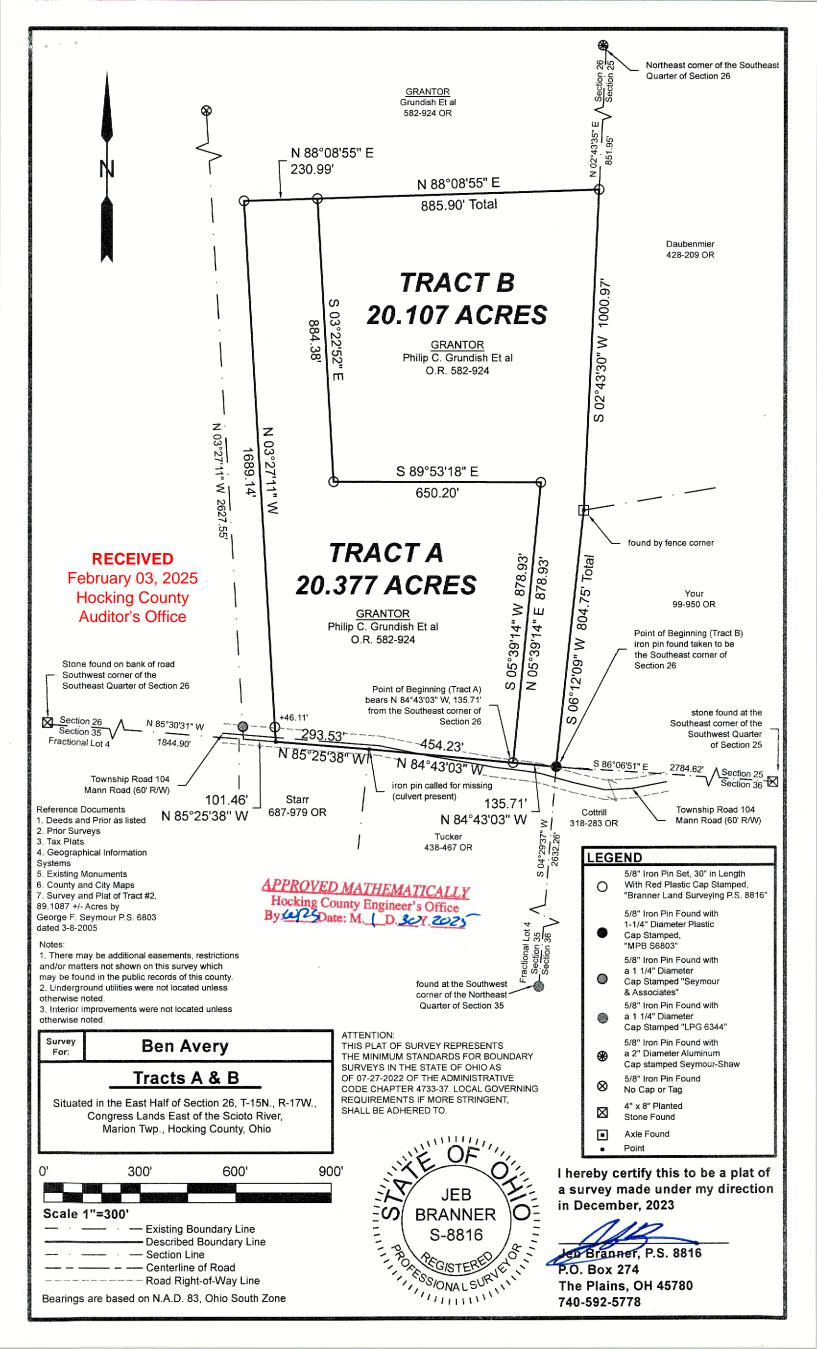
APPROVED MATHEMATICALLY
Hecking County Engineer's Office
By: Date: MO3D O4Y 34



RECEIVED

FEB 29 2024 HOCKING COUNTY ENGINEERS OFFICE

RECEIVED
March 04, 2024
Hocking County
Auditor's Office



DESCRIPTION OF A 20.377 ACRE TRACT TRACT A

Situated in the State of Ohio, County of Hocking, Township of Marion, being in the East half of Section 26, Township 15N., Range 17W., Congress Lands East of the Scioto River, and being a part of the original tract as transferred to Philip C. Grundish et al and recorded in Official Record Book 582, Page 924 and being bounded and described as follows:

Beginning at an iron pin set in the Right of Way of Township Road 104 (Mann Road), on the North line of Tucker (438-467 O.R.) and bearing N 84°43'03" W, 135.71 feet from an iron pin found with a 1-1/4" diameter plastic cap stamped "MPB S6803" and taken to be the Southeast corner of Section 26:

Thence continuing along the North line of Tucker,

N 84° 43' 03" W, 454.23 feet to a point in the Right of Way of Township Road 104 (Mann Road);

Thence along the North line of Starr (687-979 O.R.),

N 85° 25' 38" W, 293.53 feet to a point in the Right of Way of Township Road 104 (Mann Road);

Thence leaving said Right of Way and along new lines created by this survey the following five courses:

- (1) N 03° 27' 11" W, 1689.14 feet to an iron pin set, passing an iron pin set at 46.11 feet;
- (2) N 88° 08' 55" E, 230.99 feet to an iron pin set;
- (3) S 03° 22' 52" E, 884.38 feet to an iron pin set;
- (4) S 89° 53' 18" E, 650.20 feet to an iron pin set;
- (5) S 05° 39' 14" W, 878.93 feet to the Point of Beginning and containing 20.377 acres.

Subject to all easements and rights of way of record.

Iron pins set are 5/8" x 30" rebar with Cap stamped "Branner Land Surveying P.S. 8816" All Deed Volumes and Official Record Books are referenced to the Hocking County Recorder's Office.

Bearing: Grid North - N.A.D. 83 - Ohio South Zone

The attached map is considered to be an integral part of this description and to be included in any future transfers.

The above description is based on a field survey completed December, 2023 by

leb Branner, P.S. 8816

P.O. Box 274

The Plains, Ohio 45780 740-592-5778

JEB
BRANNER
S-8816
S-8816
S-8816
S-8816
S-8816
S-8816

APPROVED MATHEMATICALLY
Hocking County Engineer's Office
By 465 Date: M. L. D.30 Y 2025

RECEIVED

February 03, 2025 Hocking County Auditor's Office

DESCRIPTION OF A 20.107 ACRE TRACT TRACT B

Situated in the State of Ohio, County of Hocking, Township of Marion, being in the East half of Section 26, Township 15N., Range 17W., Congress Lands East of the Scioto River, and being a part of the original tract as transferred to Philip C. Grundish Et. Al. and recorded in Official Record Book 582, Page 924 and being bounded and described as follows:

Beginning at an iron pin found with a 1-1/4" diameter plastic cap stamped "MPB S6803" and taken to be the Southeast corner of Section 26:

Thence along the North line of Tucker (438-467 O.R.),

N 84° 43' 03" W, 135.71 feet to an iron pin set in the Right of Way of Township Road 104 (Mann Road);

Thence leaving said Right of Way and along new lines created by this survey the following four courses:

- (1) N 05° 39' 14" E, 878.93 feet to an iron pin set;
- (2) N 89° 53' 18" W, 650.20 feet to an iron pin set;
- (3) N 03° 22' 52" W, 884.38 feet to an iron pin set;
- (4) N 88° 08' 55" E, 885.90 feet to an iron pin set on the West line of Daubenmier (428-209 O.R.);

Thence continuing along the West line of Daubenmier,

S 02° 43' 30" W, 1000.97 feet to an axle found by a fence post at the Northwest corner of Your (99-950 O.R.);

Thence along the West line of Your,

S 06° 12' 09" W, 804.75 feet to the Point of Beginning and containing 20.107 acres.

Subject to all easements and rights of way of record.

Iron pins set are 5/8" x 30" rebar with Cap stamped "Branner Land Surveying P.S. 8816" All Deed Volumes and Official Record Books are referenced to the Hocking County Recorder's Office.

Bearing: Grid North – N.A.D. 83 – Ohio South Zone

The attached map is considered to be an integral part of this description and to be included in any future transfers.

The above description is based on a field survey completed December, 2023 by

deb Branner, P.S. 8816

P.O. Box 274

The Plains, Ohio 45780 740-592-5778

JEB
BRANNER
S-8816

PROJETERED

PROJETERED

JEB
BRANNER
S-8816

PROJETERED

JESSIONAL SUR

Hocking County Engineer's Office
By: Date: M. L. D. 304 2025

RECEIVED

February 03, 2025 Hocking County Auditor's Office